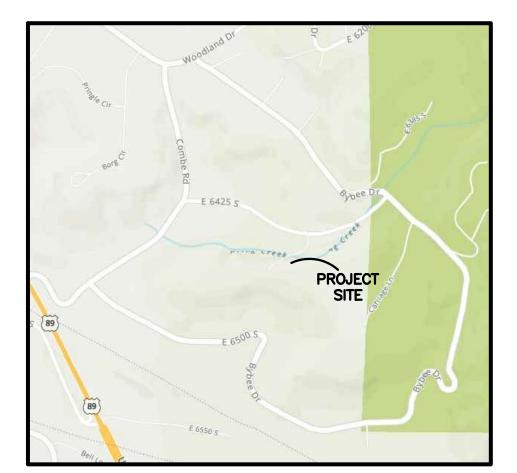
SHADOW OAKS SUBDIVISION NO. 3, 1ST AMENDMENT

PART OF THE NORTHEAST QUARTER OF SECTION 26, TOWNSHIP 5 NORTH, RANGE 1 WEST, SALT LAKE BASE AND MERIDIAN, U.S. SURVEY WEBER COUNTY, UTAH OCTOBER, 2021



VICINITY MAP (NOT TO SCALE)

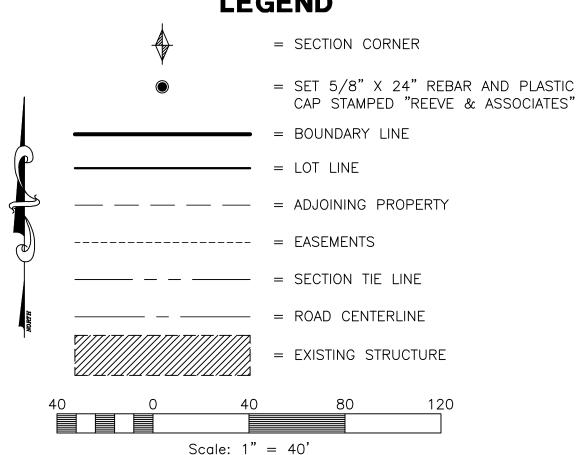
BOUNDARY DESCRIPTION

ALL OF LOTS 18 AND 19 OF SHADOW OAKS SUBDIVISION NO. 3 ACCORDING TO THE OFFICIAL PLAT THEREOF ON RECORD IN THE OFFICE OF THE WEBER COUNTY RECORDER BEING LOCATED IN THE PART OF THE NORTHEAST QUARTER OF SECTION 26, TOWNSHIP 5 NORTH, RANGE 1 WEST, SALT LAKE BASE AND MERIDIAN, U.S. SURVEY. MORE PARTICULARLY DESCRIBED AS FOLLOWS:

BEGINNING AT A POINT, SAID POINT BEING SO0°29'50"E 350.74 FEET FROM THE NORTHEAST CORNER OF SAID SECTION 26; THENCE S00°29'53"E 452.17 FEET; THENCE N89°38'37"W 433.85 FEET TO THE EAST LINE OF LOT 17 OF SHADOW OAKS SUBDIVISION NO. 3; THENCE N13°37'53"E ALONG SAID EAST LINE, 176.17 FEET; THENCE ALONG A NON-TANGENT CURVE TURNING TO THE LEFT WITH A RADIUS OF 45.00 FEET, AN ARC LENGTH OF 93.37 FEET, A DELTA ANGLE OF 118°52'38", A CHORD BEARING OF N54°18'48"E, AND A CHORD LENGTH OF 77.50 FEET; THENCE ALONG A REVERSE CURVE TURNING TO THE RIGHT WITH A RADIUS OF 29.36 FEET, AN ARC LENGTH OF 28.18 FEET, A DELTA ANGLE OF 54°59'52", A CHORD BEARING OF N21°44'07"E, AND A CHORD LENGTH OF 27.11 FEET; THENCE ALONG A COMPOUND CURVE TURNING TO THE RIGHT WITH A RADIUS OF 307.96 FEET, AN ARC LENGTH OF 192.27 FEET, A DELTA ANGLE OF 35°46'19", A CHORD BEARING OF N66°28'55"E, AND A CHORD LENGTH OF 189.17 FEET; THENCE N84°22'04"E 25.39 FEET; THENCE ALONG A TANGENT CURVE TURNING TO THE LEFT WITH A RADIUS OF 129.39 FEET, AN ARC LENGTH OF 191.64 FEET, A DELTA ANGLE OF 84°51'44", A CHORD BEARING OF N41°56'13"E. AND A CHORD LENGTH OF 174.60 FEET TO THE POINT OF BEGINNING

CONTAINING 117552 SQUARE FEET OR 2.698 ACRES MORE OR LESS.

LEGEND



				<u> </u>			
I	#	RADIUS	ARC LENGTH	CHORD LENGTH		CHORD BEARING	
I	C1	45.00'	93.37'	77.50'	76.21'	N54°18'48"E	118°52'38"
I	C2	29.36'	28.18'	27.11	15.28'	N21°44'07"E	54°59'52"
I	C3	307.96	192.27	189.17	99.39'	N66°28'55"E	35°46'19"
I	C4	129.39'	191.64	174.60'	118.28'	N41°56'13"E	84°51'44"
I	C5	45.00'	65.54	59.90'	40.13	N72°01'32"E	83°27'10"
I	C6	45 00'	27.82'	27 38'	14 37'	N12°35'13"F	35°25'28"

COMMISSION APPROVAL

THIS IS TO CERTIFY THAT THIS SUBDIVISION PLAT WAS DULY

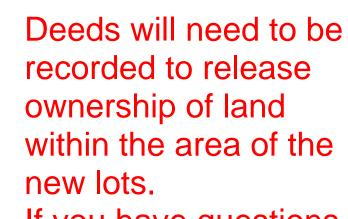
CHAIRMAN, WEBER COUNTY PLANNING COMMISSION

APPROVED BY THE WEBER COUNTY PLANNING COMMISSION. SIGNED THIS _____ DAY OF _____, 20__.

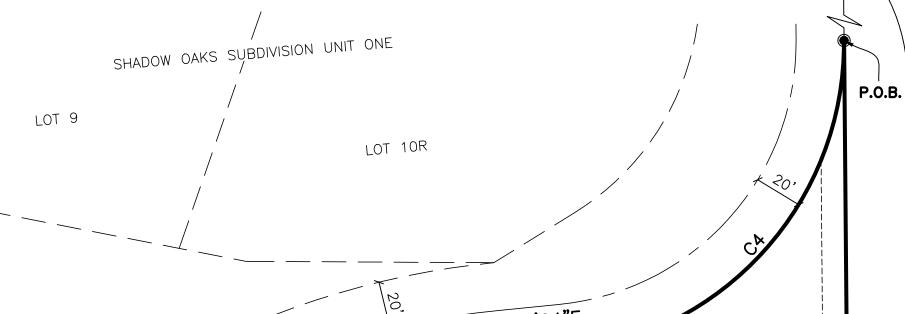
T6N R2E **MONUMENT DETAIL 1**

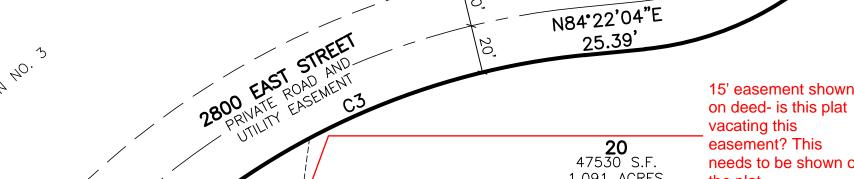
(NOT TO SCALE)

MONUMENT DETAIL 2









1.091 ACRES SECONDARY VREVISED 6480 STATES EASEMENT

needs to be shown on REVISED (GRAPHICALLY DRAWN PER SHADOW OAKS SUBDIVISION NO. 3,

REVISED

6508 S

21 70022 S.F.

1.607 ACRES

N89°38'37"W 433.85'

RECORDED AS ENTRY #907110 BOOK 26 PAGE 4)

REVISED

20' WIDE UTILITY EASEMENT Is this portion of the

secondary water easement intended to be vacated? Is that approved by the easement holder?

CURVE TABLE

| 45.00 | 27.82 | 27.38 | 14.37 | N12.35.13 E | 35.25.28 WEBER COUNTY PLANNING

WEBER COUNTY ENGINEER I HEREBY CERTIFY THAT THE REQUIRED PUBLIC IMPROVEMENT STANDARDS AND DRAWINGS FOR THIS SUBDIVISION CONFORM WITH THE COUNTY STANDARDS AND THE AMOUNT OF THE FINANCIAL GUARANTEE IS SUFFICIENT FOR THE INSTALLATION OF THESE IMPROVEMENTS.

WEBER COUNTY ENGINEER

WEBER COUNTY COMMISSION ACCEPTANCE THIS IS TO CERTIFY THAT THIS SUBDIVISION PLAT, THE DEDICATION OF STREETS AND OTHER PUBLIC WAYS AND FINANCIAL GUARANTEE OF PUBLIC IMPROVEMENTS

ASSOCIATED WITH THIS SUBDIVISION, THEREON ARE HEREBY APPROVED AND ACCEPTED BY THE COMMISSIONERS OF WEBER COUNTY, UTAH. SIGNED THIS _____, DAY OF _____,

> CHAIRMAN, WEBER COUNTY COMMISSION TITLE

WEBER COUNTY SURVEYOR

-10' UTILITY EASEMENT -

EAST QUARTER CORNER OF

NORTH, RANGE 1 WEST, SALT

LAKE BASE AND MERIDIAN, U.S.

REVISED Record of Survey #:__

SECTION 26 TOWNSHIP 5 -

SURVEY. CALCULATED

S00°29'50"E ₋ 350.74'

HEREBY CERTIFY THAT THE WEBER COUNTY SURVEYOR'S OFFICE HAS REVIEWED THIS PLAT AND ALL CONDITIONS FOR APPROVAL BY THIS OFFICE HAVE BEEN SATISFIED. THE APPROVAL OF THIS PLAT BY THE WEBER COUNTY SURVEYOR DOES NOT RELIEVE THE LICENSED LAND SURVEYOR WHO EXECUTED THIS PLAT FROM THE RESPONSIBILITIES AND/OR LIABILITIES ASSOCIATED THEREWITH

SIGNED THIS _____, 20____, 20____.

WEBER COUNTY SURVEYOR

EAST QUARTER CORNER OF SECTION 23

TOWNSHIP 5 NORTH, RANGE 1 WEST,

SALT LAKE BASE AND MERIDIAN, U.S. SURVEY. FOUND BRASS CAP MONUMENT

FLUSH WITH GROUND. SEE DETAIL 1

SOUTHEAST CORNER OF SECTION 23

TOWNSHIP 5 NORTH, RANGE 1 WEST, SALT LAKE BASE AND MERIDIAN, U.S. SURVEY. FOUND BRASS CAP MONUMENT

LINE TABLE

NOTE

DUE TO THE TOPOGRAPHY AND THE LOCATION OF THIS

THIS PROPERTY UNTIL CURB AND GUTTER IS INSTALLED

BASIS OF BEARINGS

LINE BETWEEN THE EAST QUARTER CORNER AND THE SOUTHEAST CORNER OF SECTION 23, TOWNSHIP 5 NORTH, RANGE 2 WEST, SALT LAKE BASE AND MERIDIAN, U.S.

SURVEY. SHOWN HEREON AS S01°12'20"W.

CAP STAMPED "REEVE & ASSOCIATES".

Please put record vs

THE BASIS OF BEARINGS FOR THIS PLAT IS THE SECTION

NARRATIVE

BOUNDARY ON THE GROUND AND PREPARE AN AMENDED

ROTATED TO MATCH THE RECORD SECTION LINE BEARING

ALONG THE EAST LINE OF THE SECTION. ALL BOUNDARY

measured distances on those

Show evidence of occupation

that differ from the original

sub. Or a note in narrative

explaining why there is a

difference. REVISED

(fences, rock wall, etc.

REVISED

WAS DETERMINED BY RETRACING THE ORIGINAL SUBDIVISION

THE PURPOSE OF THIS PLAT IS TO ESTABLISH THE PROPERTY

SUBDIVISION PLAT FOR THE SUBJECT PARCELS. THE BOUNDARY

PLAT USING THE MONUMENTS SHOWN HEREON. THE PLAT WAS

CORNERS WERE SET WITH A 5/8" X 24" REBAR AND PLASTIC

SUBDIVISION ALL OWNERS WILL ACCEPT RESPONSIBILITY FOR

ANY STORM WATER RUNOFF FROM THE ROAD ADJACENT TO

4" ABOVE GROUND. SEE DETAIL 2

TREVOR J. HATCH, DO HEREBY CERTIFY THAT I AM A PROFESSIONAL LAND SURVEYOR IN THE STATE OF UTAH IN ACCORDANCE WITH TITLE 58, CHAPTER 22, PROFESSIONAL ENGINEERS AND LAND SURVEYORS ACT; AND THAT I HAVE COMPLETED A SURVEY OF THE PROPERTY DESCRIBED ON THIS PLAT IN ACCORDANCE WITH SECTION 17-23-17 AND HAVE VERIFIED ALL MEASUREMENTS, AND HAVE PLACED MONUMENTS AS REPRESENTED ON THIS PLAT, AND THAT THIS PLAT OF **SHADOW OAKS SUBDIVISION NO. 3, 1ST AMENDMENT** IN WEBER COUNTY, UTAH, HAS BEEN DRAWN CORRECTLY TO THE DESIGNATED SCALE AND IS TRUE AND CORRECT REPRESENTATION OF THE HEREIN DESCRIBED LANDS INCLUDED IN SAID SUBDIVISION, BASED UPON DATA COMPILED FROM RECORDS IN THE WEBER COUNTY RECORDER'S OFFICE AND FROM SAID SURVEY MADE BY ME ON THE GROUND. I FURTHER CERTIFY THAT THE REQUIREMENTS OF ALL APPLICABLE STATUTES AND ORDINANCES OF WEBER COUNTY, CONCERNING ZONING REQUIREMENTS REGARDING LOT MEASUREMENTS HAVE BEEN COMPLIED WITH.

SURVEYOR'S CERTIFICATE

SIGNED THIS _____, DAY OF _____, 20___.

UTAH LICENSE NUMBER



OWNERS DEDICATION AND CERTIFICATION

WE THE UNDERSIGNED OWNERS OF THE HEREIN DESCRIBED TRACT OF LAND, DO HEREB' SET APART AND SUBDIVIDE THE SAME INTO LOTS AS SHOWN ON THE PLAT AND NAME SAID TRACT **Shadow oaks subdivision no. 3. 1st amendment**, and do hereby dedicate to PUBLIC USE ALL THOSE PARTS OR PORTIONS OF SAID TRACT OF LAND DESIGNATED AS STREETS. THE SAME TO BE USED AS PUBLIC THOROUGHFARES AND ALSO TO GRANT AND DEDICATE A PERPETUAL RIGHT AND EASEMENT OVER, UPON AND UNDER THE LANDS DESIGNATED HEREON AS PUBLIC UTILITY AND STORM DRAIN EASEMENTS, THE SAME TO BE USED FOR THE INSTALLATION MAINTENANCE AND OPERATION OF PUBLIC UTILITY SERVICE LINE, STORM DRAINAGE FACILITIES, IRRIGATION CANALS OR FOR THE PERPETUAL PRESERVATION OF WATER CHANNELS IN THEIR NATURAL STATE WHICHEVER IS APPLICABLE AS MAY BE AUTHORIZED BY THE GOVERNING AUTHORITY, WITH NO BUILDINGS OR STRUCTURES BEING ERECTED WITHIN SUCH EASEMENTS.

SIGNED THIS _____, 20____, 20____.

names of owners need to be on the owners dedication and the acknowledgement(s)

REVISED

ACKNOWLEDGMENT

ATE OF UTAH)ss.
UNTY OF)

ON THE _____, 20___, PERSONALLY APPEARED BEFORE ME, THE UNDERSIGNED NOTARY PUBLIC, _____ (AND) SIGNER(S) OF THE ABOVE OWNER'S DEDICATION AND CERTIFICATION, WHO BEING BY ME DULY SWORN, DID ACKNOWLEDGE TO ME _ FREELY, VOLUNTARILY, AND FOR THE PURPOSES THEREIN MENTIONED.

COMMISSION EXPIRES

ACKNOWLEDGMENT

STATE OF UTAH)SS.
COUNTY OF)

ON THE _____, 20__, PERSONALLY APPEARED BEFORE ME, THE UNDERSIGNED NOTARY PUBLIC, ____ ______ BEING BY ME DULY SWORN, ACKNOWLEDGED TO ME THEY ARE ____ OF SAID CORPORATION AND THAT THEY

SIGNED THE ABOVE OWNER'S DEDICATION AND CERTIFICATION FREELY, VOLUNTARILY, AND IN BEHALF OF SAID CORPORATION FOR THE PURPOSES THEREIN MENTIONED.

COMMISSION EXPIRES

NOTARY PUBLIC



Project Info.

SHADOW OAKS SUBD. NO. 3, 1ST AMEND.

Number: 7779-01 1"=40' Checked:__

WEBER-MORGAN HEALTH DEPARTMENT

HEREBY CERTIFY THAT THE SOILS, PERCOLATION RATES, AND SITE CONDITIONS FOR THIS SUBDIVISION HAVE BEEN INVESTIGATED BY THIS OFFICE AND ARE APPROVED FOR

N-SITE WASTEWATER	DISF	POSAL	SYSTEMS.	
IGNED THIS	DAY	OF	,	20

Weber County Recorder Entry No._____ Fee Paid ____ Filed For Record

And Recorded, _____ _____ In Book _____ Of The Official Records, Page

___ Deputy.

Reeve & Associates, Inc. - Solutions You Can Build

WEBER COUNTY ATTORNEY

SIGNED THIS _____, 20__.

WEBER COUNTY ATTORNEY

HAVE EXAMINED THE FINANCIAL GUARANTEE AND OTHER DOCUMENTS ASSOCIATED WITH THIS SUBDIVISION PLAT, AND IN MY OPINION THEY CONFORM WITH THE COUNTY

DEVELOPER:

BARBARA TRAINOR

OGDEN, UT. 84403

6508 S. 2800 E.

ORDINANCE APPLICABLE THERETO AND NOW IN FORCE AND

DIRECTOR, WEBER-MORGAN HEALTH DEPARTMENT

Recorded For: Weber County Recorder