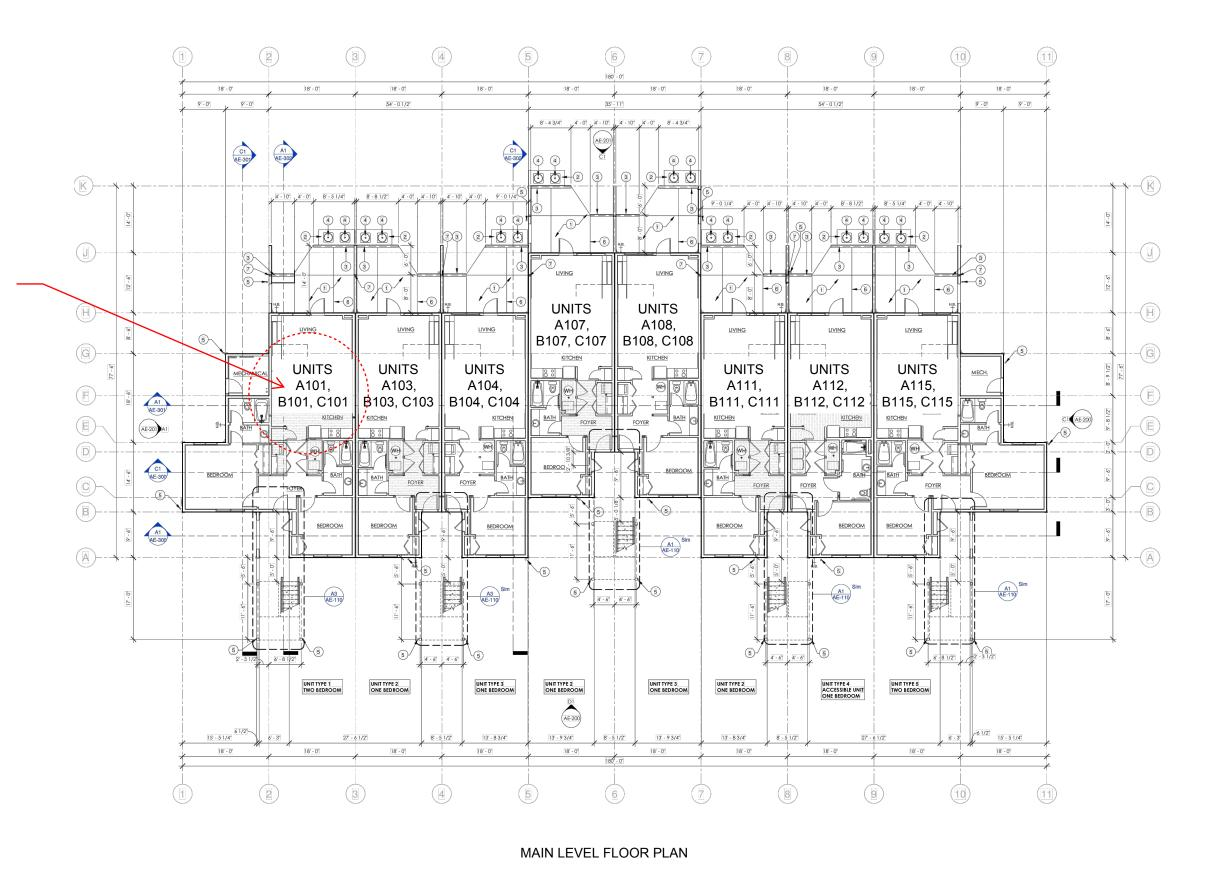
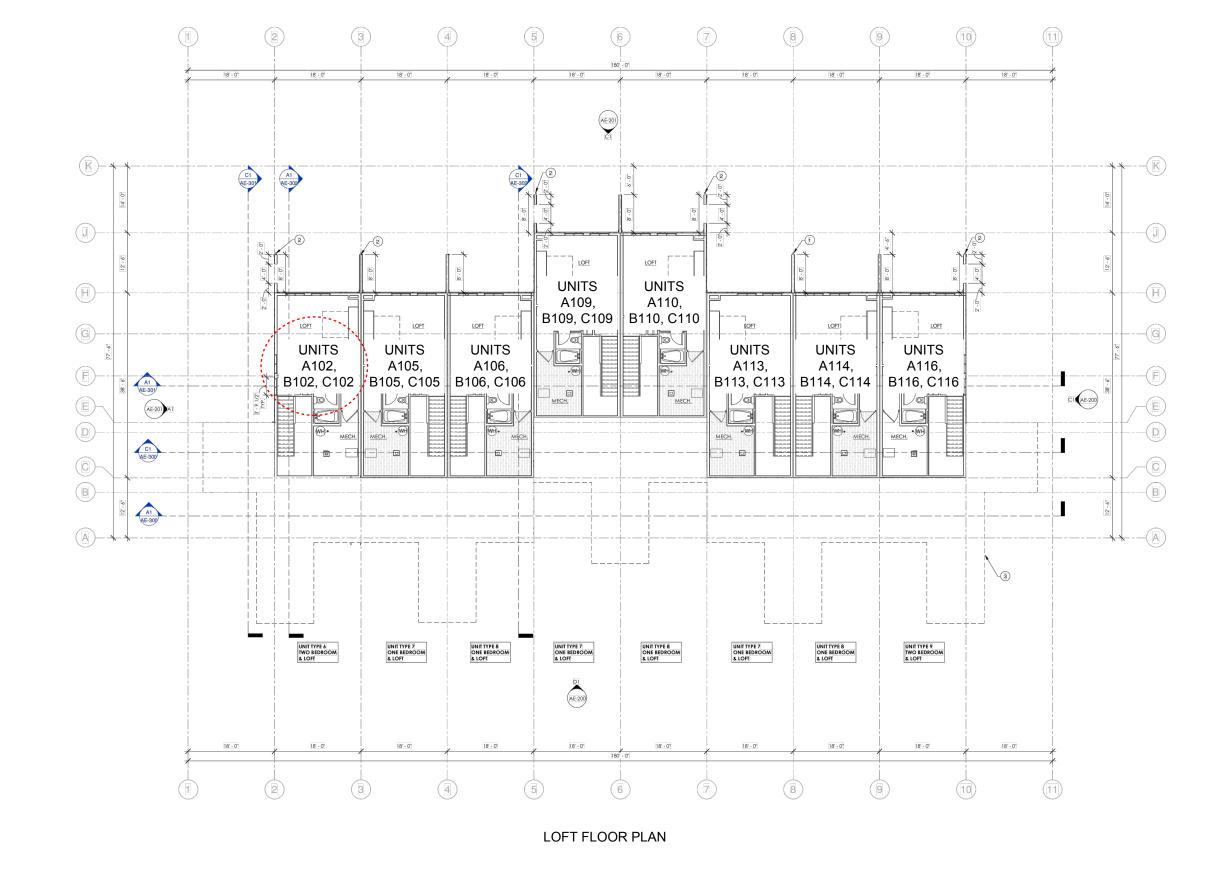
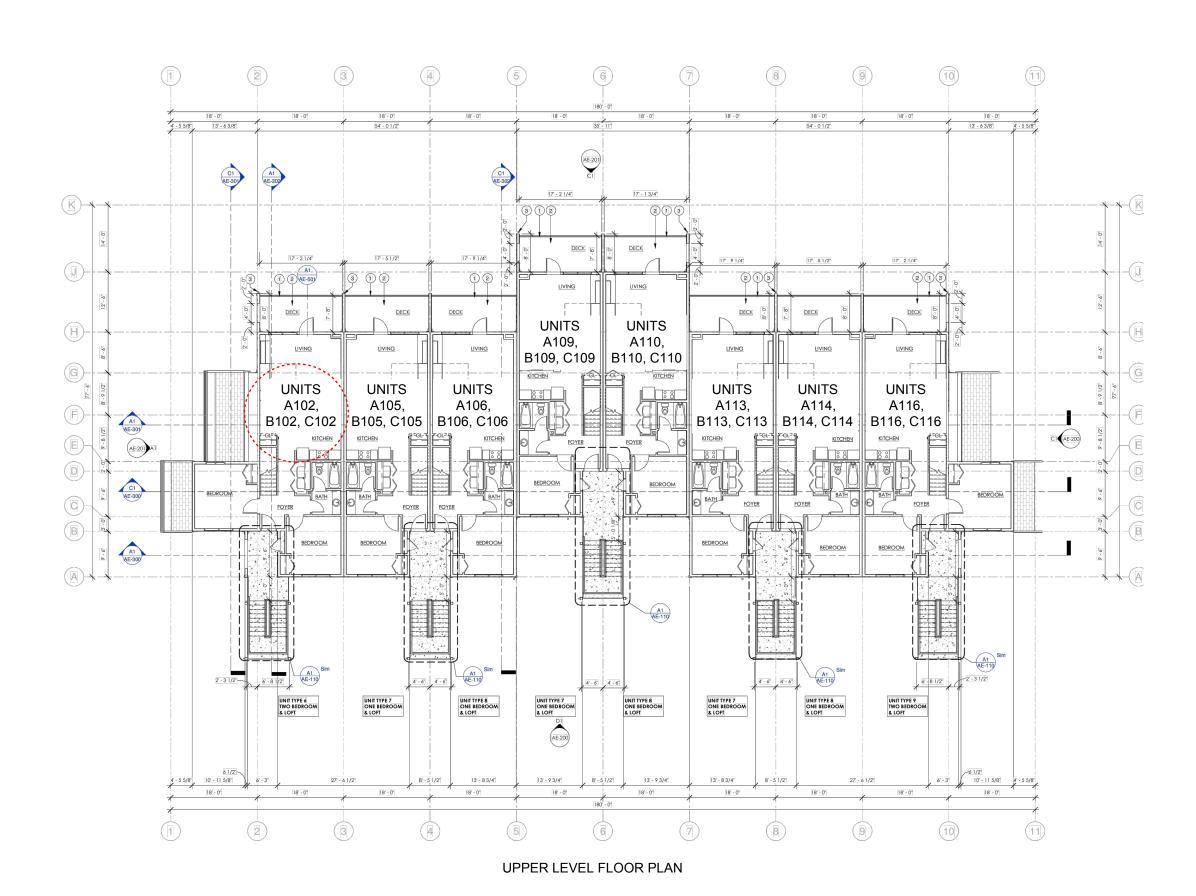


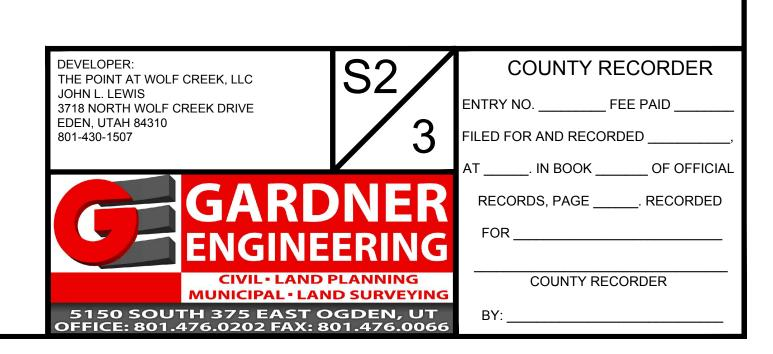
THE POINTE AT WOLF CREEK

LOCATED IN THE SOUTHWEST QUARTER OF SECTION 22,
TOWNSHIP 7 NORTH, RANGE 1 EAST, SALT LAKE BASE AND MERIDIAN,
WEBER COUNTY, UTAH
JUNE 2021









MES\1902-THE POINT\SURVEY\DWG\THE POINT - SUB PLAT.DV

How does the numbering work?
Each unit should be the same number.

