PURSUANT TO THE MASTER DECLARATION, POWDER MOUNTAIN OWNERS ASSOCIATION, INC., A UTAH NONPROFIT CORPORATION (@COMMUNITY ASSOCIATION") IS RESPONSIBLE FOR MAINTAINING ALL COMMON AREA, IF ANY, AND SHALL HAVE A PERPETUAL NON-EXCLUSIVE EASEMENT OVER ALL LOTS AND PARCELS FOR SUCH MAINTENANCE PURPOSES AS FURTHER DESCRIBED IN THE MASTER DECLARATION. SUCH RESPONSIBILITY AND EASEMENT MAY BE DELEGATED AND ASSIGNED TO THE MOUNTAIN HOMES AT POWDER MOUNTAIN OWNERS ASSOCIATION, INC., A UTAH NONPROFIT CORPORATION (@NEIGHBORHOOD ASSOCIATION").

- 3. THE PROPERTY AS DEPICTED ON THIS PLAT IS SUBJECT TO THE RIGHTS OF SMHG PHASE I AS DESCRIBED IN THE NEIGHBORHOOD DECLARATION, AND THE RIGHTS OF MASTER DEVELOPER AS DESCRIBED IN THE MASTER DECLARATION, AND SMHG PHASE I AND MASTER DEVELOPER SHALL HAVE THE RIGHT TO EXERCISE ANY APPLICABLE RIGHTS PROVIDED FOR IN SAID DECLARATIONS, INCLUDING, WITHOUT LIMITATION, RESERVATION AND GRANTING OF CERTAIN EASEMENTS, REDUCING OR RELOCATING IMPROVEMENTS WITHIN THE COMMUNITY, ADDING ADDITIONAL FACILITIES AND MAKING SUCH OTHER DEVELOPMENT DECISIONS AND CHANGES AS SMHG PHASE I OR MASTER DEVELOPER SHALL DETERMINE IN EACH OF THEIR SOLE AND EXCLUSIVE DISCRETION AND IN ACCORDANCE WITH APPLICABLE WEBER COUNTY ORDINANCES.
- 1. THE LOTS ARE SERVED BY PRIVATE WATER AND WASTEWATER LATERAL LINES. EACH OWNER SHALL BE RESPONSIBLE FOR THE MAINTENANCE AND REPLACEMENT OF ALL WATER AND SANITARY SEWER LATERALS SERVING THE RESIDENCE AND RELATED IMPROVEMENTS ON SUCH OWNER'S LOT IN ACCORDANCE WITH THE REQUIREMENTS OF THE POWDER MOUNTAIN WATER AND SEWER IMPROVEMENT DISTRICT (@PMWSID"). IN ADDITION, OWNERS WILL BE RESPONSIBLE FOR THE PAYMENT OF ALL PMWSID CHARGES FOR CONNECTION TO THE SYSTEM AND MONTHLY NON-CONNECTION AND WATER AND SEWER SERVICES.
- 5. ALL UTILITIES WITHIN THE PROJECT SHALL BE UNDERGROUND. NOTWITHSTANDING THE GRANT OF BLANKET UTILITY EASEMENTS IN THIS PLAT, SMHG PHASE II LLC (@DECLARANT") RESERVES THE RIGHT TO RECORD ONE OR MORE INSTRUMENTS WHICH NARROW AND LIMIT SUCH GRANT OF UTILITY EASEMENT TO THE ACTUAL WIDTH OF THE UTILITY IN THOSE SPECIFIC AREAS WHICH ACTUALLY CONTAIN THE UTILITY FACILITIES AS DESCRIBED IN SUCH INSTRUMENT AND FOR THE PURPOSES DESCRIBED THEREIN. SUCH RESERVED RIGHT IS SUBJECT TO THE UTILITY COMPANIES' RIGHTS THEN LOCATED UNDER THE REAL PROPERTY DEPICTED ON THIS PLAT.
- DECLARANT HEREBY GRANTS TO ALL UTILITY PROVIDERS AN EASEMENT OVER AND ACROSS ALL AREAS SHOWN HEREON AS PUBLIC UTILITY EASEMENTS FOR THE PURPOSE OF INSTALLING, MAINTAINING AND OPERATING EQUIPMENT AND FACILITIES ABOVE AND BELOW GROUND AS MAY BE NECESSARY OR DESIRABLE IN PROVIDING UTILITY SERVICES WITHIN AND WITHOUT THE LOTS, INCLUDING THE RIGHT OF ACCESS TO SUCH FACILITIES AND THE RIGHT TO REQUIRE REMOVAL OF ANY OBSTRUCTIONS INCLUDING STRUCTURES, TREES, AND VEGETATION THAT MAY HAVE BEEN PLACED WITHIN THE EASEMENTS. AT NO TIME MAY ANY PERMANENT STRUCTURES BE PLACED WITHIN THE PUBLIC UTILITY EASEMENTS WHICH INTERFERES WITH THE USE OF THE EASEMENTS WITHOUT THE PRIOR WRITTEN APPROVAL OF THE APPLICABLE UTILITY PROVIDERS.
- 7. THIS PLAT ESTABLISHES WHITE PINE DRIVE, MEADOW DRIVE, ASPEN DRIVE, AND BOBCAT DRIVE (SHOWN HERON AS ROAD PARCEL B, C, D, AND E) AS A LEGALLY RECOGNIZED AND PROPERLY SUBDIVIDED SEPARATE PARCELS OF REAL PROPERTY AND AS PUBLIC UTILITY EASEMENTS. THESE PARCELS ARE PRIVATE ROADS TO BE CONVEYED TO AND OPERATED, MAINTAINED AND REPAIRED BY THE COMMUNITY ASSOCIATION FOR THE USE AND BENEFIT AND AT THE EXPENSE OF ITS MEMBERS IN ACCORDANCE WITH THE MASTER DECLARATION, AND NEIGHBORHOOD DECLARATION, AS APPLICABLE. DECLARANT SHALL CONVEY ROAD PARCEL B, C, D AND E TO THE COMMUNITY ASSOCIATION IN ACCORDANCE WITH THE MASTER DECLARATION. THESE PRIVATE ROADS MAY BE RELOCATED BY MASTER DEVELOPER AS DESCRIBED IN THE MASTER DECLARATION AND IN ACCORDANCE WITH APPLICABLE WEBER COUNTY ORDINANCES. THE PRIVATE ROADS ARE NOT PUBLIC ROADS OR RIGHTS OF WAY. THIS PLAT SHALL NOT BE DEEMED TO GRANT ANY RIGHTS IN THE PUBLIC TO USE THE PRIVATE ROADS OR CREATE ANY OBLIGATIONS ON THE PART OF WEBER COUNTY TO MAINTAIN OR REPAIR. ALL SUCH USE AND MAINTENANCE SHALL BE GOVERNED BY THE TERMS AND PROVISIONS OF THE MASTER DECLARATION, AND NEIGHBORHOOD DECLARATION, AS APPLICABLE.
- 8. PMWSID WILL OWN ALL COMMON WATER AND SEWER MAINS AND APPURTENANCES WITHIN THE COMMUNITY.
- 9. AS FURTHER DESCRIBED IN THE MASTER DECLARATION, ALL LOTS AND ALL RESIDENCES AND IMPROVEMENTS CONSTRUCTED ON THE LOTS, SHALL COMPLY WITH THE DESIGN GUIDE. NO OWNER MAY CONSTRUCT, INSTALL, OR PERFORM OTHER WORK THAT IN ANY WAY ALTERS THE APPEARANCE OF ANY PROPERTY OR LOT WITHIN THE PROJECT, AND NO OWNER MAY CONSTRUCT ANY RESIDENCES OR IMPROVEMENTS WITHOUT COMPLIANCE WITH THE DESIGN GUIDE AS DESCRIBED IN THE MASTER DECLARATION
- 10. DECLARANT RESERVES FOR THE BENEFIT OF ITSELF, ITS SUCCESSORS AND ASSIGNS, THE RIGHT TO UNILATERALLY AMEND THE PLAT, WITHOUT THE CONSENT OF THE AFFECTED OWNER, AT ANY TIME AND FROM TIME TO TIME IF SUCH AMENDMENT IS NECESSARY TO SATISFY THE REQUIREMENTS OF ANY GOVERNMENTAL AUTHORITY, TO CORRECT MISTAKES, REMOVE OR CLARIFY AMBIGUITIES, OR FOR ANY OTHER PURPOSE SO LONG AS SUCH AMENDMENT TO THE PLAT DOES NOT MATERIALLY ADVERSELY AFFECT TITLE TO ANY PROPERTY AND IS IN ACCORDANCE WITH WEBER COUNTY ORDINANCES AND UTAH LAW. AS FURTHER SET FORTH IN THE MASTER DECLARATION, BY ACCEPTANCE OF A LOT EACH OWNER IRREVOCABLY APPOINTS MASTER DEVELOPER AS ATTORNEY-IN-FACT TO REALIGN AND ADJUST THE BOUNDARY LINES OF HIS LOT BY AMENDMENT TO THIS PLAT.
- . DECLARANT RESERVES FOR THE BENEFIT OF ITSELF, ITS SUCCESSORS AND ASSIGNS AND MASTER DEVELOPER, A BLANKET EASEMENT ACROSS ALL LOTS AND PARCELS FOR CONSTRUCTING AND MAINTAINING HIKING AND BIKING TRAILS (@TRAIL EASEMENT"). MASTER DEVELOPER MAY DESIGNATE, ADD TO, DELETE, OR MODIFY THE EXACT LOCATION OF THE TRAILS WITHOUT AN AMENDMENT TO THIS PLAT AS MORE FULLY DESCRIBED IN THE MASTER DECLARATION. DECLARANT HEREBY GRANTS TO THE NEIGHBORHOOD ASSOCIATION, COMMUNITY ASSOCIATION, AND THEIR MEMBERS AN EASEMENT FOR USE AND ENJOYMENT OF THE TRAIL EASEMENT, IN THE FUTURE AS-CONSTRUCTED LOCATIONS, AS MAY BE MODIFIED OR RELOCATED FROM TIME TO TIME, IN ACCORDANCE WITH THE MASTER DECLARATION AND ANY RULES AND REGULATIONS ADOPTED BY MASTER DEVELOPER.
- 2. DECLARANT RESERVES FOR THE BENEFIT OF ITSELF, ITS SUCCESSORS AND ASSIGNS, AND MASTER DEVELOPER A BLANKET EASEMENT ACROSS ALL LOTS AND PARCELS FOR CONSTRUCTING AND MAINTAINING SKI TRAILS AND OTHER SKI IMPROVEMENTS, AND FOR THE GENERAL USE OF SKIERS FOR INGRESS, EGRESS, AND RECREATIONAL PURPOSES OVER AND ACROSS THE LOTS (@SKI EASEMENT"). MASTER DEVELOPER MAY DESIGNATE, DEFINE, LOCATE, RELOCATE, AND MODIFY THE EXACT LOCATION OF THE SKI TRAILS WITHIN THE SKI EASEMENT WITHOUT AN AMENDMENT TO THIS PLAT AS MORE FULLY DESCRIBED IN THE MASTER DECLARATION. DECLARANT GRANTS AN EASEMENT IN FAVOR OF THE NEIGHBORHOOD ASSOCIATION, COMMUNITY ASSOCIATION, AND THEIR MEMBERS FOR USE AND ENJOYMENT OF THE SKI EASEMENT ACROSS, OVER, AND UNDER THE LOTS AND IN THE FUTURE AS-CONSTRUCTED LOCATIONS OF THE SKI TRAILS, AS MAY BE MODIFIED OR RELOCATED FROM TIME TO TIME, IN ACCORDANCE WITH THE MASTER DECLARATION AND ANY RULES AND REGULATIONS ADOPTED BY MASTER DEVELOPER.
- 13. DECLARANT RESERVES FOR THE BENEFIT OF ITSELF, ITS SUCCESSORS AND ASSIGNS, AND MASTER DEVELOPER, A TEMPORARY BLANKET EASEMENT ACROSS ALL LOTS ADJACENT TO A PRIVATE ROAD ("SLOPE EASEMENT") AS MORE FULLY DESCRIBED IN THE MASTER DECLARATION, AND NEIGHBORHOOD DECLARATION AS APPLICABLE. SUCH SLOPE EASEMENT IS FOR THE BENEFIT OF MASTER DEVELOPER, ITS EMPLOYEES, AND CONTRACTORS, FOR THE PURPOSE OF STABILIZING, CONSTRUCTING CUT SLOPES AND FILL SLOPES, AND PERFORMING OTHER CONSTRUCTION AND MAINTENANCE TO PREVENT EROSION ALONG THE PRIVATE ROADS. THE SLOPE EASEMENT ON EACH LOT SHALL AUTOMATICALLY TERMINATE AT SUCH TIME AS A CERTIFICATE OF OCCUPANCY IS ISSUED FOR A RESIDENTIAL BUILDING CONSTRUCTED ON SUCH LOT, AT WHICH TIME A SUBSTITUTE EASEMENT MAY BE REQUIRED FOR ONGOING MAINTENANCE AND REPAIR.
- 14. DECLARANT RESERVES FOR THE BENEFIT OF ITSELF, ITS SUCCESSORS AND ASSIGNS, AND MASTER DEVELOPER A BLANKET EASEMENT AND RIGHT ON, OVER, UNDER AND ACROSS ALL PRIVATE ROADS FOR THE CONSTRUCTION. MAINTENANCE, AND OPERATION OF TUNNELS, BRIDGES AND/OR SKI LIFTS OVER AND UNDER THE ROAD. DECLARANT MAY CONVEY, TRANSFER, OR ASSIGN ITS RIGHTS WITH RESPECT TO SUCH EASEMENT.
- 15. CERTAIN PARCELS MAY BE DESIGNATED AS @OPEN SPACE." SUCH OPEN SPACE PARCELS SHALL BE INITIALLY OWNED BY DECLARANT AND ARE NOT PART OF ANY COMMON AREA UNLESS DESIGNATED AS SUCH BY DECLARANT OR CONVEYED BY DECLARANT TO THE NEIGHBORHOOD ASSOCIATION OR COMMUNITY ASSOCIATION. NOTWITHSTANDING THE DESIGNATION AS OPEN SPACE, THE PERMITTED USES AND ANY APPLICABLE RESTRICTIONS FOR SUCH PARCELS SHALL BE AS SET FORTH IN THE NEIGHBORHOOD DECLARATION AND MASTER DECLARATION. DECLARANT RESERVES THE RIGHT, FOR ITSELF, ITS SUCCESSORS AND ASSIGNS, AND MASTER DEVELOPER, TO BUILD FACILITIES AND AMENITIES WITHIN ANY AREA DESIGNATED AS OPEN SPACE, AND RESERVES THE RIGHT TO AMEND, RELOCATE, REDUCE, OR OTHERWISE CHANGE THE AREAS DESIGNATED AS OPEN SPACE SO LONG AS THE AMOUNT OF DESIGNATED OPEN SPACE FOR THE ENTIRE COMMUNITY COMPLIES WITH THE OPEN SPACE REQUIREMENTS IMPOSED BY WEBER COUNTY.
- 16. DECLARANT GIVES NOTICE THAT THE LOTS SHOWN ON THIS PLAT ARE IN A SKI RESORT AREA (@SKI RESORT") IN WHICH HEAVY SNOW FALLS, WIND PATTERNS, AND OTHER CONDITIONS HAVE THE POTENTIAL TO CAUSE AVALANCHES IN CERTAIN AREAS. NO STUDIES HAVE BEEN CONDUCTED TO DETERMINE WHETHER ANY OF THE LOTS ARE WITHIN POTENTIAL AVALANCHE INFLUENCE AND AVALANCHE CONTROL ZONES. CERTAIN AREAS WITHIN THE SKI RESORT MAY BE SUBJECT TO AVALANCHE CONTROLS BY THE OPERATOR OF THE SKI RESORT AND SUCH CONTROL PROCEDURES MAY INVOLVE THE USE OF EXPLOSIVE CHARGES AND MAY TRIGGER AVALANCHES AS WELL AS OCCASIONAL ROAD, DRIVEWAY, AND SKI TRAIL CLOSURES. DECLARANT MAKES NO REPRESENTATION WITH RESPECT TO THE OPERATIONS OF THE SKI RESORT OR THE POTENTIAL RISKS OR HAZARDS ASSOCIATED WITH AVALANCHES OR AVALANCHE CONTROL. EACH OWNER OF A LOT SHOULD CONDUCT ITS OWN STUDIES PRIOR TO CONSTRUCTING ANY IMPROVEMENTS ON A LOT.
- 17. ALL LOTS DEPICTED ON THIS PLAT ARE LOCATED IN A LIGHTLY DEVELOPED SEMI-WILDERNESS AREA CONTAINING ANIMALS TYPICALLY FOUND IN THE MOUNTAINS, INCLUDING WITHOUT LIMITATION, BEARS, MOUNTAIN LIONS, MOOSE, DEER, ELK, SKUNKS, SQUIRRELS, RACCOONS, AND OTHER ANIMALS, BIRDS, INSECTS, AND REPTILES NATIVE OR MIGRATORY TO THE AREA. SUCH ANIMALS ROAM FREELY AND MAY ENTER THE LOTS AND OTHER PRIVATELY OWNED PROPERTIES, SCAVENGING, EATING AND DAMAGING PLANTS, FLOWERS, SHRUBS AND TREES, AND CREATING POTENTIAL HAZARDS, NUISANCES AND DAMAGE TO PERSONS AND PROPERTY. EACH OWNER SHALL ASSUME ALL SUCH RISKS AND CONDITIONS FOR ANY SUCH DAMAGE.
- 18. DUE TO THE TOPOGRAPHY AND THE LOCATION OF THIS SUBDIVISION, ALL OWNERS WILL ACCEPT RESPONSIBILITY FOR ANY STORM WATER RUNOFF FROM THE ROAD ADJACENT TO THEIR LOT AND THE REMAINDER OF THIS
- 19. NOTICE TO PURCHASERS OF RESTRICTED (R) LOTS: LOTS DESIGNATED BY THE LETTER @R" AFTER THE LOT NUMBER ARE RESTRICTED LOTS AND BUILDING DEVELOPMENT ON SUCH LOTS IS SUBJECT TO THE PROVISIONS OF SECTION 108-14 OF THE WEBER COUNTY LAND USE CODE. APPROVAL OF A RESTRICTED LOT DOES NOT GUARANTEE THE LOT IS BUILDABLE. A HILLSIDE REVIEW AS OUTLINED IN THE LAND USE CODE SHALL BE DONE TO DETERMINE IF A LOT IS BUILDABLE.
- 20. PARKING ON ANY STREETS AND ROADS SHOWN ON THIS PLAT IS PROHIBITED.
- 21. THE NEIGHBORHOOD DECLARATION AND MASTER DECLARATION SET FORTH THE TERMS AND RESTRICTIONS FOR NIGHTLY RENTALS AND LEASING OF LOTS IN THE PROJECT.
- 22. ACCESS TO THE PROJECT IS BY WAY OF A STATE HIGHWAY MAINTAINED BY THE UTAH DEPARTMENT OF TRANSPORTATION, WEBER COUNTY PUBLIC ROADS (MAINTAINED BY WEBER COUNTY), AS WELL AS PRIVATE ROADS. SEVERE WEATHER CONDITIONS MAY MAKE CERTAIN ROADS IMPASSABLE OR SUBJECT TO REDUCED VISIBILITY, SNOW, ICE, AND OTHER RISKS, AND ROADS MAY BE CLOSED DURING CERTAIN PERIODS.
- 23. DECLARANT RESERVES FOR THE BENEFIT OF ITSELF, ITS SUCCESSORS AND ASSIGNS, AND MASTER DEVELOPER A SNOW STORAGE EASEMENT AS A BLANKET SNOW RELOCATION AND SNOW STORAGE EASEMENT OVER AND ACROSS ALL LOTS AND PARCELS FOR THE RELOCATION, MOVEMENT, AND STORAGE OF SNOW (@SNOW STORAGE EASEMENT"). PARTICULAR SNOW STORAGE ZONES, WHICH ARE LOCATED WITHIN THE SNOW STORAGE EASEMENT, ARE IDENTIFIED ON THE PLAT. MASTER DEVELOPER MAY DESIGNATE, DEFINE, LOCATE, RELOCATE, AND MODIFY THE EXACT LOCATION OF THE SNOW STORAGE EASEMENT WITHOUT AN AMENDMENT TO THIS PLAT AS MORE FULLY DESCRIBED IN THE MASTER DECLARATION.
- 24. BOBCAT RIDGE AT POWDER MOUNTAIN IS LOCATED WITHIN THE NATURAL HAZARDS AREA. A GEOTECHNICAL AND GEOLOGIC INVESTIGATION HAS BEEN PERFORMED BY @IGES" DATED SEPTEMBER 20, 2018, PROJECT #01628-028. THE FINAL REPORT IS AVAILABLE FOR PUBLIC REVIEW AT THE WEBER COUNTY PLANNING DIVISION OFFICE. CERTAIN LOTS HAVE BEEN IDENTIFIED WITHIN THE REPORT AS HAVING A RISK OF SHALLOW LANDSLIDES AND/OR SHALLOW GROUNDWATER CONDITIONS. THESE RISKS CAN BE REDUCED DEPENDING ON WHERE THE HOME WILL BE LOCATED ON THE LOT OR BY WAY OF REMEDIAL GRADING, INSTALLING LAND DRAINS, OR NOT CONSTRUCTING A BASEMENT LEVEL WITHIN THE HOME.
- 25. OWNERS SHALL ENSURE THAT ALL CONSTRUCTION CONTRACTS FOR EARTHWORK ON ANY LOT SHALL CONTAIN, AND OWNERS SHALL ENFORCE, THE FOLLOWING PROVISION: @CONTRACTORS DURING EARTHWORK IF PERSISTENT AND RECOGNIZABLE GROUNDWATER FLOW, DEFINED AS CONTINUOUS SUBSURFACE FLOW INTO AN EXCAVATION THAT PERSISTS FOR FORTY-EIGHT (48) HOURS, IS ENCOUNTERED DURING EXCAVATION, THE CONTRACTOR SHALL HIRE A QUALIFIED GEOTECHNICAL AND/OR GROUNDWATER HYDROLOGY PROFESSIONAL TO PERFORM A SITE-SPECIFIC GROUNDWATER HYDROLOGY STUDY AND RECOMMEND APPROPRIATE MITIGATION TECHNIQUES. THESE MITIGATION TECHNIQUES SHALL BE INCORPORATED INTO THE CONTRACTOR'S CONSTRUCTION PLANS AND PROPERLY IMPLEMENTED AND MONITORED. THE CONTRACTOR SHALL ALSO IMMEDIATELY CONTACT THE MASTER DEVELOPER TO ADVISE HIM THAT PERSISTENT AND RECOGNIZABLE GROUNDWATER FLOW WAS ENCOUNTERED AND TO SHARE THE RESULTS OF THE GEOTECHNICAL/HYDROLOGY STUDY AND WHAT MITIGATION MEASURES ARE BEING UNDERTAKEN. EXCAVATION AND BLASTING FOR THE INSTALLATION OF ROADS, FOUNDATIONS AND/OR UTILITIES SHALL BE PERFORMED SUCH THAT TRENCHES OR FRACTURES CREATED DURING BLASTING PROCEDURES WILL NOT DRAIN OR REDIRECT GROUNDWATER THAT PROVIDES WETLAND SOURCE HYDROLOGY."
- 26. ALL LOTS DEPICTED IN THIS PLAT ARE SUBJECT TO AN ASSESSMENT LIEN PURSUANT TO WEBER COUNTY ASSESSMENT ORDINANCE NO. 2013-21, AS AMENDED BY ORDINANCE NO. 2013-24 (AS AMENDED, THE @ORDINANCE") WHEREBY EACH LOT SHALL BE ASSESSED ONE EQUIVALENT RESIDENTIAL UNIT AS DEFINED IN THE ORDINANCE AND AS SET FORTH IN TABLE A SHOWN ON THIS PLAT.
- 27. THE MASTER DECLARATION RESTRICTS THE USE OF THE LOTS TO ONE PRIVATE DWELLING UNIT (AS DEFINED IN THE MASTER DECLARATION). NO ACCESSORY BUILDINGS OR GUEST HOUSE MAY BE CONSTRUCTED WITHOUT THE PRIOR WRITTEN APPROVAL OF MASTER DEVELOPER. NOTWITHSTANDING THE FOREGOING, ONE ACCESSORY DWELLINGS UNIT (AS DEFINED IN WEBER COUNTY CODE SEC. 101-1-7, AS AMENDED FROM TIME TO TIME) MAY BE CONSTRUCTED ON EACH OF LOTS 27, 29, 30, 31 AND 42 SUBJECT TO MASTER DEVELOPER APPROVAL IN ACCORDANCE WITH THE MASTER DECLARATION, THE DESIGN GUIDE AND WITH THE APPROVAL OF THE ARCHITECTURAL REVIEW COMMITTEE, AND IN ACCORDANCE WITH ALL LOCAL, STATE, AND FEDERAL LAWS AND THE APPROVAL OF WEBER COUNTY.

WEBER COUNTY ATTORNEY

I HAVE EXAMINED THE FINANCIAL GUARANTEE AND OTHER

ORDINANCE APPLICABLE THERETO AND NOW IN FORCE AND

SIGNED THIS _____ DAY OF _____ , 20 ____ .

IN MY OPINION THEY CONFORM WITH THE COUNTY

SIGNATURE

AFFECT.

WEBER COUNTY SURVEYOR I HEREBY CERTIFY THAT THE WEBER COUNTY SURVEYOR'S OFFICE HAS REVIEWED THIS PLAT AND ALL CONDITIONS FOR APPROVAL BY THIS OFFICE DOCUMENTS ASSOCIATED WITH THIS SUBDIVISION PLAT AND HAVE BEEN SATISFIED. THE APPROVAL OF THIS PLAT BY THE WEBER

COUNTY SURVEYOR DOES NOT RELIEVE THE LICENSED LAND SURVEYOR WHO ASSOCIATED THEREWITH.

WEBER COUNTY ENGINEER HEREBY CERTIFY THAT THE REQUIRED PUBLIC IMPROVEMENT STANDARDS AND DRAWINGS FOR THIS SUBDIVISION CONFORM WITH COUNTY STANDARDS AND THE COMMISSION ON THIS _____ DAY OF _____ AMOUNT OF THE FINANCIAL GUARANTEE IS SUFFICIENT FOR | 20 _____. THE INSTALLATION OF THESE IMPROVEMENTS. SIGNED THIS ______ DAY OF ______ , 20 _____.

SOLE MEMBER OF SMHG PHASE II INVESTOR LLC.

NOTARY PUBLIC

WEBER COUNTY PLANNING COMMISSION APPROVAL THIS IS TO CERTIFY THAT THIS SUBDIVISION PLAT WAS DULY APPROVED BY THE WEBER COUNTY PLANNING

WEBER COUNTY COMMISSION ACCEPTANCE THIS IS TO CERTIFY THAT THIS SUBDIVISION PLAT, THE DEDICATION OF STREETS AND OTHER PUBLIC WAYS AND FINANCIAL GUARANTEE OF PUBLIC THIS ______ , 20____ , 20____ . CHAIRMAN, WEBER COUNTY COMMISSION

ATTEST:

TITLE:

IMPROVEMENTS ASSOCIATED WITH THIS SUBDIVISION THEREON ARE HEREBY APPROVED AND ACCEPTED BY THE COMMISSIONERS OF WEBER COUNTY, UTAH

SURVEYOR'S CERTIFICATE

I, NATHAN CHRISTENSEN, DO HEREBY CERTIFY THAT I AM A REGISTERED PROFESSIONAL LAND SURVEYOR AND HOLD A LICENSE IN THE STATE OF UTAH IN ACCORDANCE WITH TITLE 58, CHAPTER 22, PROFESSIONAL ENGINEERS AND PROFESSIONAL LAND SURVEYORS ACT, AND THAT I HAVE COMPLETED A SURVEY OF THE PROPERTY DESCRIBED ON THIS PLAT IN ACCORDANCE WITH SECTION 17-23-17 AND HAVE VERIFIED ALL MEASUREMENTS AND HAVE PLACED MONUMENTS AS REPRESENTED ON THIS PLAT, IN ACCORDANCE WITH STATE CODE AND COUNTY ORDINANCE WCO 106-1-8(C)(2), AND THAT THIS PLAT, BOBCAT RIDGE AT POWDER MOUNTAIN PHASE 2, IN WEBER COUNTY, UTAH, HAS BEEN DRAWN CORRECTLY TO THE DESIGNATED SCALE AND IS A TRUE AND CORRECT REPRESENTATION OF THE HEREON DESCRIBED LANDS, BASED UPON DATA COMPILED FROM RECORDS IN THE WEBER COUNTY RECORDER'S OFFICE AND FROM SAID SURVEY MADE ON THE GROUND. I FURTHER CERTIFY THAT THE REQUIREMENTS OF APPLICABLE STATUTES AND ORDINANCES OF WEBER COUNTY CONCERNING ZONING REQUIREMENTS REGARDING LOT MEASUREMENTS HAVE BEEN COMPLIED WITH.

NATHAN CHRISTENSEN PROFESSIONAL LAND SURVEYOR UTAH CERTIFICATE NO. 10175991

LEGAL DESCRIPTION NORTH PARCEL

BEGINNING AT A POINT, SAID POINT BEING EAST 31.51 FEET AND SOUTH 1985.88 FEET, FROM THE NORTH QUARTER CORNER OF SECTION 8, TOWNSHIP 7 NORTH, RANGE 2 EAST, SALT LAKE BASE AND MERIDIAN (BASIS OF BEARINGS FOR THIS DESCRIPTION IS NORTH 89°55'51" WEST ALONG THE LINE BETWEEN THE NORTHWEST CORNER OF SECTION 6, TOWNSHIP 7 NORTH, RANGE 2 EAST, SALT LAKE BASE AND MERIDIAN AND THE MONUMENT AT THE INTERSECTION OF THE WEBER/CACHE COUNTY LINE, TIE FROM THE NORTHWEST CORNER OF SECTION 6 TO THE NORTH QUARTER CORNER OF SECTION 8 IS SOUTH 53°43'38" EAST 9312.68 FEET); THENCE S21°51'04"W 133.74 FEET; THENCE S01°46'37"W 50.00 FEET; THENCE S88°13'23"E 99.62 FEET; THENCE S24°43'44"W 370.73 FEET; THENCE ALONG A NON-TANGENT CURVE TO THE LEFT HAVING A RADIUS OF 64.00 FEET, THROUGH A CENTRAL ANGLE OF 51°43'50" (CHORD BEARING AND DISTANCE OF S88°42'44"W 55.84 FEET) FOR AN ARC DISTANCE OF 57.78 FEET; THENCE \$62°50'49"W 288.01 FEET; THENCE N27°09'11"W 215.93 FEET; THENCE N41°39'19"W 275.80 FEET; THENCE N25°04'25"W 164.74 FEET; THENCE N54°31'54"E 296.47 FEET; THENCE S82°09'52"E 534.14 FEET TO THE POINT OF BEGINNING.

CONTAINS: 363,671 S.F. OR 8.349 ACRES

LEGAL DESCRIPTION SOUTH PARCEL

BEGINNING AT A POINT, SAID POINT BEING EAST 611.39 FEET AND SOUTH 2946.88 FEET, FROM THE NORTH QUARTER CORNER OF SECTION 8, TOWNSHIP 7 NORTH, RANGE 2 EAST, SALT LAKE BASE AND MERIDIAN (BASIS OF BEARINGS FOR THIS DESCRIPTION IS NORTH 89°55'51" WEST ALONG THE LINE BETWEEN THE NORTHWEST CORNER OF SECTION 6, TOWNSHIP 7 NORTH, RANGE 2 EAST, SALT LAKE BASE AND MERIDIAN AND THE MONUMENT AT THE INTERSECTION OF THE WEBER/CACHE COUNTY LINE, TIE FROM THE NORTHWEST CORNER OF SECTION 6 TO THE NORTH QUARTER CORNER OF SECTION 8 IS SOUTH 53°43'38" EAST 9312.68 FEET); THENCE S38°13'43"E 112.94 FEET; THENCE S00°00'00"W 170.59 FEET; THENCE S51°43'36"W 122.23 FEET; THENCE S15°10'53"E 92.42 FEET; THENCE S74°49'07"W 170.73 FEET; THENCE S15°10'53"E 128.06 FEET; THENCE S60°20'29"W 231.22 FEET; THENCE N29°39'31"W 220.89 FEET; THENCE N37°02'43"W 420.51 FEET; THENCE N27°09'11"W 245.70 FEET; THENCE N62°50'49"E 278.69 FEET; THENCE S27°09'II"E 245.70 FEET; THENCE N62°50'49"E 258.28 FEET; THENCE S60°18'41"E 161.75 FEET; THENCE S58°51'23"E 50.00 FEET; THENCE ALONG A NON-TANGENT CURVE TO THE RIGHT HAVING A RADIUS OF 150.00 FEET, THROUGH A CENTRAL ANGLE OF 20°37'40" (CHORD BEARING AND DISTANCE OF N41°27'27"E 53.71 FEET) FOR AN ARC DISTANCE OF 54.00 FEET TO THE POINT OF BEGINNING

SURVEYOR'S NARRATIVE:

- I. THE PURPOSE FOR THIS SURVEY AND PLAT IS TO SUBDIVIDE THE AFORESAID TRACT OF LAND INTO LOTS, STREETS, PARCELS AND EASEMENTS AS SHOWN HEREON AND AS DIRECTED BY THE CLIENT
- 2. THE BASIS-OF-BEARING FOR THIS PLAT IS N 89°55'51"W ALONG THE NORTH SECTION LINE BETWEEN THE NORTHEAST CORNER OF SECTION I, T.7N., R.IE., S.L.B. M,, AND A FOUND WEBER COUNTY MONUMENT AT THE INTERSECTION OF THE WEBER/CACHE COUNTY LINE AND SAID SECTION SECTION LINE. (THIS BEARING DIFFERS FROM THE WEBER COUNTY SURVEYOR'S BEARING BY 00°00'14" AS SHOWN ON THE COUNTY LINE DECLARATION RECORD PLAT BOOK 74, PAGE 64.)
- 3. THE NORTHEASTERLY LINES OF THE NORTH PARCEL AND THE SOUTH PARCEL ARE SET AND DETERMINED BY BOBCAT RIDGE AT POWDER MOUNTAIN PHASE I, WHICH WAS DETERMINED BY SECTION CORNERS SHOWN HEREON. ALL OTHER BOUNDARY LINES, LOT LINES, AND RIGHT-OF-WAY LINES ARE DETERMINED BY CLIENT, AND SHOWN HEREON.

Sheet 1 of 2



RECORDED # STATE OF UTAH, COUNTY OF WEBER, RECORDED AND FILED AT THE REQUEST OF: ENTRY NO: _____ BOOK: ___ PAGE: FEE \$

WEBER COUNTY RECORDER

SMHG PHASE II INVESTOR, LLC 3923 N. WOLF CREEK DR. EDEN, UT 84310

OWNER

EXECUTED THIS PLAT FROM THE RESPONSIBILITIES AND/OR LIABILITIES SIGNED THIS ______ DAY OF ______, 20_____.

COUNTY SURVEYOR

CHAIRMAN-WEBER COUNTY PLANNING COMMISSION

BOBCAT RIDGE AT POWDER

MOUNTAIN, PHASE 2

LOCATED IN ALL OF SECTION 8,

TOWNSHIP 7 NORTH, RANGE 2 EAST

SALT LAKE BASE \$ MERIDIAN,

WEBER COUNTY, UTAH

JUNE 2019

VICINITY MAP

N.T.S.

SMHG PHASE II INVESTOR LLC ("DECLARANT"), AS THE OWNER OF THE HEREIN DESCRIBED TRACT OF

LAND, DOES HEREBY SET APART AND SUBDIVIDE THE SAME INTO LOTS AND PARCELS AS SHOWN HEREON,

SUBJECT TO ALL OF THE RESTRICTIONS, RIGHTS AND LIMITATIONS SET FORTH IN THE PLAT NOTES, AND

NAME SAID TRACT, TO BE KNOWN AS BOBCAT RIDGE AT POWDER MOUNTAIN, PHASE 2, AND DOES HEREBY:

• PRIVATE STREETS, ACCESS, RIGHTS-OF-WAY. DEDICATE AND RESERVE UNTO DECLARANT, ITS HEIRS,

ADJOINING SUBDIVISIONS THAT MAY BE SUBDIVIDED BY THE UNDERSIGNED OWNER, ITS SUCCESSORS OR

GRANTEES AND ASSIGNS, AND SUMMIT MOUNTAIN HOLDING GROUP, L.L.C. AS MASTER DEVELOPER A

RIGHT-OF-WAY TO BE USED IN COMMON WITH ALL OTHERS WITHIN SAID SUBDIVISION (AND THOSE

ASSIGNS) ON, OVER AND ACROSS ALL THOSE PORTIONS OR PARTS OF SAID TRACT OF LAND

• PUBLIC UTILITY AND DRAINAGE EASEMENTS. GRANT AND DEDICATE A PERPETUAL RIGHT AND

EASEMENT OVER, UPON AND UNDER THE LANDS DESIGNATED AS PUBLIC UTILITY, STORM WATER

DETENTION PONDS AND DRAINAGE EASEMENTS. THE SAME TO BE USED FOR THE INSTALLATION

THE PERPETUAL PRESERVATION OF WATER CHANNELS IN THEIR NATURAL STATE WHICHEVER IS

APPLICABLE AS MAY BE AUTHORIZED BY THE GOVERNING AUTHORITY, WITH NO BUILDINGS OR

MAINTAINED BY POWDER MOUNTAIN OWNERS ASSOCIATION, INC., A UTAH NONPROFIT

DESIGNATED ON SAID PLAT AS PRIVATE STREETS AS ACCESS TO THE INDIVIDUAL LOTS, TO BE

CORPORATION (@COMMUNITY ASSOCIATION"), WHOSE MEMBERSHIP CONSISTS OF DECLARANT AND THE

MAINTENANCE AND OPERATION OF PUBLIC UTILITY SERVICE LINE, STORM DRAINAGE FACILITIES, OR FOR

• PRIVATE EASEMENTS. GRANT AND DEDICATE THOSE CERTAIN EASEMENTS DESCRIBED IN NOTES 2, II,

12, 13, 14, AND 23 OF THIS PLAT. SUCH NOTES AND THE RESERVATION AND GRANT OF EASEMENTS

IN WITNESS WHEREOF, DECLARANT HAS EXECUTED THIS OWNER'S DEDICATION AS OF THE . , DAY

PROJECT

I OCATION

OWNER'S DEDICATION:

OWNERS OF THE LOTS DEPICTED ON THIS PLAT.

STRUCTURES BEING ERECTED WITHIN SUCH EASEMENTS.

DESCRIBED THEREIN ARE INCORPORATED HEREIN BY REFERENCE.

SMHG PHASE II INVESTOR LLC, A DELAWARE LIMITED LIABILITY COMPANY.

BY: SMHG INVESTMENTS, LLC, A DELAWARE LIMITED LIABILITY COMPANY

ITS: SOLE MEMBER

TITLE: AUTHORIZED SIGNATORY

STATE OF UTAH _____

ACKNOWLEDGEMENT:

SIGNATURE

THE FOREGOING INSTRUMENT WAS ACKNOWLEDGED BEFORE ME THIS _____ DAY OF_____

MY COMMISSION EXPIRES: _____

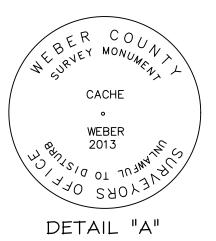
RESIDING IN: _____


____, THE AUTHORIZED SIGNATORY FOR SMHG INVESTMENTS LLC, THE

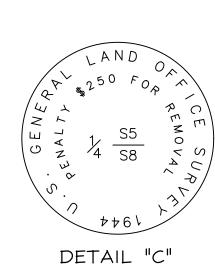
BASIS OF BEARINGS N 89°55'51" W 1381.07' (N 89°56'05" W 1380.98' RECORD)

FOUND WEBER COUNTY LINE MONUMENT PER WEBER COUNTY -SURVEYOR, 4" BRASS CAP 2013, GOOD CONDITION FLUSH IN CONCRETE DETAIL "A"

NORTHEAST CORNER SECTION 1, TOWNSHIP 7 NORTH, RANGE I EAST SALT LAKE BASE AND MERIDIAN FOUND GLO 1944, 4" BRASS CAP, -GOOD CONDITION 6" ABOVE GROUND DETAIL "B"







	CURVE TABLE				
CURVE	RADIUS	LENGTH	DELTA	BEARING	CHORD
CI	600.00	181.10	17°17'39"	583°07'47"W	180.42
C2	89.00	80.42	51°46'23"	588°44'01"W	77.71
СЗ	175.00	84.10	27°32'03"	N44°54'39"E	83.29
C4	200.00	71.85	20°34'59"	N41°26'07"E	71.46
C5	200.00	24.26	6°57'04"	N55°12'08"E	24.25
С6	23.00	20.77	51°43'51"	532°48'44"W	20.07
C7	54.50	64.56	67°52'19"	N40°52'58"E 60.85	
C8	54.50	32.55	34°13'20"	588°04'12"E	32.07
C9	54.50	46.36	48°44'16"	S46°35'24"E 44.97	
C10	54.50	45.08	47°23'21"	501°28'25"W 43.80	
CII	54.50	81.08	85°14'27"	S67°47'18"W 73.8	
Cl2	23.00	20.77	51°43'52"	N84°32'36"E	20.07
CI3	150.00	12.81	4°53'28"	N56°13'56"E	12.80
C14	150.00	59.28	22°38'34"	N42°27'55"E	58.89
CI5	625.00	71.61	6°33'52"	588°29'41"W	71.57
C16	625.00	117.04	10°43'48"	579°50'52"W	116.87
C17	23.00	20.77	51°43'51"	579°39'06"E	20.07
C18	54.50	5.12	5°22'41"	N56°28'31"W 5.11	
C19	54.50	68.43	71°56'21"	S84°51'57"W 64.02	
C20	54.50	54.80	57°36'36"	S20°05'29"W 52.52	
C21	54.50	65.02	68°21'23"	542°53'31"E 61.23	
C22	54.50	76.27	80°10'41"	N62°50'27"E 70.19	
C23	23.00	20.77	51°43'48"	548°37'00"W	20.07
C24	575.00	120.90	12°02'51"	580°30'23"W	120.68
C25	575.00	52.65	5°14'48"	589°09'13"W 52.64	
C26	114.00	91.61	46°02'34"	N88°22'39"W 89.16	
C27	114.00	11.45	5°45'15"	S65°43'27"W	11.44
C28	54.50	15.20	15°58'32"	S56°53'03"W	15.15
C29	54.50	15.20	15°58'32"	540°54'31"W	15.15

LEGEND

 BOUNDARY LINE
 SECTION LINE
 ADJOINER DEED LINES
 RIGHT-OF-WAY LINE
 ROAD CENTERLINE

SECTION CORNER AS

SET CL MONUMENT

SET NO.5 X 24" LONG REBAR WITH PLASTIC CAP STAMPED "TALISMAN"

LINE TABLE					
LINE	LENGTH	BEARING			
LI	71.12	S58°40'40"W			
L2	10.27	558°40'40"W			
L3	60.85	S58°40'40"W			
L4	88.57	N74°28'58"E			
L5	27.72	S74°28'58"W			
L6	60.85	574°28'58"W			
L7	278.69	562°50'49"W			
L8	75.73	N41°06'13"W			
L9	15.00	N48°53'47"E			
LIO	15.00	N48°53'47"E			
LII	75.73	N41°06'13"W			
LI2	100.00	N67°46'44"E			

SMHG PHASE II INVESTOR, LLC. 3923 N. WOLF CREEK DR. EDEN, UT, 84310

TABI (SEE PLAT	LE A NOTE 26)	
LOT NO.	ERU'S	
27	1	
28	1	
29	1	
30	1	
31	1	
32	1	
33	1	
34	1	
35	1	
36	1	
37	1	
38	1	
39	1	
40	1	
41	1	
42	1	
43	1	
44	1	
45	1	
46	1	
47	1	
48	1	

SMHG LANDCO LLC

PARCEL NO. 23-012-0161

O' DRAINAGE

EASEMENT 5'

ON EACH SIDE OF LOT LINE

LOT 40 5 39,233 S.F. 0.901 AC.

32,433 S.F.

SNOW STORAGE

0.745 AC. L9 <u>8214E.</u>

EASEMENT SEE
PLAT NOTE #23 C20

-

N89°21′24″E— — -

<u>√</u> — 196.17'— — — —

EASEMENT

20' UTILITY

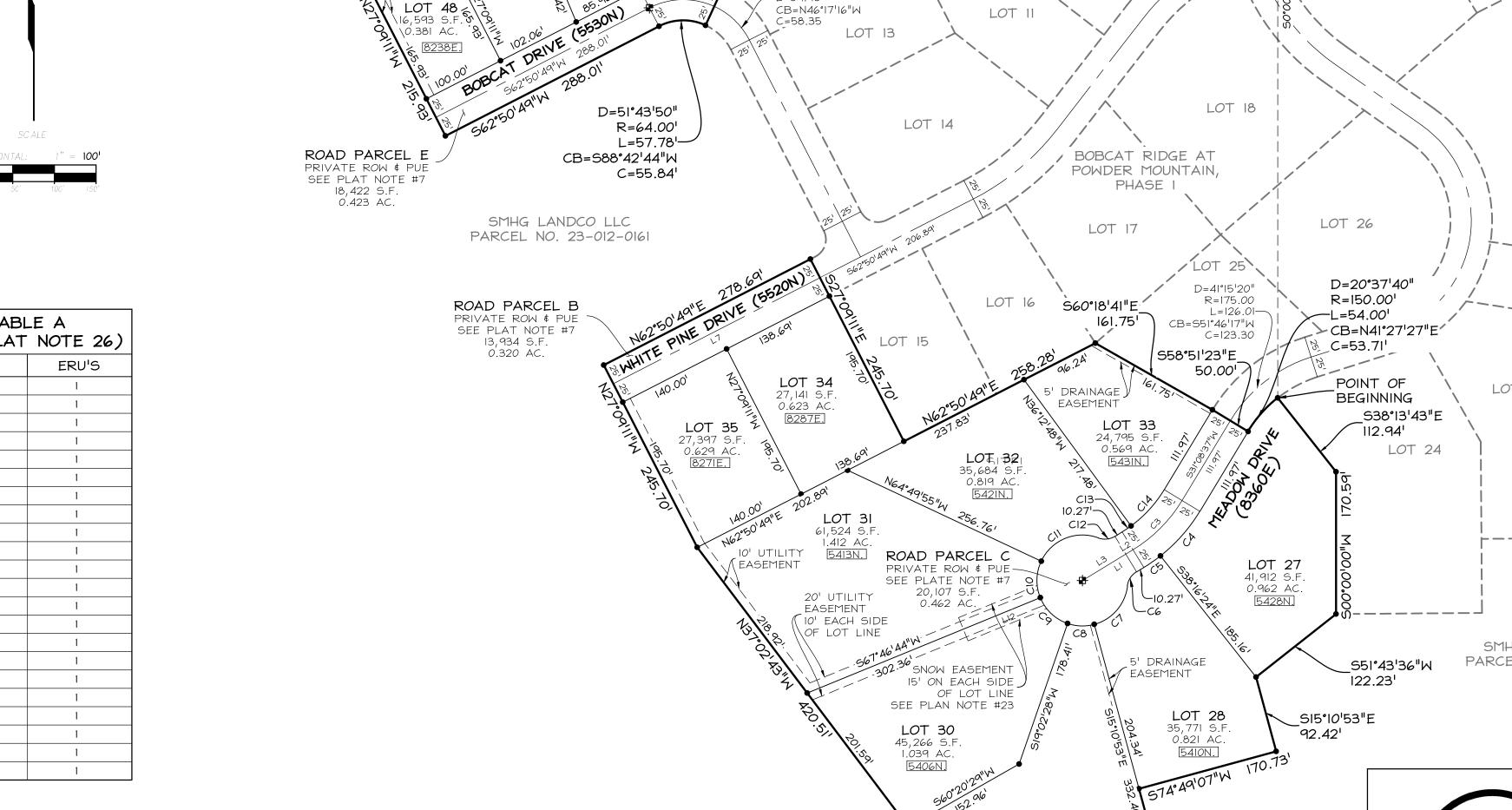
10' EACH SIDE OF LOT LINE

LOT 41 28,797 S.F. 0.661 AC. 8213E.

LOT 39

		TARCEL NO. 2	25-012-0101		
			S62*50'A0"W	LOT 25	/ / /
			B JE	D=4 ° 5'20" D=2	20°37'40" / /
		ROAD PARCEL I	B OF THE CONTROL OF T	LOT 16 S60°18'41"F R=175.00 R=	150.00
TABL		PRIVATE ROW & PU SEE PLAT NOTE #7 13,934 S.F. 0.320 AC.	7 7 12.501 E DRIV.	161.75' CB=S51°46'17"W)	=N41°27'27"E'
E PLAT	NOTE 26)	13,934 S.F.	NO PINE 1 38.		53.71'_
T NO.	ERU'S	0.520 AC.	SWITTE STEER	558°51'23"E 50.00'	LOT 22
27	1		2 DO 34 0 0	EL DDAINAGE V 6/2	DINT OF LOT 23
28	1		LOT 34 0.00' B LOT 34 0.00' 27,141 S.F. 0.623 AC.	TO EASEMENT STATE BE	EGINNING \
29	1		(a)	LOT 33 (35)	_538°13'43"E 12.94'
30	1		27,397 S.F. 2	LOT 33 24,795 S.F. A 30 25, 25, 25, 25, 25, 25, 25, 25, 25, 25,	LOT 24
31	1		LOT 35 ½ (0207E) 231.63 (231.6	4 (プピ)	
32	1		75,67 No. 0.8	543IN. 54	i !
33	1		302.80° 49/55"h	84 S.F. 9 AC. 12IN. 10.271-	ļ
34	1		140.00 LOT 31 61,524 5.F.	10.27 C12 C25 C12	ļ ļ
35	1		N62°50° 61,524 S.F. 1.412 AC.	6' CI 7	<u></u>
36	1		10' UTILITY 5413N. ROAD PARCEI		
37	1		PRIVATE ROW \$ SEE PLATE NOTE	PUE	į
38	1		20' UTILITY 20,107 S.F. 6ASEMENT 0.462 AC.	0.962 AC.	ļ.
39	1			7 C6 PM 1542011.	
40	1		OF LOT LINE	C8 C	
41	1		30, 1.46,44,10	\\\\\\\\\\\\\\\\\\\\\\\\\\\\\\\\\\\\\\	SMHG LANDCO LLC
42	1		302.36 SNOW EASEL	1ENT 5' DRAINAGE EASEMENT	551°43'36"W PARCEL NO. 23-012-0161
44	1		SEE PLAN NOTE	SIDE) / V	122.23 ¹
45	1		SEE PLAN NOTE	1 #23 / N SI5°10'5	
46	1		.5) LOT 30	/, O 35,771 S.F.	
47	'		45,266 S.F. 1.039 AC.	$\sqrt{6}$ $\sqrt{6}$ $\sqrt{6}$	Sheet 2
48	1		5406N]	m 170.73	
1.0	'		20,20,	5410N. 170.73'	RECOR
			560 152.06	5 1	STATE OF UTAH, COL
				SI5°10'53"E	RECORDED AND FILED
				LOT 29 66,883 S.F.	REQUEST OF:
			3	1.535 AC.	
			,	[E404N]	ENTRY NO:

5404N.



BOBCAT RIDGE AT POWDER

MOUNTAIN, PHASE 2

LOCATED IN ALL OF SECTION 8,

TOWNSHIP 7 NORTH, RANGE 2 EAST SALT LAKE BASÉ \$ MERIDIAN,

WEBER COUNTY, UTAH JUNE 2019

LOT 38

22,662 S.F. 0.520 AC. 8238E.

L_{27.72}'

LOT 42R

48,782 S.F. 1.120 AC.

8237E.

LOT 47 17,997 S.F. 0.413 AC. 12 8254E.

NORTH QUARTER CORNER SECTION 8,

EAST 611.39' (TIE)

LOT 4

LOT 7

BOBCAT RIDGE AT

POWDER MOUNTAIN,

PHASE I

LOT 3

LOT 8

LOT 9

LOT 1

LOT 20

LOT 21

B00K: __

FEE \$

WEBER COUNTY RECORDER

TALISMAN CIVIL CONSULTANTS

5217 SOUTH STATE STREET SUITE 200 MURRAY, UT 84107

SMHG LANDCO LLC

PARCEL NO. 23-012-0161

LOT 2

LOT 19

_S21°51'04"W-

133.74

ROAD PARCEL D

PRIVATE ROW & PUE SEE PLAT NOTE #7

28,157 S.F.

0.646 AC.

S01°46'37"W

50.001

LOT 12

D=38°16′10″ R=89.00

-L=59.45

S88°13'23"E 290.41'

588°13'23"E

TOWNSHIP 7 NORTH, RANGE 2 EAST

SALT LAKE BASE AND MERIDIAN,

FOUND 1944 GLO 4" BRASS CAP,

GOOD CONDITION

DETAIL "C"

POINT OF

BEGINNING

LOT 36

0.401 AC.

8276E.

LOT 44R

20,843 S.F 0.478 AC.

8291E.

132.001

128.141

828IE.

EAST 31.51' (TIE)

/ LOT 37

15,300 S.F. 9 0.351 AC.

ASPEN DRIVE (5560N) 158.51

8258E. (V)

LOT 43R

24,051 S.F. 0.552 AC.

8267E.

74.53' 55.63' 51.98' | 117.87' | S86°41'45"E 169.85'

6" ABOVE GROUND