### PLAT NOTES:

#### OWNER'S DEDICATION:

SMHG PHASE I LLC ("DECLARANT"), AS THE OWNER OF THE HEREIN DESCRIBED TRACT OF LAND, DOES HEREBY SET APART AND SUBDIVIDE THE SAME INTO LOTS AND PARCELS AS SHOWN HEREON, SUBJECT TO ALL OF THE RESTRICTIONS, RIGHTS AND LIMITATIONS SET FORTH IN THE PLAT NOTES, AND NAME SAID TRACT, TO BE KNOWN AS BOBCAT RIDGE, AND DOES HEREBY:

- OPEN SPACE. GRANT AND DEDICATE TO WEBER COUNTY A PERPETUAL OPEN SPACE RIGHT AND EASEMENT ON AND OVER THE OPEN SPACE PARCELS FOR THE LIMITED PURPOSE OF GUARANTEEING TO WEBER COUNTY THAT THE OPEN SPACE PARCELS REMAIN OPEN AND UNDEVELOPED EXCEPT FOR APPROVED RECREATIONAL, PARKING AND OPEN SPACE PURPOSES. THE FOREGOING SHALL NOT CONSTITUTE A DEDICATION OF THE OPEN SPACE PARCELS FOR PUBLIC USE, SUCH PARCELS BEING RESTRICTED TO USE BY THE ASSOCIATION MEMBERS AND THEIR GUESTS AND OTHERS AS SET FORTH IN THE NEIGHBORHOOD DECLARATION AND THE MASTER DECLARATION.
- PUBLIC UTILITY AND DRAINAGE EASEMENTS. GRANT AND DEDICATE TO WEBER COUNTY A PERPETUAL RIGHT AND EASEMENT OVER, UPON AND UNDER THE LANDS DESIGNATED HEREOF AS PUBLIC UTILITY, STORM WATER DETENTION PONDS AND DRAINAGE EASEMENTS, THE SAME TO BE USED FOR THE INSTALLATION MAINTENANCE AND OPERATION OF PUBLIC UTILITY SERVICE LINE, STORM DRAINAGE FACILITIES, OR FOR THE PERPETUAL PRESERVATION OF WATER CHANNELS IN THEIR NATURAL STATE WHICHEVER IS APPLICABLE AS MAY BE AUTHORIZED BY THE GOVERNING AUTHORITY, WITH NO BUILDINGS OR STRUCTURES BEING ERECTED WITHIN SUCH EASEMENTS.
- PRIVATE STREETS, ACCESS, RIGHT-OF-WAYS. DEDICATE AND RESERVE UNTO DECLARANT, ITS HEIRS, GRANTEES AND ASSIGNS, A RIGHT-OF-WAY TO BE USED IN COMMON WITH ALL OTHERS WITHIN SAID SUBDIVISION (AND THOSE ADJOINING SUBDIVISIONS) THAT MAY BE SUBDIVIDED BY THE UNDERSIGNED OWNER, ITS SUCCESSORS OR ASSIGNS) ON, OVER AND ACROSS ALL THOSE PORTIONS OF PARTS OF SAID TRACT OF LAND DESIGNATED ON SAID PLAT AS PRIVATE STREETS AND ACCESS TO THE INDIVIDUAL LOTS, TO BE MAINTAINED BY SUMMIT EDEN MOUNTAIN HOMES ASSOCIATIONS, INC. A UTAH NONPROFIT CORPORATION ("NEIGHBORHOOD ASSOCIATION") WHOSE MEMBERSHIP CONSISTS OF DECLARANT AND THE OWNERS OF THE LOT DEPICTED HEREON.

IN WITNESS WHEREOF, DECLARANT HAS EXECUTED THIS OWNER'S DEDICATION AS OF THE \_\_\_\_\_, DAY OF\_\_\_\_\_, 20\_\_\_\_.

SMHG PHASE I LLC, A DELAWARE LIMITED LIABILITY COMPANY.

BY: SMHG INVESTMENTS, LLC, A DELAWARE LIMITED LIABILITY COMPANY ITS: SOLE MEMBER

NAME: \_\_\_\_\_ TITLE: AUTHORIZED SIGNATORY

#### ACKNOWLEDGEMENT:

STATE OF UTAH \_\_\_\_\_\_ COUNTY OF\_\_\_\_\_\_, } S.S.

THE FOREGOING INSTRUMENT WAS ACKNOWLEDGED BEFORE ME THIS \_\_\_\_\_ DAY OF\_\_\_\_\_ 20\_\_\_\_, BY\_\_\_\_\_, THE AUTHORIZED SIGNATORY FOR SMHG INVESTMENTS LLC, THE SOLE MEMBER OF SMHG PHASE I LLC.

NOTARY PUBLIC

MY COMMISSION EXPIRES: \_\_\_\_\_

RESIDING IN: \_\_\_\_\_

#### OWNER

SMHG PHASE I, LLC 3632 N. WOLF CREEK DR. EDEN, UT 84310

#### WEBER COUNTY ATTORNEY I HEREBY CERTIFY I HAVE EXAMINED THE FINANCIAL GUARANTEE AND OTHER DOCUMENTS ASSOCIATED WITH THIS SUBDIVISION PLAT AND IN MY OPINION THEY CONFORM WITH THE COUNTY ORDINANCE APPLICABLE THERETO AND NOW IN FORCE AND AFFECT.

SIGNED THIS \_\_\_\_\_ DAY OF \_\_\_\_\_, 20 \_\_\_\_.

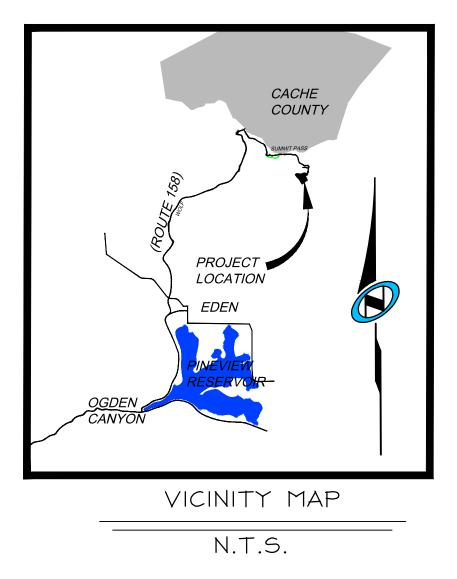
REVIEWED THIS PL HAVE BEEN SATISF COUNTY SURVEYOR EXECUTED THIS PL ASSOCIATED THERE SIGNED THIS

SIGNATURE

COUNTY SURVEYOR


# BOBCAT RIDGE PRELIMINARY PLAT

LOCATED IN ALL OF SECTION 8, TOWNSHIP 7 NORTH, RANGE 2 EAST SALT LAKE BASE & MERIDIAN, WEBER COUNTY, UTAH JUNE 2018



### LIEN HOLDER'S CONSENT:

PEAK STREET MANAGEMENT, LLC, A DELAWARE LIMITED LIABILITY COMPANY, AS ASSIGNEE AND CURRENT HOLDER/BENEFICIARY OF A SECURITY INTEREST AGAINST SOME OR ALL OF THE PROPERTY DESCRIBED IN THIS SUBDIVISION PLAT, WHICH INTEREST IS EVIDENCED BY THAT CERTAIN DEED OF TRUST RECORDED JUNE 24, 2014, AS ENTRY NO. 2691512 IN THE OFFICE OF THE WEBER COUNTY RECORDER, DOES HEREBY CONSENT TO THE RECORDING OF AND SUBORDINATE ITS INTEREST TO THIS SUBDIVISION PLAT. PEAK STREET MANAGEMENT, LLC, HEREBY REPRESENTS THAT IT IS THE PRESENT OWNER OF THE LIEN/INTEREST DESCRIBED HEREIN.



SWORN AND SUBSCRIBED TO BEFORE ME THIS \_\_\_\_\_ DAY OF \_\_\_\_\_, \_\_\_\_ 20\_\_\_\_, BY \_\_\_\_\_, THE\_\_\_\_\_, AND DULY AUTHORIZED

AGENT OF AIND FOR PEAK STREET MANAGEMENT, LLC.

WEBER COUNTY SURVEYOR	WEBER COUNTY ENGINEER	WEBER COUNTY PLANNING COMMISSION APPRO
THAT THE WEBER COUNTY SURVEYOR'S OFFICE HAS	I HEREBY CERTIFY THAT THE REQUIRED PUBLIC	THIS IS TO CERTIFY THAT THIS SUBDIVISION PLAT
AT AND ALL CONDITIONS FOR APPROVAL BY THIS OFFICE	IMPROVEMENT STANDARDS AND DRAWINGS FOR THIS	DULY APPROVED BY THE WEBER COUNTY PLANNIN
FIED. THE APPROVAL OF THIS PLAT BY THE WEBER	SUBDIVISION CONFORM WITH COUNTY STANDARDS AND THE	COMMISSION ON THIS DAY OF
ODES NOT RELIEVE THE LICENSED LAND SURVEYOR WHO	AMOUNT OF THE FINANCIAL GUARANTEE IS SUFFICIENT FOR	20
AT FROM THE RESPONSIBILITIES AND/OR LIABILITIES	THE INSTALLATION OF THESE IMPROVEMENTS.	
EWITH.	SIGNED THIS DAY OF, 20	
DAY <i>o</i> f, 20		
 )R	SIGNATURE	CHAIRMAN-WEBER COUNTY PLANNING COMMISSION

# SURVEYOR'S CERTIFICATE

I, NATHAN CHRISTENSEN, DO HEREBY CERTIFY THAT I AM A REGISTERED PROFESSIONAL LAND SURVEYOR AND HOLD A LICENSE IN THE STATE OF UTAH IN ACCORDANCE WITH TITLE 58, CHAPTER 22, PROFESSIONAL ENGINEERS AND PROFESSIONAL LAND SURVEYORS ACT, AND THAT I HAVE COMPLETED A SURVEY OF THE PROPERTY DESCRIBED ON THIS PLAT IN ACCORDANCE WITH SECTION 17-23-17 AND HAVE VERIFIED ALL MEASUREMENTS AND HAVE PLACED MONUMENTS AS REPRESENTED ON THIS PLAT, IN ACCORDANCE WITH STATE CODE AND COUNTY ORDINANCE WCO 106-1-8(C)(2), AND THAT THIS PLAT, BOBCAT RIDGE, IN WEBER COUNTY, UTAH, HAS BEEN DRAWN CORRECTLY TO THE DESIGNATED SCALE AND IS A TRUE AND CORRECT REPRESENTATION OF THE HEREON DESCRIBED LANDS, BASED UPON DATA COMPILED FROM RECORDS IN THE WEBER COUNTY RECORDER'S OFFICE AND FROM SAID SURVEY MADE ON THE GROUND. I FURTHER CERTIFY THAT THE REQUIREMENTS OF APPLICABLE STATUTES AND ORDINANCES OF WEBER COUNTY CONCERNING ZONING REQUIREMENTS REGARDING LOT MEASUREMENTS HAVE BEEN COMPLIED WITH.

NATHAN CHRISTENSEN PROFESSIONAL LAND SURVEYOR UTAH CERTIFICATE NO. 10175991

# LEGAL DESCRIPTION

BEGINNING AT A POINT AT THE SOUTHWEST CORNER OF THE SUMMIT PASS ROAD EXTENSION, AS RECORDED IN THE OFFICE OF THE WEBER COUNTY RECORDER AT ENTRY NO. 2672934, BOOK 75, PAGE 13-27, SAID POINT ALSO BEING SOUTH 1565.51 FEET AND EAST 1307.63 FEET, FROM THE NORTH QUARTER CORNER OF SECTION 8, TOWNSHIP 7 NORTH, RANGE 2 EAST, SALT LAKE BASE AND MERIDIAN (BASIS OF BEARINGS FOR THIS DESCRIPTION IS NORTH 89°55'51" WEST ALONG THE LINE BETWEEN THE NORTHWEST CORNER OF SECTION 6, TOWNSHIP 7 NORTH, RANGE 2 EAST, SALT LAKE BASE AND MERIDIAN AND THE MONUMENT AT THE INTERSECTION OF THE WEBER/CACHE COUNTY LINE, TIE FROM THE NORTHWEST CORNER OF SECTION 6 TO THE NORTH QUARTER CORNER OF SECTION & IS SOUTH 53°43'38" EAST 9312.68 FEET); THENCE S88°52'06"E 66.00 FEET ALONG THE SOUTHERN EXTENSION OF SAID SUMMIT PASS; THENCE SOI"07'54"W 0.18 FEET; THENCE ALONG A CURVE TO THE RIGHT HAVING A RADIUS OF 333.00 FEET, THROUGH A CENTRAL ANGLE OF 29"59"52" (CHORD BARING AND DISTANCE OF SI6°07'50"W 172.36 FEET) FOR AN ARC DISTANCE OF 174.35 FEET; THENCE S31°07'46"W 295.39 FEET; THENCE ALONG A CURVE TO THE LEFT HAVING A RADIUS OF 217.00 FEET, THROUGH A CENTRAL ANGLE OF 34°42'25" (CHORD BEARING AND DISTANCE OF SI3°46'34"W 129.45 FEET) FOR AN ARC DISTANCE OF 131.45 FEET; THENCE SO3"34'39"E 0.09 FEET; THENCE ALONG A CURVE TO THE LEFT HAVING A RADIUS OF 23.00 FEET, THROUGH A CENTRAL ANGLE OF 80°44'23" (CHORD BEARING AND DISTANCE OF S43°56'50"E 29.80 FEET) FOR AN ARC DISTANCE OF 32.41 FEET; THENCE S05°40'58"W 50.00 FEET; THENCE ALONG A NON-TANGENT CURVE TO THE LEFT HAVING A RADIUS OF 275.00 FEET, THROUGH A CENTRAL ANGLE OF 32°30'53" (CHORD BEARING AND DISTANCE OF S79°25'32"W 153.97 FEET) FOR AN ARC DISTANCE OF 156.06 FEET; THENCE S63°10'06"W 117.41 FEET; THENCE \$26'49'54"E 404.82 FEET; THENCE \$08'46'21"W 141.29 FEET; THENCE N81'13'39"W 196.64 FEET; THENCE ALONG A NON-TANGENT CURVE TO THE RIGHT HAVING A RADIUS OF 165.00 FEET, THROUGH A CENTRAL ANGLE OF 17°25'46" (CHORD BEARING AND DISTANCE OF S08°46'21"W 50.00 FEET) FOR AN ARC DISTANCE OF 50.19 FEET; THENCE \$81°13'39"E 305.90 FEET; THENCE \$00°25'18"E 233.08 FEET; THENCE \$89°34'42"W 175.00 FEET; THENCE S00°25'18"E 50.00 FEET; THENCE S89°34'42"W 134.67 FEET; THENCE S00°25'18"E 88.90 FEET; THENCE S89°34'42"W 175.16 FEET; THENCE S51°43'36W 122.23 FEET; THENCE S15°10'53"E 92.42 FEET; THENCE S74°49'07"W 170.73 FEET; THENCE SI5'10'53"E 128.06 FEET; THENCE S60'20'29"W 231.22 FEET; THENCE N29'39'31"W 220.89 FEET; THENCE N37°02'43"W 420.51 FEET; THENCE N27°09'11"W 245.70 FEET; THENCE N62°50'49"E 285.47 FEET; THENCE ALONG A CURVE TO THE LEFT HAVING A RADIUS OF 23.00 FEET, THROUGH A CENTRAL ANGLE OF 90°00'00" (CHORD BEARING AND DISTANCE OF NI7'50'49"E 32.53 FEET) FOR AN ARC DISTANCE OF 36.13 FEET; THENCE N27'09'11"W 244.50 FEET; THENCE ALONG A CURVE TO THE LEFT HAVING A RADIUS OF 64.00 FEET, THROUGH A CENTRAL ANGLE OF 90°00'00" (CHORD BEARING AND DISTANCE OF N72°09'11"W 90.51 FEET) FOR AN ARC DISTANCE OF 100.53 FEET; THENCE S62°50'49"W 288.01 FEET; THENCE N27°09'11"W 215.93 FEET; THENCE N41°39'19"W 275.80 FEET; THENCE N25°04'25"W 164.74 FEET; THENCE N54°31'54"E 296.47 FEET; THENCE S82°09'52"E 534.14 FEET; THENCE N81°35'57"E 387.51 FEET; THENCE N62°15'56"E 116.40 FEET; THENCE S32°53'48"E 129.94 FEET; THENCE S20°07'41"W 67.50 FEET; THENCE ALONG A NON-TANGENT CURVE TO THE RIGHT HAVING A RADIUS OF 105.00 FEET, THROUGH A CENTRAL ANGLE OF 43°02'25" (CHORD BEARING AND DISTANCE OF S48°21'07"E 77.03 FEET) FOR AN ARC DISTANCE OF 78.88 FEET; THENCE N63°10'06"E 227.56 FEET; THENCE S26°49'54"E 223.11 FEET; THENCE N63°10'06"E 64.39 FEET; THENCE ALONG A CURVE TO THE RIGHT HAVING A RADIUS OF 325.00 FEET, THROUGH A CENTRAL ANGLE OF 13°59'39" (CHORD BEARING AND DISTANCE OF N70°09'55"E 79.18 FEET) FOR AN ARC DISTANCE OF 79.38 FEET; THENCE ALONG A CURVE TO THE LEFT HAVING A RADIUS OF 23.00 FEET, THROUGH A CENTRAL ANGLE OF 80°44'23" (CHORD BEARING AND DISTANCE OF N36°47'33"E 29.80 FEET) FOR AN ARC DISTANCE OF 32.41 FEET; THENCE N03°34'39"W 0.09 FEET; THENCE ALONG A CURVE TO THE RIGHT HAVING A RADIUS OF 283.00 FEET, THROUGH A CENTRAL ANGLE OF 34°42'25" (CHORD BEARING AND DISTANCE OF NI3°46'34"E 168.82 FEET) FOR AN ARC DISTANCE OF 171.43 FEET; THENCE N31°07'46"E 295.39 FEET; THENCE ALONG A CURVE TO THE LEFT HAVING A RADIUS OF 267.00 FEET, THROUGH A CENTRAL ANGLE OF 29°59'52" (CHORD BEARING AND DISTANCE OF NI6°07'50"E 138.20 FEET) FOR AN ARC DISTANCE OF 139.79 FEET; THENCE NOI\*07'54"W 0.18 FEET TO THE POINT OF BEGINNING

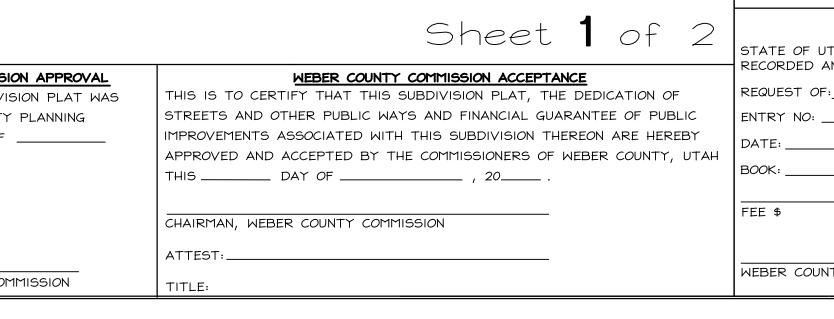
CONTAINING: 1,845,604 S.F. OR 42.369 ACRES

#### SURVEYOR'S NARRATIVE:

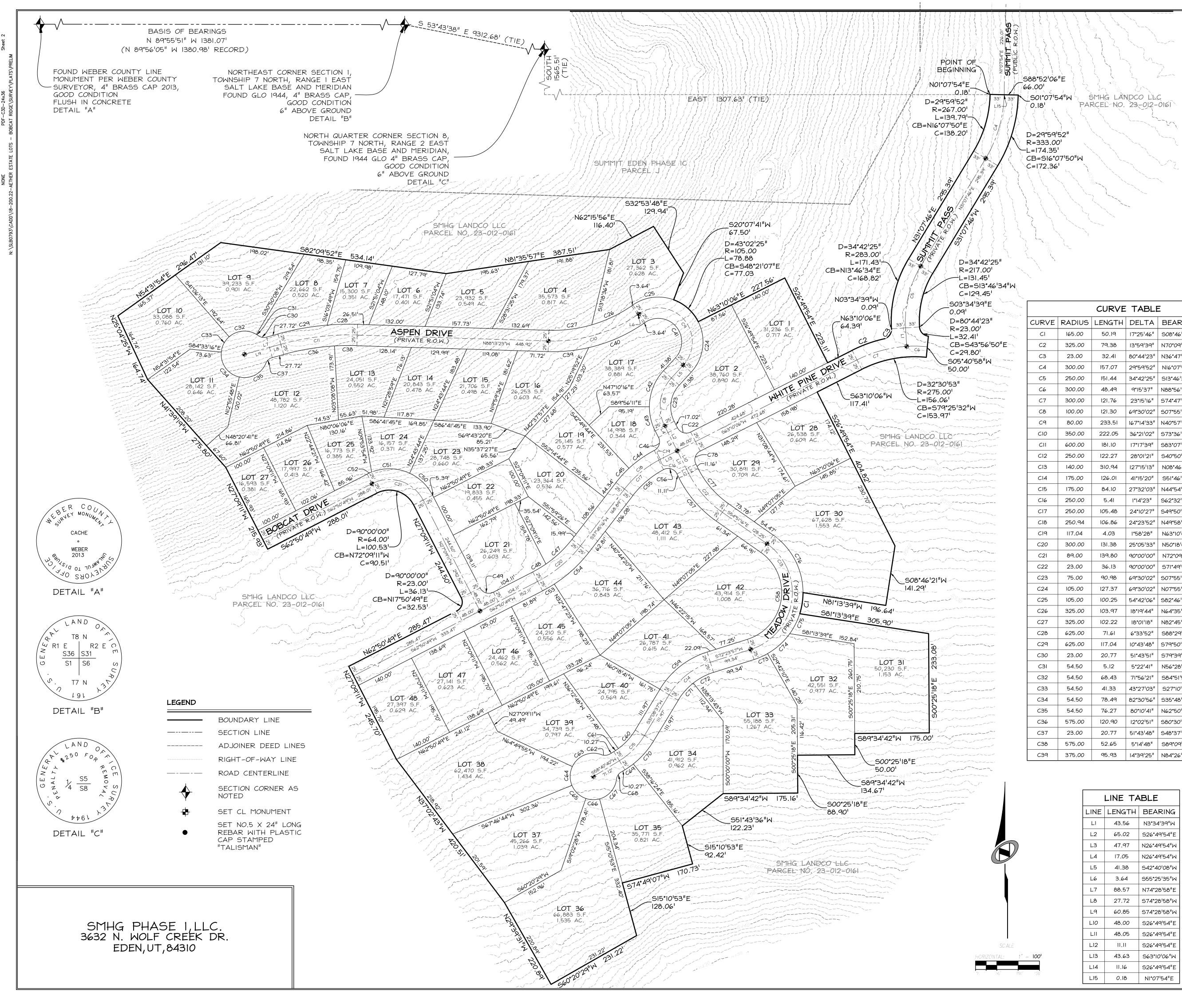
I. THE PURPOSE FOR THIS SURVEY AND PLAT IS TO SUBDIVIDE THE AFORESAID TRACT OF LAND INTO LOTS, STREETS, PARCELS AND EASEMENTS AS SHOWN HEREON AND AS DIRECTED BY THE CLIENT.

2. THE BASIS-OF-BEARING FOR THIS PLAT IS N 89"55" W ALONG THE NORTH SECTION LINE BETWEEN THE NORTHEAST CORNER OF SECTION I, T.7N., R.IE., S.L.B. \$M., AND A FOUND WEBER COUNTY MONUMENT AT THE INTERSECTION OF THE WEBER/CACHE COUNTY LINE AND SAID SECTION SECTION LINE. (THIS BEARING DIFFERS FROM THE WEBER COUNTY SURVEYOR'S BEARING BY 00°00'14" AS SHOWN ON THE COUNTY LINE DECLARATION RECORD PLAT BOOK 74, PAGE 64.)

3. ALL BOUNDARY LINES, LOT LINES, AND RIGHT-OF-WAY LINES ARE DETERMINED BY CLIENT, AND SHOWN HEREON.



CIVIL CONSULTANTS 5217 SOUTH STATE STREET SUITE 200 MURRAY, UT 84107 801,743,1300
RECORDED #
STATE OF UTAH, COUNTY OF WEBER, RECORDED AND FILED AT THE
REQUEST OF:
ENTRY NO:
DATE:TIME:
BOOK:PAGE:
=EE \$
NEBER COUNTY RECORDER



# BOBCAT RIDGE PRELIMINARY PLAT

LOCATED IN ALL OF SECTION 8, TOWNSHIP 7 NORTH, RANGE 2 EAST SALT LAKE BASÉ & MERIDIAN, WEBER COUNTY, UTAH JUNE 2018

		CURVE	TABLE	Ē	
CURVE	RADIUS	LENGTH	DELTA	BEARING	CHORD
CI	165.00	50.19	17°25'46"	508°46'21"W	50.00
C2	325.00	79.38	13°59'39"	N70°09'55"E	79.18
СЗ	23.00	32.41	80°44'23"	N36°47'33"E	29.80
C4	300.00	157.07	29°59'52"	N16°07'50"E	155.28
C5	250.00	151.44	34°42'25"	S13°46'34"W	149.13
C6	300.00	48.49	9°15'37"	N88°56'50"W	48.43
С7	300.00	121.76	23°15'16"	S74°47'43"W	120.93
C8	100.00	121.30	69°30'02"	S07°55'07"W	114.00
C9	80.00	233.51	167°14'33"	N40°57'09"W	159.01
C10	350.00	222.05	36°21'02"	S73°36'06"₩	218.35
CII	600.00	181.10	17°17'39"	583°07'47"W	180.42
C12	250.00	122.27	28°01'21"	S40°50'35"E	121.06
CI3	140.00	310.94	127°15'13"	N08°46'21"E	250.86
C14	175.00	126.01	41°15'20"	S51°46'17"W	123.30
C15	175.00	84.10	27°32'03"	N44°54'39"E	83.29
C16	250.00	5.41	I°14'23"	562°32'54"W	5.41
C17	250.00	105.48	24°10'27"	549°50'29"W	104.70
CI8	250.94	106.86	24°23'52"	N49°58'55"E	106.05
CI9	117.04	4.03	I°58'28"	N63°10'06"E	4.03
C20	300.00	131.38	25°05'33"	N50°18'02"E	130.34
C21	89.00	139.80	90°00'00"	N72°09'11"W	125.87
C22	23.00	36.13	90°00'00"	S71°49'54"E	32.53
C23	75.00	90.98	69°30'02"	S07°55'07"₩	85.50
C24	105.00	127.37	69°30'02"	N07°55'07"E	119.70
C25	105.00	100.25	54°42'06"	582°46'38"W	96.48
C26	325.00	103.97	18°19'44"	N64°35'27"E	103.53
C27	325.00	102.22	18°01'18"	N82°45'58"E	101.80
C28	625.00	71.61	6°33'52"	588°29'41"W	71.57
C29	625.00	117.04	10°43'48"	S79°50'52"W	116.87
C30	23.00	20.77	51°43'51"	579°39'06"E	20.07
C31	54.50	5.12	5°22'41"	N56°28'31"W	5.11
C32	54.50	68.43	71°56'21"	S84°51'57"W	64.02
C33	54.50	41.33	43°27'03"	527°10'16"W	40.35
C34	54.50	78.49	82°30'56"	S35°48'44"E	71.88
C35	54.50	76.27	80°10'41"	N62°50'27"E	70.19
C36	575.00	120.90	12°02'51"	580°30'23"W	120.68
C37	23.00	20.77	51°43'48"	548°37'00"W	20.07
C38	575.00	52.65	5°14'48"	589°09'13"W	52.64
C39	375.00	95.93	14°39'25"	N84°26'55"E	95.67

CURVE TABLE					
CURVE	RADIUS	LENGTH	DELTA	BEARING	CHORD
C40	375.00	141.99	21°41'38"	N66°16'24"E	141.14
C41	55.00	160.54	167°14'33"	N40°57'09"W	109.32
C42	125.00	92.95	42°36'18"	521°21'58"W	90.82
C43	125.00	58.68	26°53'44"	513°23'03"E	58.14
C44	275.00	72.75	15°09'25"	S54°44'58"W	72.54
C45	275.00	45.20	9°25'00"	542°27'46"W	45.15
C46	23.00	35.79	89°09'35"	NI7°44'53"E	32.29
C47	275.00	84.65	17°38'12"	N46°34'22"E	84.32
C48	275.00	35.79	7°27'22"	N59°07'08"E	35.76
C49	23.00	36.13	90°00'00"	S72°09'11"E	32.53
C50	114.00	76.01	38°12'11"	N46°15'16"W	74.61
C51	114.00	91.61	46°02'34"	N88°22'39"W	89.16
C52	114.00	11.45	5°45'15"	S65°43'27"W	11.44
C53	325.00	31.97	5°38'12"	N60°01'43"E	31.96
C54	325.00	110.36	19°27'21"	N47°28'56"E	109.83
C55	225.00	94.93	24°10'27"	549°50'29"W	94.23
C56	23.00	36.63	91°14'23"	N72°27'06"W	32.88
C57	275.00	134.50	28°01'21"	S40°50'35"E	133.16
C58	115.00	255.41	127°15'13"	N08°46'21"E	206.06
C59	200.00	144.01	41°15'20"	S51°46'17"W	140.92
C60	150.00	59.28	22°38'34"	N42°27'55"E	58.89
C61	150.00	12.81	4°53'28"	N56°13'56"E	12.80
C62	23.00	20.77	51°43'52"	N84°32'36"E	20.07
C63	54.50	81.08	85°14'27"	567°47'18"W	73.81
C64	54.50	45.08	47°23'21"	501°28'25"W	43.80
C65	54.50	46.36	48°44'16"	S46°35'24"E	44.97
C66	54.50	32.55	34°13'20"	S88°04'12"E	32.07
C67	54.50	64.56	67°52'19"	N40°52'58"E	60.85
C68	23.00	20.77	5I°43'5I"	532°48'44"W	20.07
C69	200.00	24.26	6°57'04"	N55°12'08"E	24.25
C70	200.00	71.85	20 <b>°</b> 34'59"	N41°26'07"E	71.46
C71	150.00	54.00	20 <b>°</b> 37'40"	S41°27'27"W	53.71
C72	150.00	54.00	20°37'40"	S62°05'07"W	53.71
C73	165.00	34.85	12°06'07"	N66°20'54"E	34.79
C74	165.00	70.52	24°29'21"	N48°03'10"E	69.99
C75	165.00	52.76	18°19'15"	N26°38'52"E	52.54
C76	165.00	158.14	54°54'43"	N27°23'54"W	152.15
C77	225.00	110.04	28°01'21"	S40°50'35"E	108.95
C78	23.00	36.13	90°00'00"	S18°10'06"W	32.53

54510		
6°49'54"E		
6°49'54"W		Sheet 2 of 2
6°49'54"W		
2°40'08"W		RECORDED #
5°25'35"W		STATE OF UTAH, COUNTY OF WEBER, RECORDED AND FILED AT THE
4°28'58"E		REQUEST OF:
4°28'58"W		ENTRY NO:
4°28'58"W		DATE:TIME:
6°49'54"E		
6°49'54"E		BOOK:PAGE:
6°49'54"E	TALISMAN	FEE \$
3°10'06"W	CIVIL CONSULTANTS	
6°49'54"E	5217 SOUTH STATE STREET SUITE 200	
°07'54"E	MURRAY, UT 84107 801.743.1300	WEBER COUNTY RECORDER