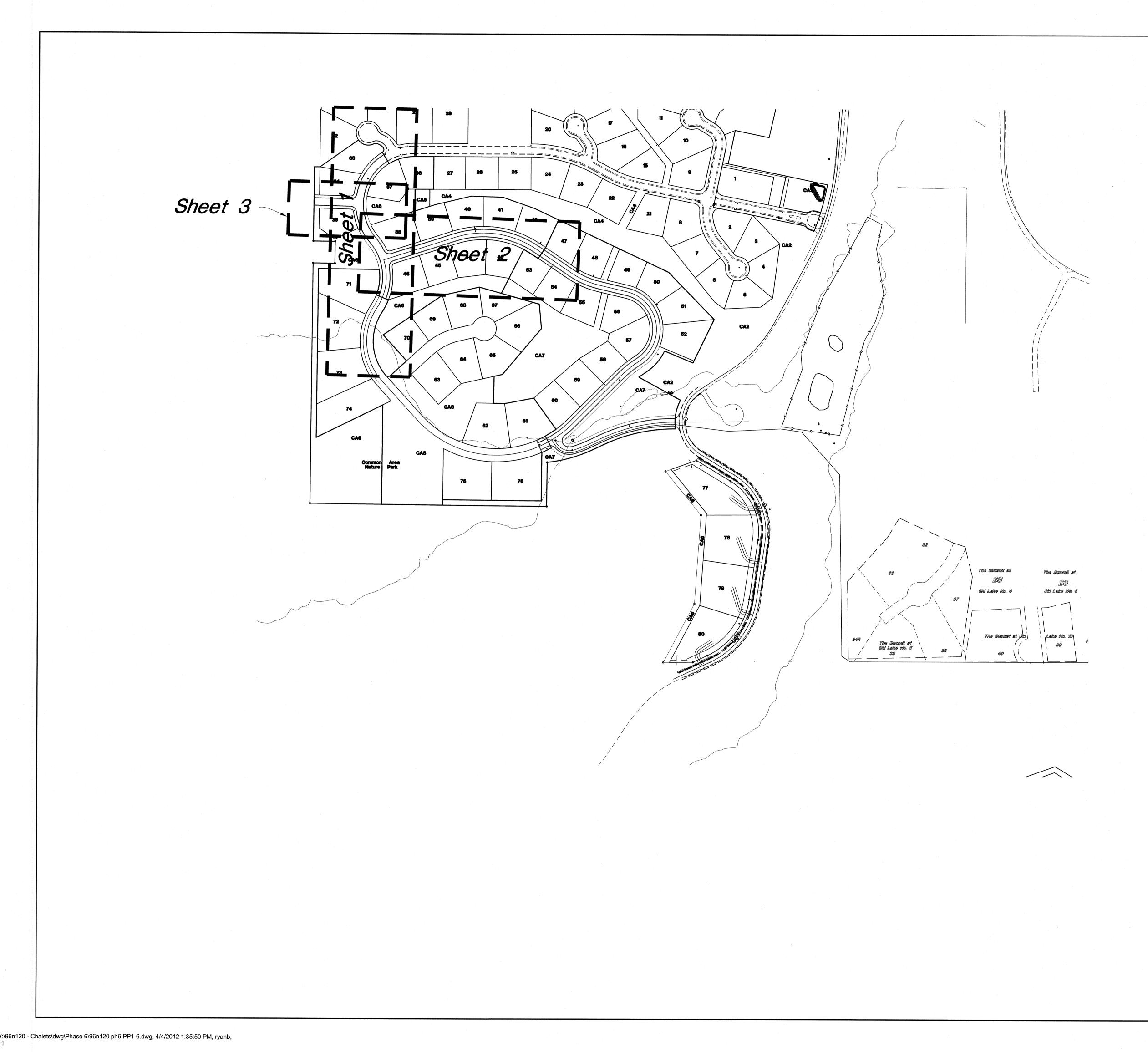
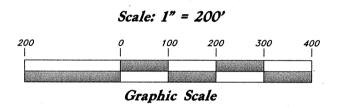



corner of T6N, R1E, Survey, Found ty 3 1/2" Monument, tion, 0.1' below ed 1991	SURVEYOR'S CERTIFICATE I, Mark E. Babbitt, do hereby certify that I am a Registered F the State of Utah, and that I hold Certificate No. 166484 in accord 22, Professional Engineers and Land Surveyors Licensing Act. I also Chalets at Ski Lake Phase 6, A Cluster Subdivision in Weber County, drawn to the designated scale and is a true and correct representar description of lands included in said subdivision, based on data com Weber County Recorder's Office, and of a survey made on the ground Section 17–23–17. Monumented Lot corners have been set as shown I also certify that all the lots within The Chalets at Ski Lake PH meet the frontage and area requirements of the Weber County Zonir Signed this M day of MM <u>166484</u> License No. <u>NNDS42</u> <u>Hark E. Babb</u> Mark E. Babb Mark E. Babb <i>Mark E. Babb</i> <i>Mark E. B</i>	ance with Title 58 Chapter do hereby certify that The Utah has been correctly tion of the following applied from records in the ad in accordance with o on this drawing. hase 5, A Cluster Subdivision ag Ordinance. bitt do hereby set apart and name this tract The Chalets to public use all those one to be used as public (ners Association, all those is to be used for nit) Owners Association d dedicate to Weber County on Areas to guarantee to except for approved dedicate a perpetual right public utility, storm water at, the same to be used for nes, storm drainage channels in their natural thority with no buildings or	
	Dedicate, grant and convey to Weber County, Utah, or its design	nee, all those parts or	
	portions of said tract of land designated as parks the same to be Signed this day of , 2012.	usea as public open space.	
	ి Valley Enterprise Investment Compo	any, LLC. s	
	Ray Bowden – President	_	
	nay borraon Tresideni		
	State of County of {ss		
	County of \$ ^{ss} On the day of , 2012, personally appeared before me, Ray Bowden who being by me duly sworn did say that he is President of Valley Enterprise Investment Company, LLC. and that said instrument was signed in behalf of said Corporation by a resolution of its Board of Directors and Ray Bowden acknowledged to me that said Corporation executed the same.		
	Residing at: A Notary PL	ublic commissioned in Utah	
	Commission Expires:	Print Name	
	BOUNDARY DESCRIPTION		
Salt L E in Wei bound bound runnin ninete along Chord the rig 19.76 right 26.40 (Centr 60.00 (Centr 89.06 99.90 143.28 South 30.75 47.80 South 173.40 South Sou	part of the Northeast Quarter of Section 23, Township 6 North, Rang ake Base and Meridian, U.S. Survey: Beginning at the Southwest corner of Lot 32 of The Chalets at Ski La, ber County, which point is 1660.65 feet North 89*38'27" West along f lary corner of said Chalets at Ski Lake Phase 5, and 400.95 feet Sou (ary line of said Chalets at Ski Lake Phase 5, from the Northeast Col g thence along the Southerly boundary lines of The Chalets at Ski La en (19) courses: South 89*11'37" East 25.00 feet, North 55*02'59" Ed a 55.00 foot radius curve to the left a distance of 77.07 (Central - bears South 75*05'34" East 70.92 feet), Northeasterly along the arc offt a distance of 20.32 feet (Central Angle is 46*34'02" and Long Ch feet), South 88*40'05" East 2.57 feet, Southeasterly along the arc of a distance of 26.62 feet (Central Angle is 25*25'01" and Long Chord feet), Southwesterly along the arc of a 15.00 foot radius curve to th al Angle is 101*48'29" and Long Chord bears South 7*39'12" West 2. feet, Northeasterly along the arc of a 220.00 foot radius curve to th feet, South 0*21'33" West 150.00 feet, North 89*38'27" West 85.80 f feet, North 2*32'51" East 98.72 feet, North 89*38'27" West 85.80 f feet, North 72*32'51" East 154.99 feet, South 64*35'30" East 120.81 25*24'30" West 137.44 feet; thence South 34*01'19" West 60.00 feet; feet; thence Northwesterly along the arc of a 405.00 foot radius cur feet (Central Angle is 6*45'47" and Long Chord bears North 59*21'3. 27*15'33" West 225.07 feet; thence North 74*05'42" west 104.85 fee 0 feet; thence Northwesterly along the arc of a 405.00 foot radius cur feet (Central Angle is 74*31'28" and Long Chord bears North 59*21'3. 27*15'33" West 225.07 feet; thence North 74*05'42" west 104.85 fee 0 feet; thence Northwesterly along the arc of a 240.00 foot radius cur feet (Central Angle is 74*31'28" and Long Chord bears North 59*21'3. 27 feet (Central Angle is 30*11'12" and Long Chord bears North 59*21'3. 27 feet (Central Angle is 70*11'12" and Long Chord bears North 6*71'1 9*12'21" a	ke Phase 5 a Cluster Subdivision the Section line to the Northwest ath 0°48'23" West along the West over of said Section 23; and the Phases 4 and 5 the following ast 215.87 feet, Southeasterly Angle is 80°17'07" and Long of a 25.00 foot radius curve to hord bears North 88°02'54" East a 60.00 foot radius curve to the bears South 55°57'36" East the right a distance of 26.65 feet 3.28 feet), South 31°26'33" East feet, South 0°21'33" West feet, South 0°21'33" West feet, South 0°21'33" West feet, South 87°44'56" East 6 feet; thence thence North 55°58'40" West ve to the right a distance of 4" West 47.78 feet); thence t; thence South 77°30'13" West 20" East 160.25 feet; thence 15.00 foot radius curve to the bears North 86°16'38" West rve to the right a distance of 3" West 290.62 feet); thence istance of 61.82 feet (Central conthe left a distance of 5" East 117.18 feet); thence to the left a distance of 5" East 117.18 feet); thence to the left a distance of 5" East 117.18 feet); thence to the left a distance of 5" East 117.18 feet); thence North 64°08'42" East lord Investment Company parcel; e East Boundary line of Wadman " East 1096.34 feet to the South eview Water Company parcel the 3" East 100.00 feet, and vestments LLC parcel; thence	
ion	Contains 675,733 sq. ft. or 15.513 acres.		
PTANCE dedication rantee of a, thereon ioners of , 2012.	WEBER COUNTY SURVEYOR I hereby certify that the Weber County Surveyor's Office has reviewed this plat for mathematical correctness, section corner data, and for harmony with the lines and monuments on record in the County offices. The approval of this plat by the Weber County Surveyor does not relieve the Licensed Land Surveyor who executed this plat from the responsibilities and/or liabilities associated therewith. Signed this day of , 2012.	WEBER COUNTY RECORDER ENTRY NOFEE PAID FILED FOR RECORD AND RECORDED, AT IN BOOKOF OFFICIAL RECORDS, PAGE RECORDED FOR WEBER COUNTY RECORDER	
Commission	Signature	BY:	
		DEPUTY	
		96N120 PH 6 SUBDIVISION PLAT	

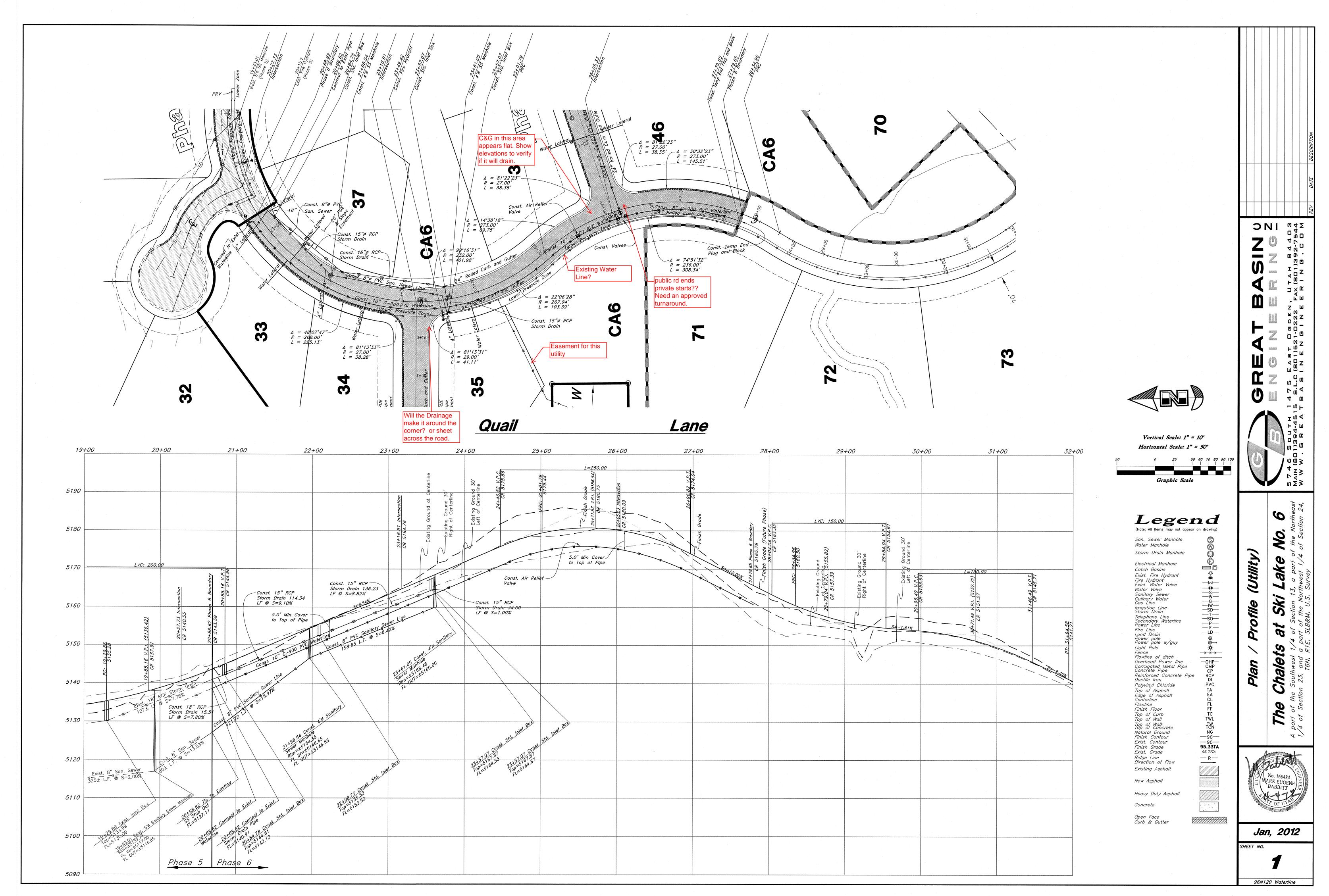




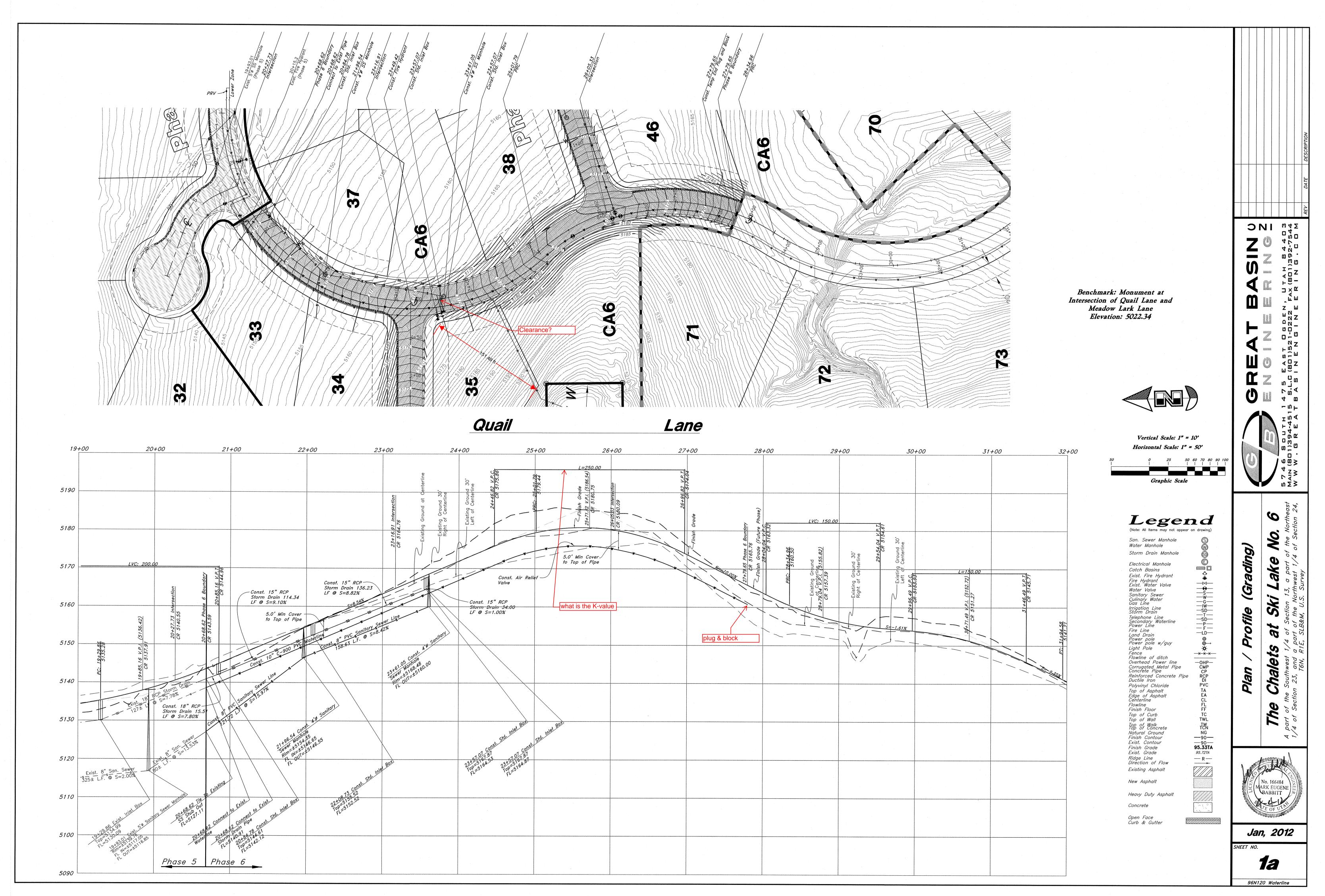


(Note: All Items may not app	nd.
San. Sewer Manhole Water Manhole	
Storm Drain Manhole	
Electrical Manhole	Ē
Catch Basins	
Exist. Fire Hydrant Fire Hydrant	\$
Exist. Water Valve Water Valve	
Sanitary Sewer	——Š—— ——W——
Culinary Water Gas Line	G IW
Irrigation Line Storm Drain	SD
Telephone Line Secondary Waterline	—
Power Line Fire Line	
Land Drain	—LD—
Power pole Power pole w/guy	Ğ-→
Light Pole Fence	
Flowline of ditch Overhead Power line	
Corrugated Metal Pipe Concrete Pipe	CMP CP
Reinforced Concrete Pl Ductile Iron	
Polyvinyl Chloride	PVC
Top of Asphalt Edge of Asphalt	TA EA
Centerline Flowline	CL FL
Finish Floor	FF
Top of Curb Top of Wall	TC TWL
Top of Walk Top of Concrete	TCN
Natural Ground Finish Contour	NG 90
Exist. Contour	90 95.33TA
Finish Grade Exist. Grade	95.72TA
Ridge Line Direction of Flow	— R —
Existing Asphalt	
New Asphalt	
Heavy Duty Asphalt	
Concrete	
Open Face Curb & Gutter	
CUID & GULLEI	

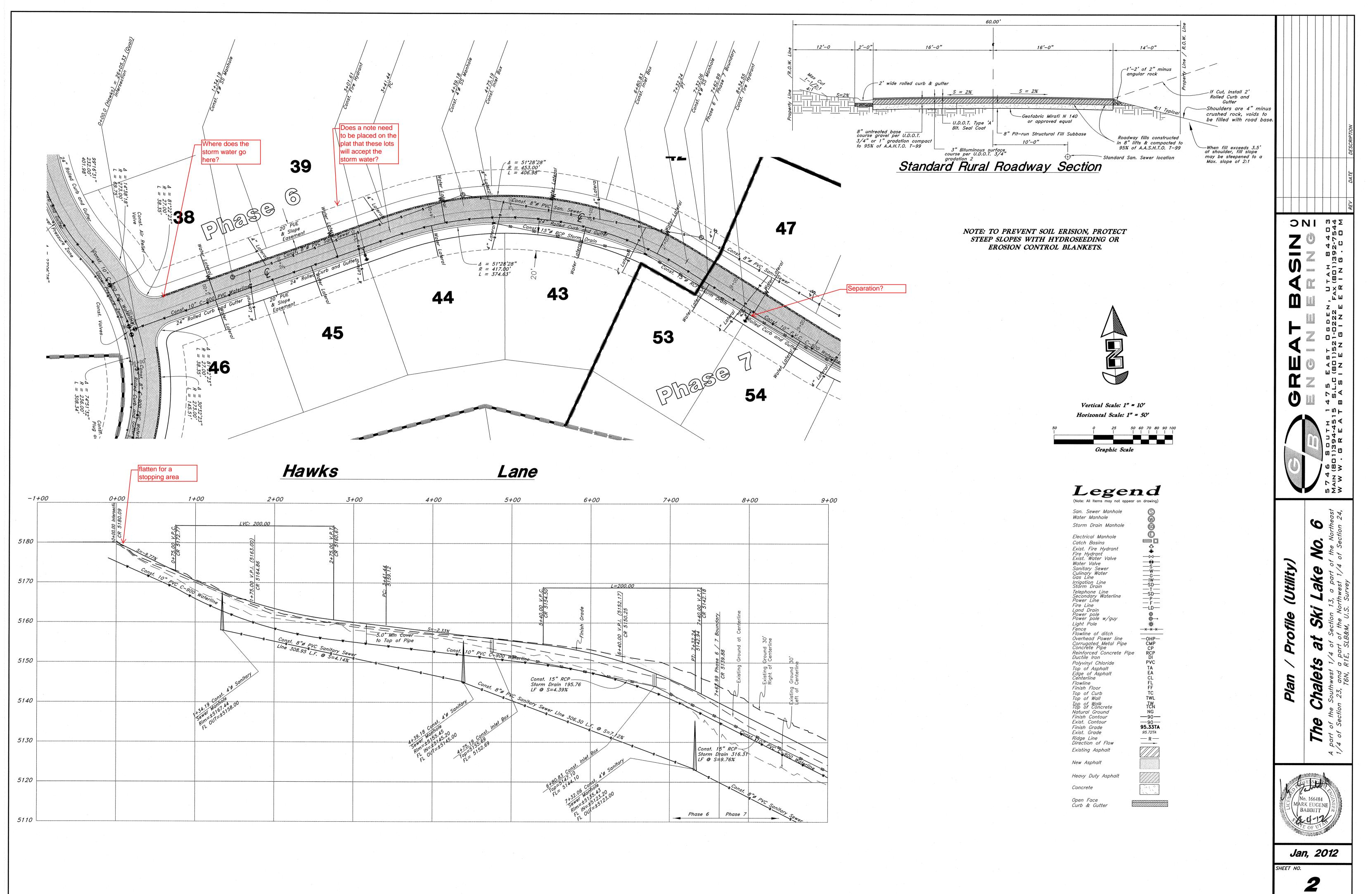




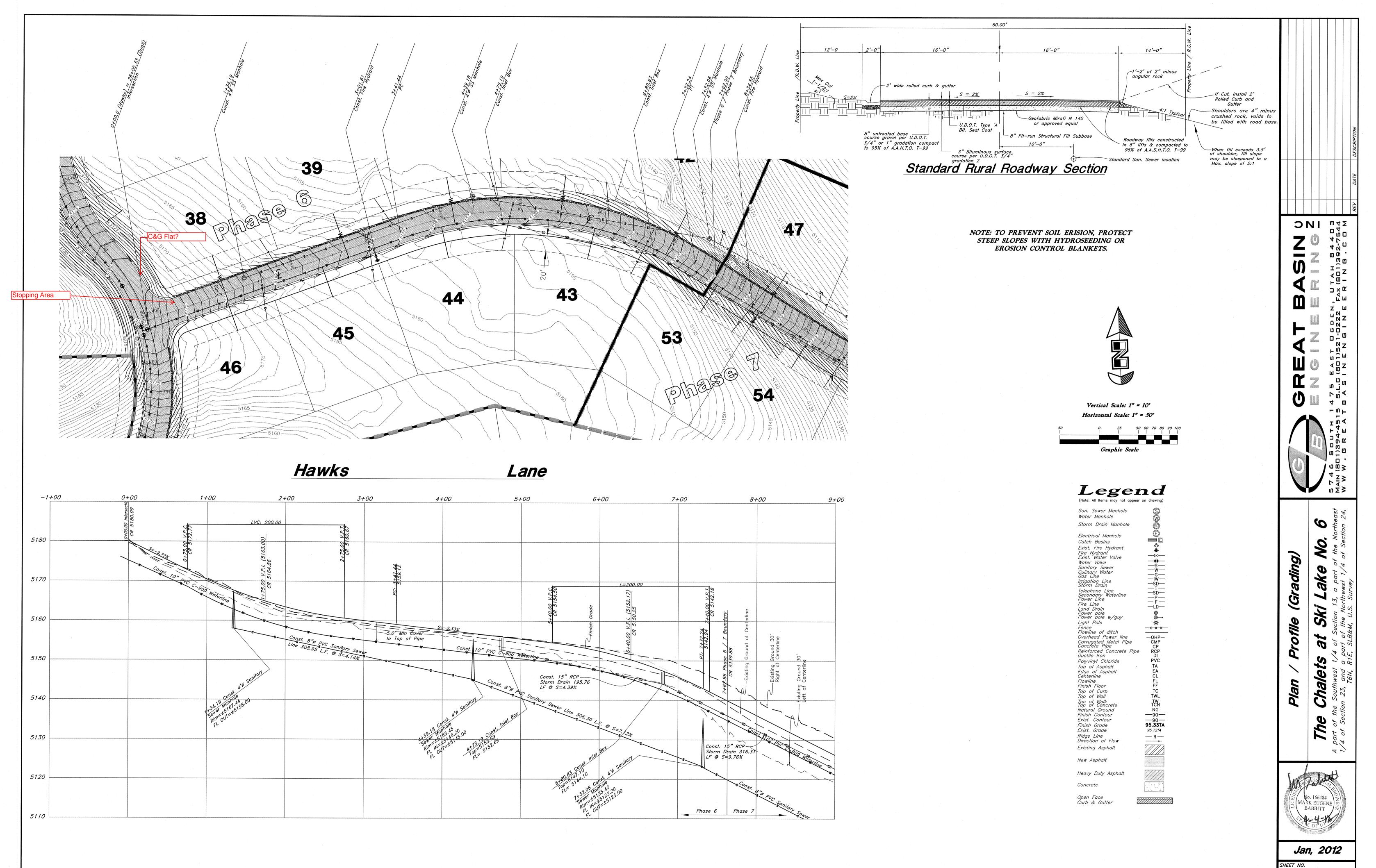
V:\96n120 - Chalets\dwg\Phase 6\96n120 ph6 PP1-6.dwg, 4/4/2012 1:36:40 PM, ryanb,



V:\96n120 - Chalets\dwg\Phase 6\96n120 ph6 PP1-6.dwg, 4/4/2012 1:37:38 PM, ryanb,



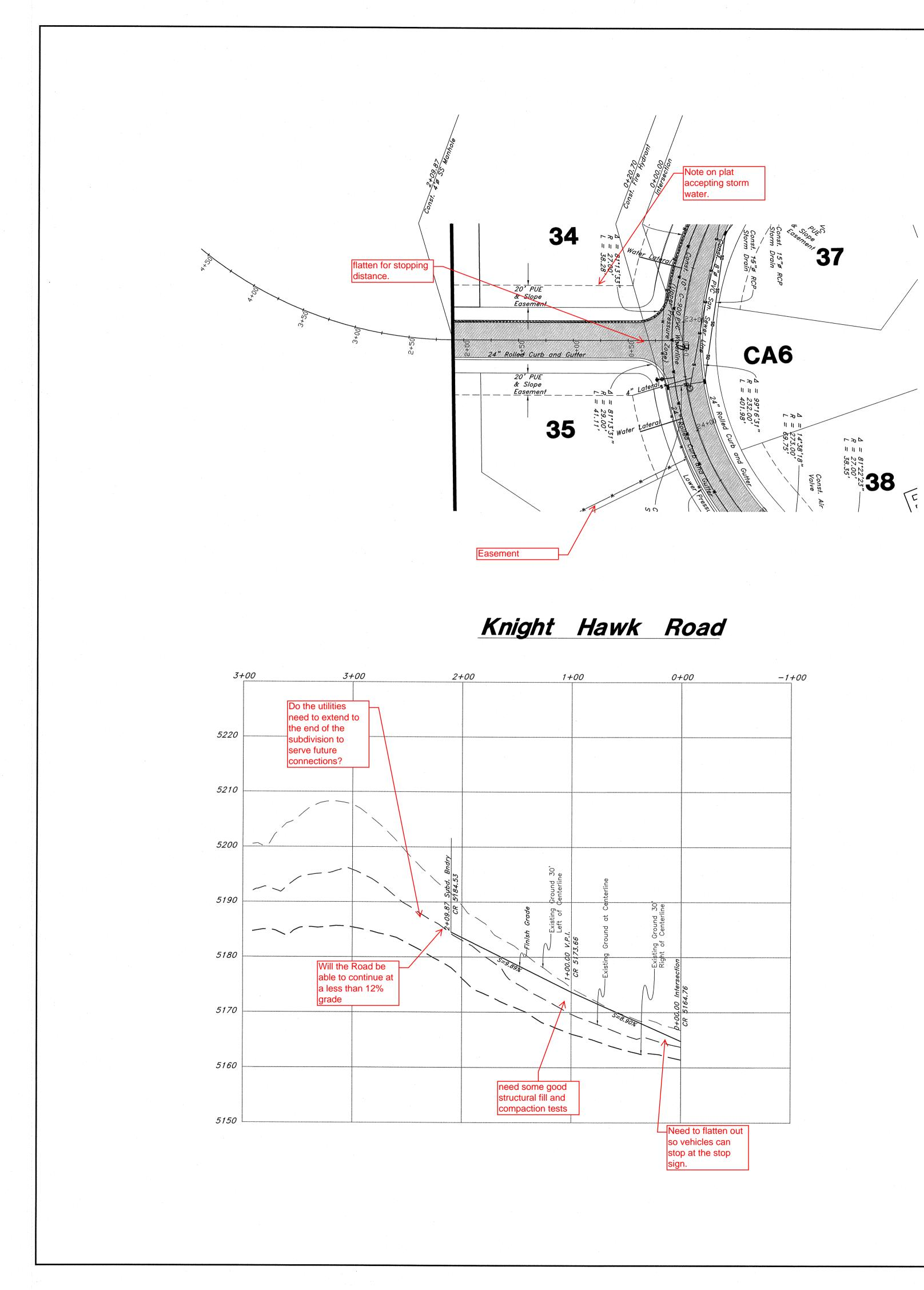
96N120 Waterline

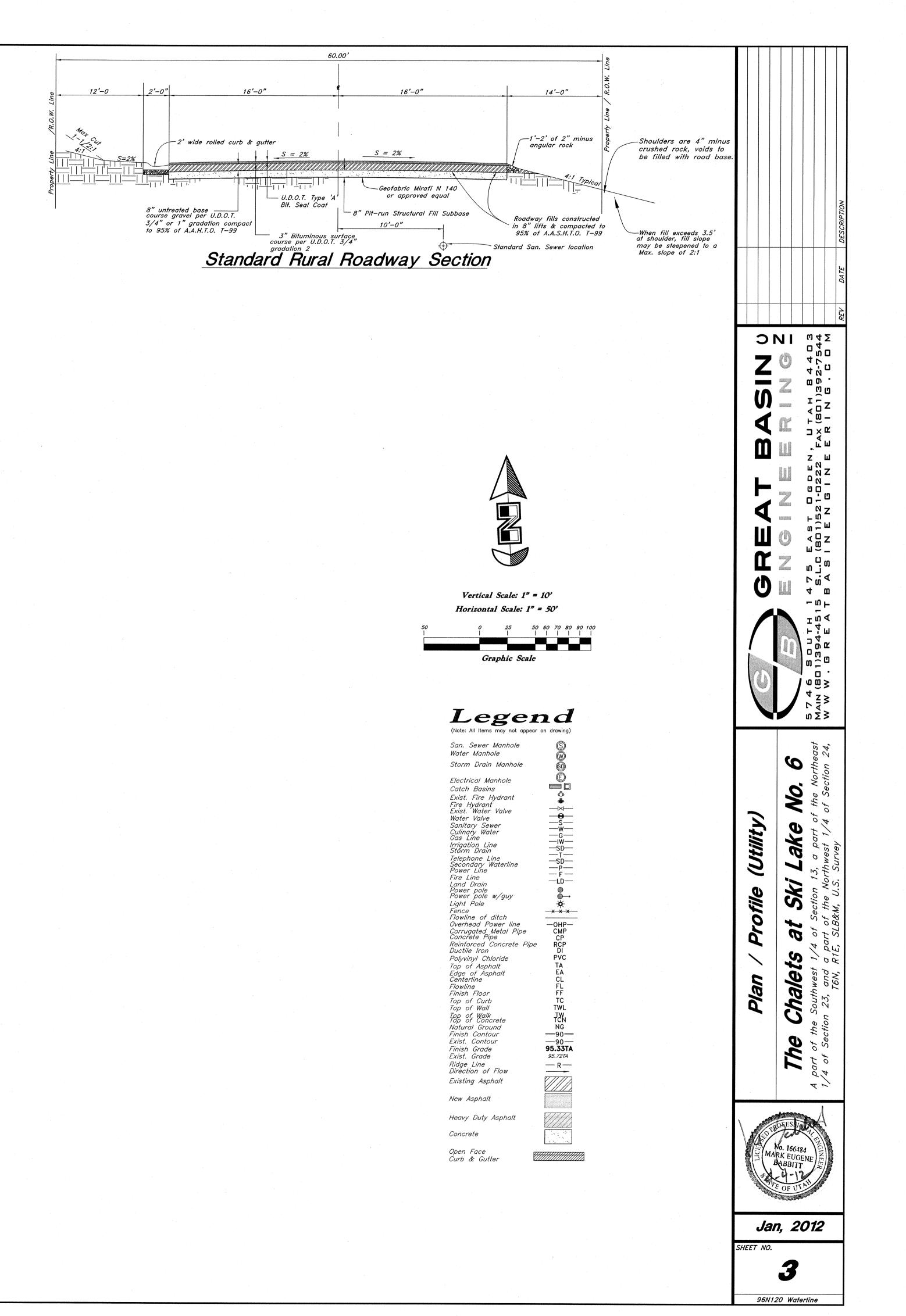


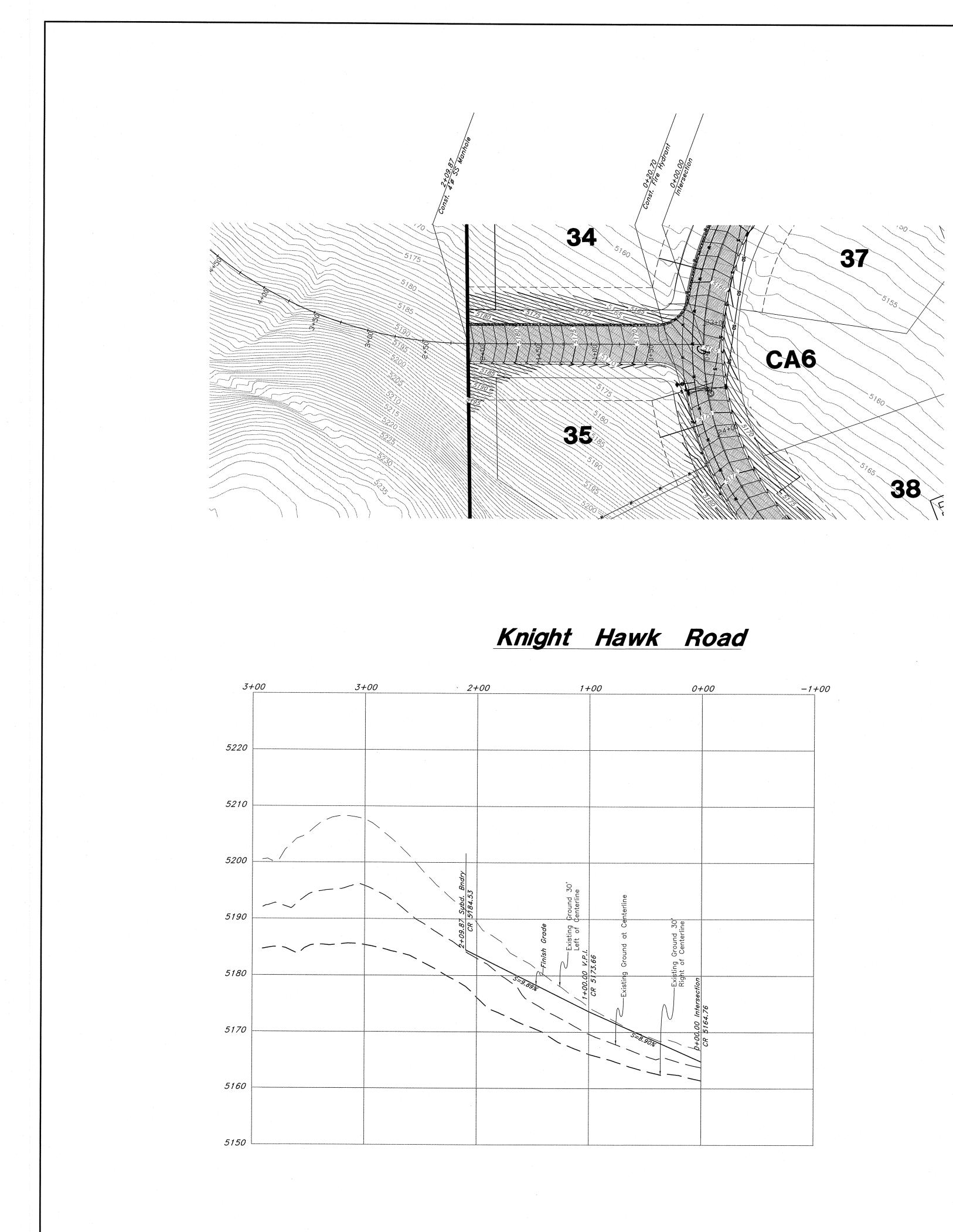
2a

96N120 Waterline

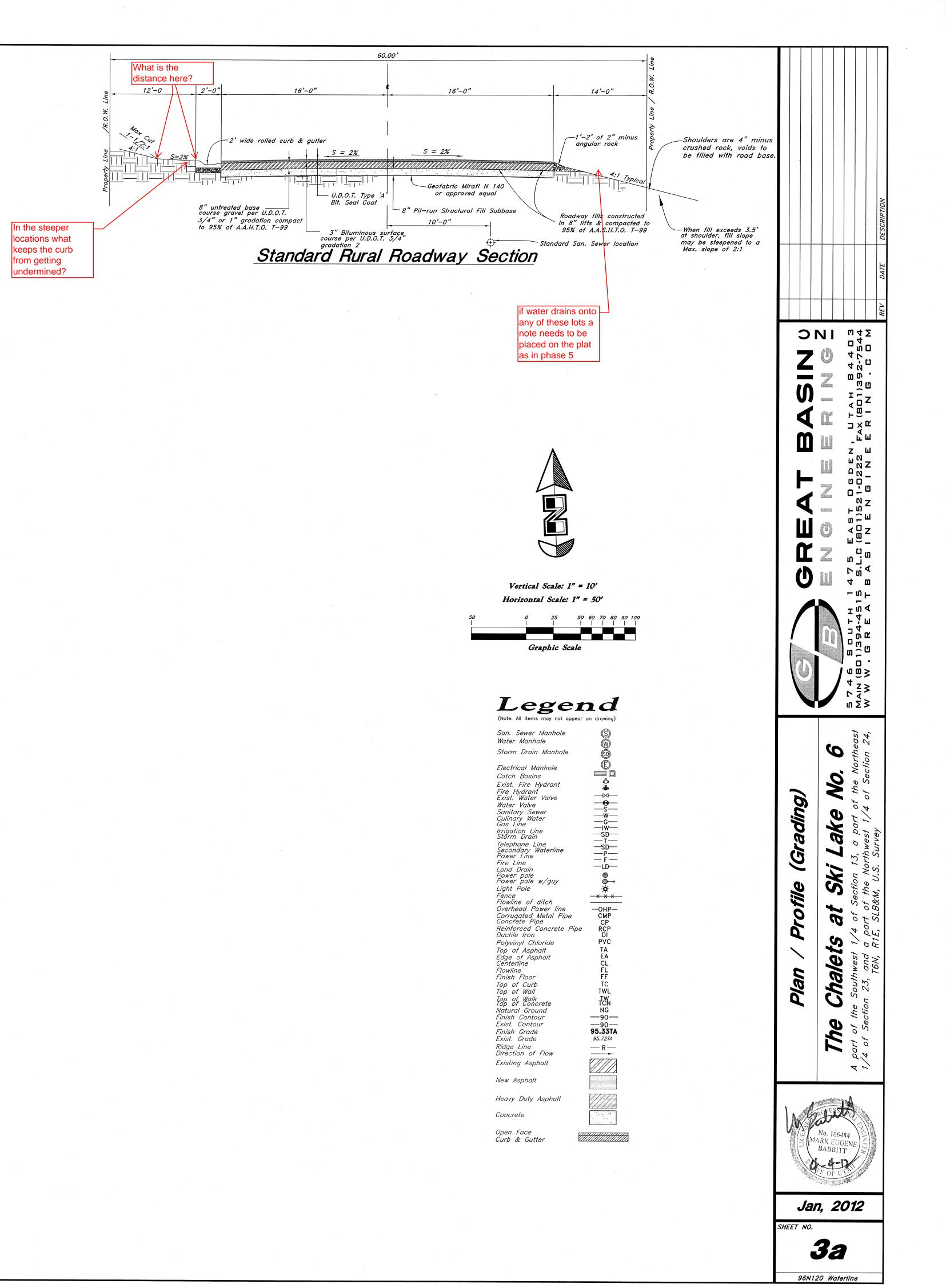
V:\96n120 - Chalets\dwg\Phase 6\96n120 ph6 PP1-6.dwg, 4/4/2012 1:40:16 PM, ryanb,

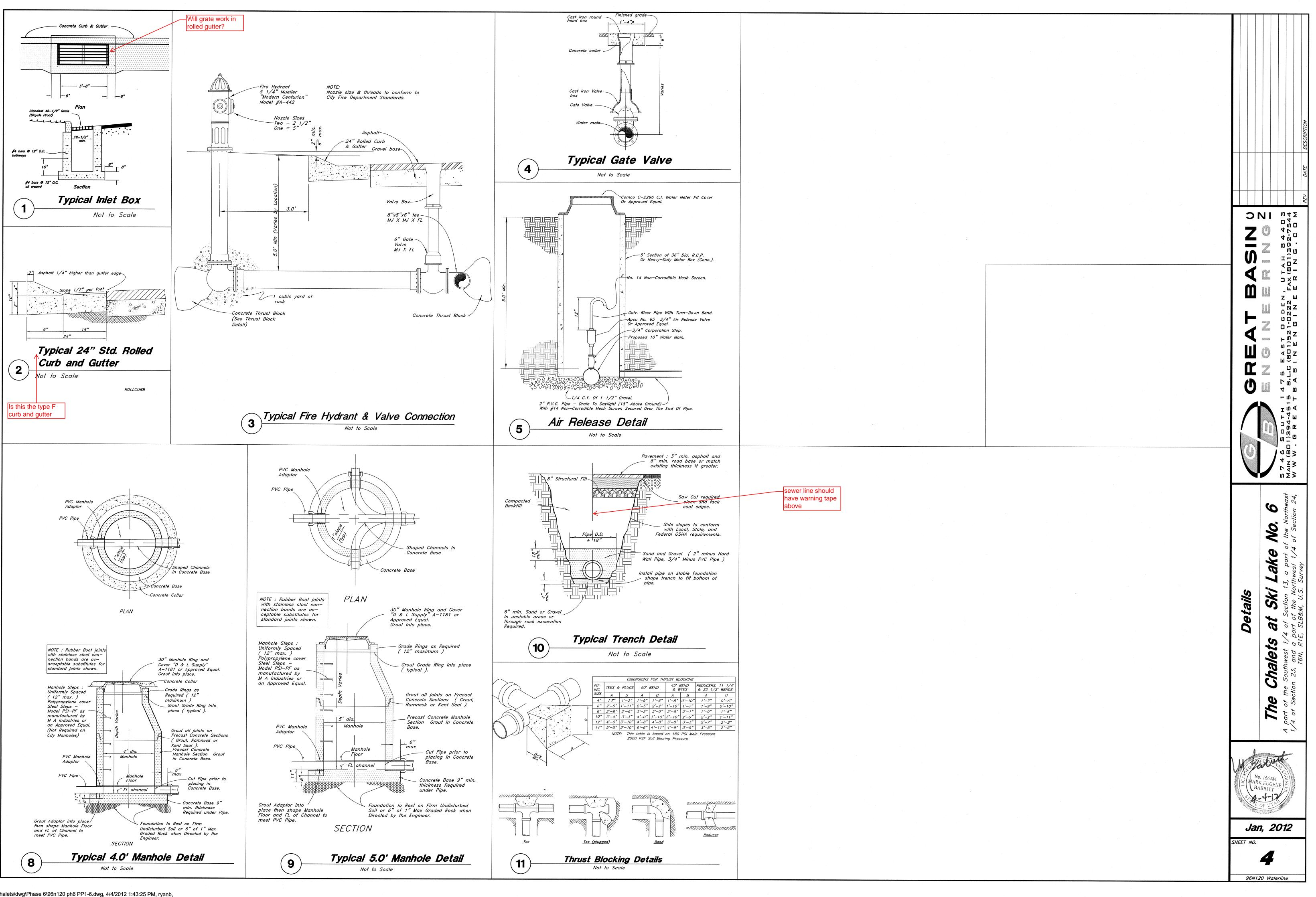






W:\96n120 - Chalets\dwg\Phase 6\96n120 ph6 PP1-6.dwg, 4/4/2012 1:43:06 PM, ryanb,





N:\96n120 - Chalets\dwg\Phase 6\96n120 ph6 PP1-6.dwg, 4/4/2012 1:43:25 PM, ryanb,