### Old Town Eden Condominiums Southwest Quarter of Section 35, T7N, R1E, SLB&M, (Found An Expandable Utah Condominium Project Brass Cap Monument in Good A Part of Section 35, Township 7 North, Range 1 East, SLB&M Eden, Weber County, Utah November 2016 NARRATIVE This survey was requested by Mr Ben Toone for the purpose of preparing a Condominium Plat on the subject property Jay S. Bachman ETAL A line bearing S 89°15'29" E between N 88°49'36" W the Southwest corner and the Southeast 194.77' corner of the Southwest Quarter of Section 35, T7N, R1E, SLB&M Was used as the Basis Legend Set Rebar Right of way plans for SR-166 (5500 East) were acquired from UDOT Region 1 for ▲ Found Nail & Washer Project S-242(1). Sheet 3 shows the Rebar & Cap pertinent information to locate the right of Set Hub & Tack A Right of way marker was found on Found Right of way Monument the West side of 5500 East Street, and was (Rad.) Radial Line used to aide in the positioning of the right (N/R) Non-Radial Line of way in a East-west direction. . Using the information shown on the XX Fence Unit 4 plans ties to Existing structures were W.C.S. Weber County Surveyor checked and found to be in tolerance. Meas. Measured Bearing or Distance Angular information was also checked on the State Highway Plan Information plan and was found to generally conform to the plan information, once the location for 5500 East Street was established. FF Finished Floor A strong metallic signal under asphalt Landscape EVE Building Eve paving was found on the East side of the right of way perpendicular to the found monument on the West side. The Property owner mentioned he remembered a monument at that location but that it had been paved over a few years ago. A right of way monument was also found at the Northwest corner of the intersection of 2200 North and 5500 East Streets, but it did not fit nor check with the established location of the right of way or occupation of 5500 East Street. \_ — 4953 -The North line of the property was established from occupational evidence and by extending the North line of E.P. The East line of the property was established adjacent to the West line of line The South line of the Property was established along the North line of 2200 North Street. The Centerline of 2200 North Street was established from information provided by the Weber County Surveyor's Office, which is based on the Original Eden Townsite deeds and Total General Common Area Graphic Scale conveyances. Once Offset the North right of way line generally fits the location shown on Total Limited Common Area record of survey drawing for Gale preformed by Mountainwest Professional Land Surveyors dated 5/26/1992, filed September 22, 1992 as Survey #0764. Found Right of Way\_ Monument (Bent over Pianter 1. Property is Subject to a right of Use for an Existing Waterline and Ingress and Egress as called for in Special WEBER COUNTY PLANNING Warranty Deed recorded as Entry #255703 on January 6th 2012, COMMISSION APPROVAL Patio in the Weber County Recorder's This is to certify that this subdivision plat was 2. Property is Subject to an duly approved by the Weber County Planning Encroachment agreement between Commission. Weber County and Ben Toone, Signed this \_\_\_\_\_ day of allowing existing improvements to Landscape Patio 57 10 remain until such time as the County determines it is in the best interest of the public to terminate the encroachment, Unit 1 Chairman, Weber County Planning Comission recorded as Entry #2369855 on October 14th 2008 in Weber County Recorder's Office. 3. Property is Subject to a right of way easement for WEBER COUNTY COMMISSION ACCEPTANCE electrical lines recorded as Entry #2286117 on August 21st 2007, This is to certify that this subdivision plat, the dedication of in the Weber County Recorder's streets and other public ways and financial guarantee of public Office. improvements associated with this subdivision, thereon are hereby approved and will be accepted by the Commissioners of Weber County, Utah this this \_\_\_\_\_ day of \_\_ Found Right of Way\_ Monument (1.8' West) Chairman, Weber County Comission Set Rebar /Sta<sub>r</sub>/22+39/H<u>wy</u>/\_ — S 89°41'09" E WEBER COUNTY ATTORNEY 200,41' I have examined the financial guarantee and other documents associated with this subdivision plat, and in my opinion they conform with the County Ordinance applicable thereto and now in force and affect. Signed this \_\_\_\_\_ day of \_\_\_\_\_ Weber County Attorney Southwest corner of the Southwest Quarter of Section Southeast corner of the 35, T7N, R1E, SLB&M, (Found Southwest Quarter of Section -Brass Cap Monument in Good 35, T7N, R1E, SLB&M, (Found condition above Grade under Weber County Brass Cap) Pine Tree) S 89°15'29" E W.C.S. & Meas. (Basis of Bearings) N 58°21'45" W Witness Corner (Found Nail o (2644.85' W.C.S.) 2644.80' Meas. (Found Nail and Washer in Asphalt) VICINITY MAP (Not to Scale)

### SURVEYOR'S CERTIFICATE

I, Andy Hubbard, do hereby certify that I am a Professional Land Surveyor in the State of Utah, and that I hold Certificate No. 6242920 in accordance with Title 58, Chapter 22, of the Professional Engineers and Land Surveyors Licensing Act. I also certify that I have completed a survey of the property described hereon In accordance with Section 17–23–17 and that I have verified all measurements shown hereon this plat of Old Town Eden Condominiums, in Eden, Weber County, Utah and that it has been correctly drawn to the designated scale and is a true and correct representation of the following description of lands included in said subdivision, based on data compiled from records in the Weber County Recorder's Office. Monuments have been found or placed as represented on this plat. I furthermore certify that all lots within this Subdivision hereby meet all current lot width and area requirements of the Weber County Zoning Ordinance.

6242920	
License No.	Andy Hubbard

### OWNER'S DEDICATION

Signed this \_\_\_\_\_, day of \_\_\_\_\_\_\_, 2016.

Know all men by these presents that I/we, the undersigned owner(s) of the hereon described tract of land, hereby set apart and subdivide the same into lots and streets as shown on this plat and name said plat

Old Town Eden Condominiums and do hereby dedicate, grant and convey to Weber County, Utah: (1) Grant and dedicate a perpetual right and easement over, upon and under the lands designated hereof as public utility, storm water detention ponds, drainage easements and canal maintenance easement, the same to be used for the installation maintenance and operation of Public Utility service lines, storm drainage facilities, irrigation canals for the perpetual preservation of water channels erected within such easements and (2) Grant and convey the Subdivision Lot (unit) for owners association, all those parts or portions of said tract of land designated as common areas to be used for recreational and open space purposes for the benefit of each lot (unit) owners association member in common with all others in the subdivision and grant and dedicate to the county a perpetual open space right and easement on and over the common areas to guarantee to Weber County that the common areas remain open and undeveloped except for approved recreational, parking and open space purposes. We have hereunto set our hands this \_\_\_\_\_\_\_day

Old Town Eden LLC

Ben Toone – Managing Member

State of L County of		} ss	
The			was acknowledged before me this day of
Residing A	t <u>:</u>		
Commissio	n Number <u>:</u>		A Notary Public commissioned in Utah

**ACKNOWLEDGMEN7** 

### BOUNDARY DESCRIPTION

A part of the Southwest Quarter of Section 35, Township 7 North, Range 1 East, Salt Lake Base and Meridian, U.S. Survey, Eden, Weber County, Utah.

Beginning at the Intersection of the North right of way line of 2200 North Street (established from Record of Survey #0764) and the East line of State Highway 166 (5500 East Street) said point is 2074.21 feet North 0°18'51" East along the Section line and 144.08 feet South 89°41'09" East from the Southwest corner of said Quarter Section; and running thence North 02°10'53" East 302.23 feet along said East right of way line to the North line extended of E.P. Subdivision, in Weber County, Utah; thence South 88°49'36" East 194.77 feet along said North line extended to the Northwest corner of said E.P. Subdivision; thence South 01°06'53" West 303.91 feet along the West line of said E.P. Subdivision to said North right of way line of 2200 North Street; thence North 88°20'03" West 200.41 feet along said North right of way line to the Point of Beginning.

Containing 59,880 square feet or 1.3746 acres, more or less.

### WEBER COUNTY SURVEYOR

Commission Expires:

I hereby certify that the Weber County Surveyor's Office has reviewed this plat for mathematical correctness, section corner data, and for harmony with lines and monument on record in County Offices. The approval of this plat by the Weber County Surveyor does not relieve the licensed Land Surveyor who executed this plat from the responsibilities and/or liabilities associated therewith.

Signed this \_\_\_\_\_ day of \_\_\_\_\_\_, 2016.

Weber County Surveyor

### WEBER-MORGAN HEALTH DEPARTMENT

I hereby certify that the soils, percolation rates, and site conditions for this subdivision have been investigate by this office and are approved for on—site wastewater disposal systems.

Signed this \_\_\_\_\_ day of \_\_\_\_\_, 2016.

Director — Weber Morgan Health Department

### Y WEBER COUNTY ENGINEER

I hereby certify that the required public improvement standards and drawings for this subdivision conform with County standards and the amount of the financial guarantee is sufficient for the installation of these improvements.

Weber County Engineer

ENGINEER: Great Basin Engineering, Inc. c/o Andy Hubbard 5746 South 1475 East Suite 200 Ogden, Utah 84405

DEVELOPER: Ben Toone LLC C/O Ben Toone 5510 East 2200 North Eden, UT 84310 (801) 447-9625



N	01	E.	S:

 Each condominium unit contained within the project is as shown and is designated by one of the following:

Unit, consisting of 4 Units followed by a unit number (See Sheets 2 thru 4).

General Common areas and facilities —

vate	ownership	-					
nited	common	are	as	and	facilities	_	

project are considered Limited Common Areas. They are set aside and reserved for the use of the respective condominium unit to which they are attached and/or

3. All other areas contained within the project, but not shown with diagonal stripe or cross hatched lines are considered Common Area, including sanitary sewer

field area. 4. Dimensions on Sheet 1 are to exterior foundatio

4. Dimensions on Sheet 1 are to exterior foundation only.

5. All Common Area is considered to be an easement for public utility and drainage purposes.

6. Convertible Lands shall not occur after 5 years from the recordation of the declaration (or shorter if specified in declaration) unless  $^3/_4$  of unit owners vote in favor of conversion.

Sheet 1 of 5

7. Due to the property at the location of this Subdivision, Lot Owners within the Development will accept responsibility for any storm water run off for roads adjacent to this property until curb and gutter is installed.

WEBER COUNTY RECORDER

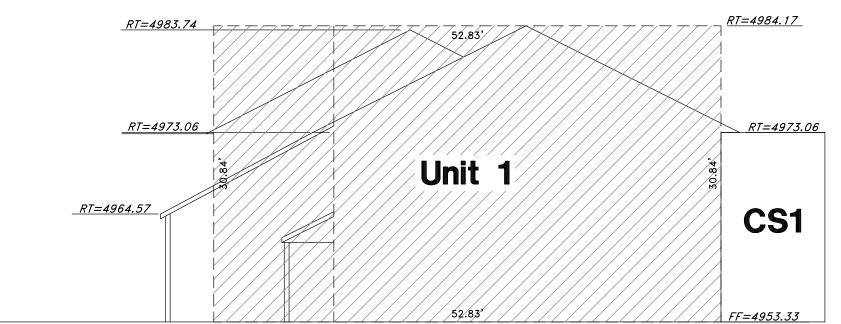
ENTRY NO. \_\_\_\_\_FEE PAID
\_\_\_\_\_FILED FOR RECORD AND
RECORDED\_\_\_\_\_\_, AT
\_\_\_\_\_IN BOOK\_\_\_\_\_OF OFFICIAL
RECORDS, PAGE\_\_\_\_\_\_. RECORDED
FOR\_\_\_\_\_

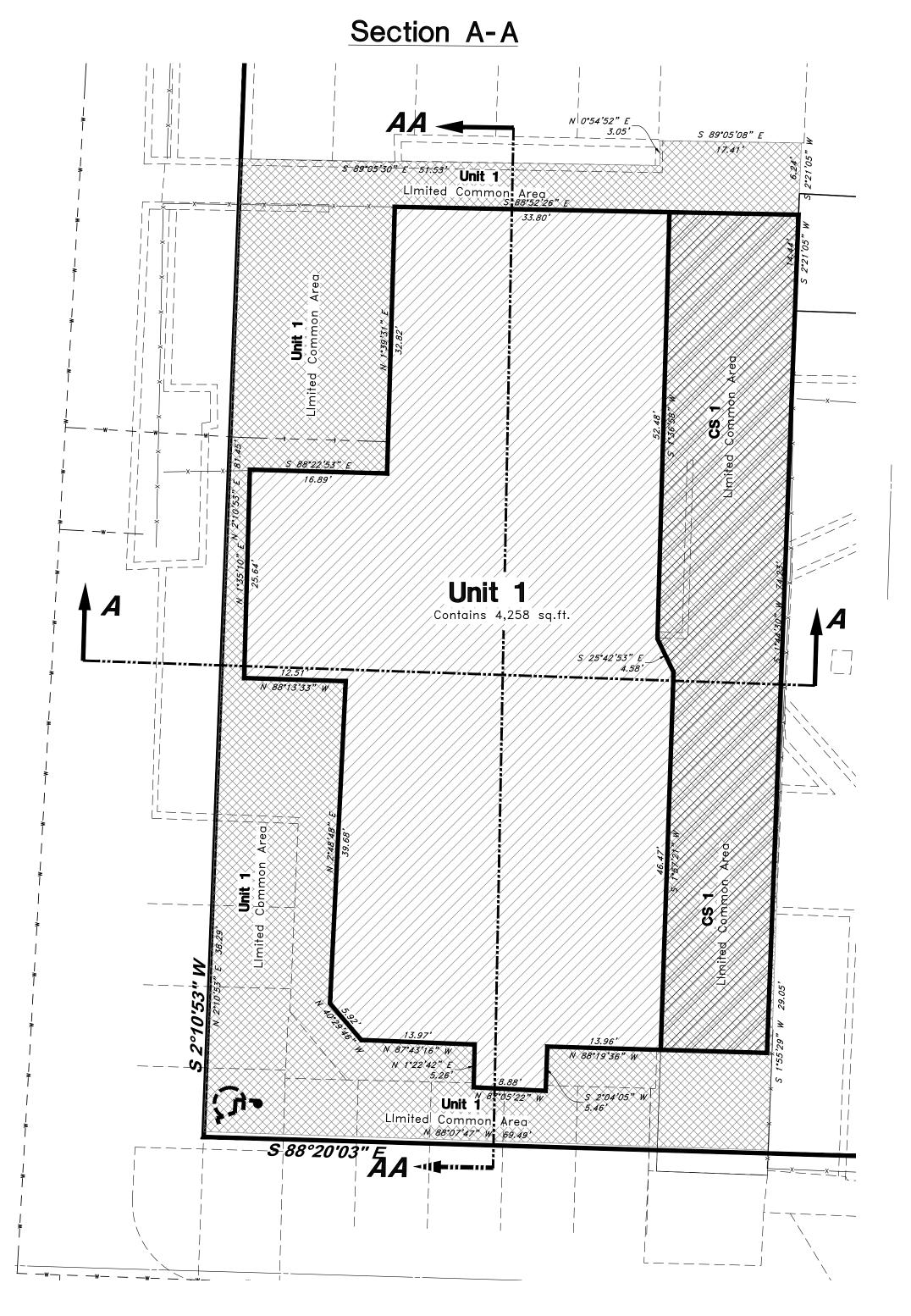
WEBER COUNTY RECORDER

DEPUTY

### Old Town Eden Condominiums

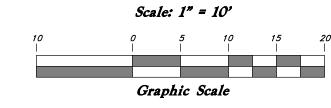
An Expandable Utah Condominium Project
A Part of Section 35, Township 7 North, Range 1 East, SLB&M
Eden, Weber County, Utah
November 2016





		P	arking Site Table		
Rental Units	Tenant	Usage	Total Sq. Ft.	Sq. Ft. For Parking	Required Parking
General Store (Restaurant Main Level	Carlos & Harleys	Restaurant	4,258	3,169	1 Space per Table
General Store North (Office Upstairs)	PPR	Real Estate	600	600	1 Space per Two Employees (+4 Spaces for Client Use)
General Store Main (Upstairs Showroom)	PPR	Showroom	1,300	845	0? Unknown Use Defined
General Store (Small Offices Upstairs)	PPR	Office x 4	415	415	1 Space per Employee (+4 Spaces for Client use)
Old Victorian House	Gravitea/Yoga	Tea Bar (No Seating)	1,450	1,141	2 Stools + Yoga Class
Old Victorian House	Dale Smith	Residence	2,446	2,446	2 Side by Side
A Bay	Valley Hair	Hair Salon	800	740	2 Spaces per Staff Member (rarely there all together)
В Вау	Free Spirit Spa	Spa	800	402	2 Spaces per staff Member
C Bay 2/3	Free Spirit Spa	Spa	800	402	Same Business as above
C Bay 1/3	Shan Yao	Therapy	242	144	Single Massage Table
Suite 1 (Full Service)	Citywide Mortgage	Mortgage	288	250	1 Space per Staff Member (+3 for Client Use)
Suite 2 (Full Service)	Envision Homes	Contractors Office	288	250	Single Office of Contractor
Suite 3 (Full Service)	Keller Williams	Real Estate	192	192	1 Space per Two Employees (+4 Spaces for Client Use)
Suite 4 (Full Service)	Leasing Office	Vacant	192	192	
Suite 5 (Full Service)	Citywide Mortgage	Mortgage	192	192	1 Space per Two Employee (+4 Spaces for Client Use)
Suite 6 (Full Service)	Vacant	Office	144	144	
Metal Building	Summit	Warehouse	2,800	2,800	2 Spaces per 3 Employes
 Total	I		17,207	14,324	

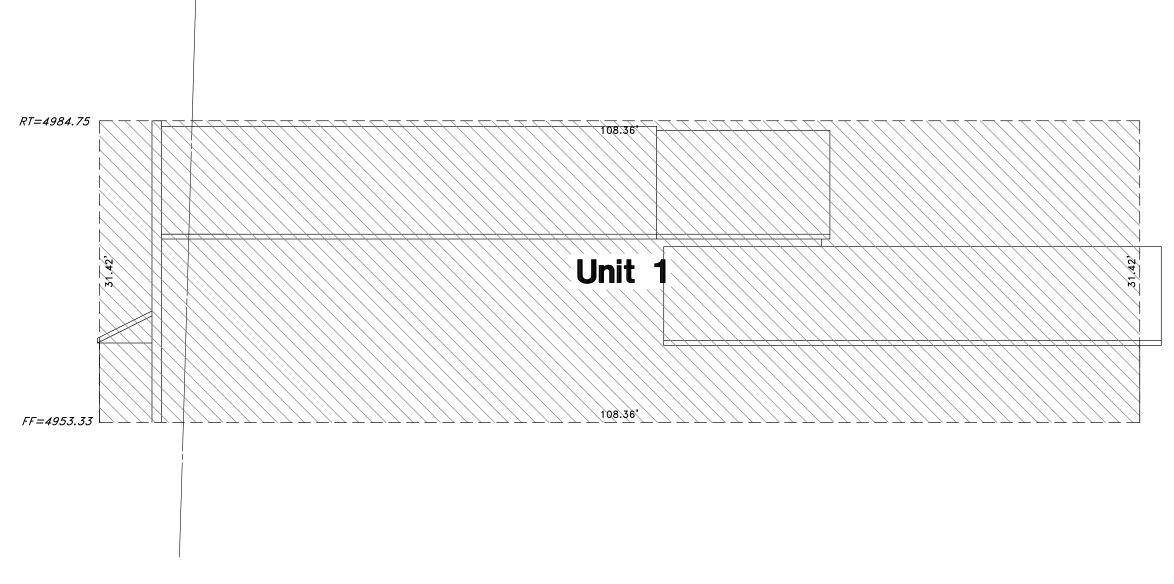




### Legend

- ▲ Found Nail & Washer
- Rebar & Cap
  Set Hub & Tack
- Found Right of way Monument
- (Rad.) Radial Line
- (N/R) Non-Radial Line
- XX Fence
- W.C.S. Weber County Surveyor

  Meas. Measured Bearing or Distance
- Hwy State Highway Plan Information
- Ty State Highway i Ti Rooftop
- FF Finished Floor EVE Building Eve



### Section AA-AA

### NOTES

appurtenant.

- Each condominium unit contained within the project is as shown and is designated by one of the following:
  - Unit, consisting of 4 Units followed by a unit number (See Sheets 2 thru 4).
  - General Common areas and facilities —
- Private ownership —
- Limited common areas and facilities —

  Convertible Space —
- 2. All patios, decks, or balconies, contained within the project are considered Limited Common Areas. They are set aside and reserved for the use of the respective condominium unit to which they are attached and/or
- 3. All other areas contained within the project, but not shown with diagonal stripe or cross hatched lines are considered Common Area, including sanitary sewer drain field area.
- 4. Dimensions on Sheet 1 are to exterior foundation only.
- 5. All Common Area is considered to be an easement for public utility and drainage purposes.
- 6. Convertible Lands shall not occur after 5 years from the recordation of the declaration (or shorter if specified in declaration) unless  $\sqrt[3]{4}$  of unit owners vote in favor of



Sheet 2 of 5

WEBER COUNTY RECORDER

ENTRY NO. \_\_\_\_\_FEE PAID
\_\_\_\_\_FILED FOR RECORD AND
RECORDED\_\_\_\_\_, AT
\_\_\_\_IN BOOK\_\_\_\_\_OF OFFICIAL
RECORDS, PAGE\_\_\_\_\_\_. RECORDED
FOR\_\_\_\_\_

WEBER COUNTY RECORDER

BY: \_\_\_\_\_\_
DEPUTY

Unit 1

### LINE DATA Line Bearing Length L1 N 2°03'10" E | 15.75 L2 S 87°56'50" E 3.46 L3 N 45°05'18" E | 7.00 L4 | S 12°04'44" W | 1.56 L5 | S 70°47'18" E | 2.97 L6 S 54°38'16" E 1.34 L7 | N 67°52'25" E | 0.46 L8 | S 86°32'40" E | 12.14 L9 | S 3°45'15" W | 19.26 L10 N 86°23'29" E | 4.76 L11 | S 3°36'31" E | 8.09 L12 | S 87°09'43" W | 6.99 L13 S 4°20'53" W 50.64 L14 N 86°02'16" W 27.03 L15 | S 3°57'44" W | 11.98 L16 N 87°13'57" W 10.37 L17 S 4°28'37" W 15.33 L18 | N 87°11'43" W | 24.97 L19 S 2°38'06" W 2.90 | L20 | N 87°21'54" W | 9.78

32.75

	LINE DATA	
Line	Bearing	Length
L21	N 2°40'09" E	2.97
L22	N 87°43'21" W	11.67
L23	S 1°50'04" W	1.73
L24	N 86°31'15" W	5.93
L25	S 2°00'03" W	5.97
L26	S 88°41'09" E	9.65
L27	S 1°12'50" W	4.62
L28	N 87°58'34" W	9.82
L29	S 2°23'49" W	13.75
L30	N 88°07'47" W	5.82
L31	N 2°33'00" E	29.00
L32	N 87°49'30" W	9.07
L33	N 1°44'30" E	74.23
L34	N 2°21'05" E	14.44
L35	S 86°59'58" E	8.39
L36	S 2°19'50" W	0.70
L37	S 88°07'39" E	4.64
L38	S 88°07'39" E	38.38
L39	S 87°11'00" E	8.83

# Old Town Eden Condominiums

An Expandable Utah Condominium Project A Part of Section 35, Township 7 North, Range 1 East, SLB&M Eden, Weber County, Utah November 2016

	CURVE DATA							
Curve	Delta	Radius	Length	Chord	Chord Bearing			
C1	92°34'04"	4.25	6.87	6.14'	N 88°08'28" E			
C2	50°27'24"	7.33	6.46	6.25	S 20°20'48" E			
C3	58°19'41"	1.89	1.92	1.84'	S 1°51'32" E			
C4	52°38'35"	9.13	8.39	8.10'	S 57°20'41" E			
C5	<i>37°35'19"</i>	17.94	11.77	11.56'	N 58°27'30" E			

### Legend

▲ Found Nail & Washer • Rebar & Cap ■ Set Hub & Tack

W.C.S. Weber County Surveyor

Found Right of way Monument (Rad.) Radial Line (N/R) Non-Radial Line 

Meas. Measured Bearing or Distance Hwy State Highway Plan Information

FF Finished Floor EVE Building Eve

Common Area

Common Area

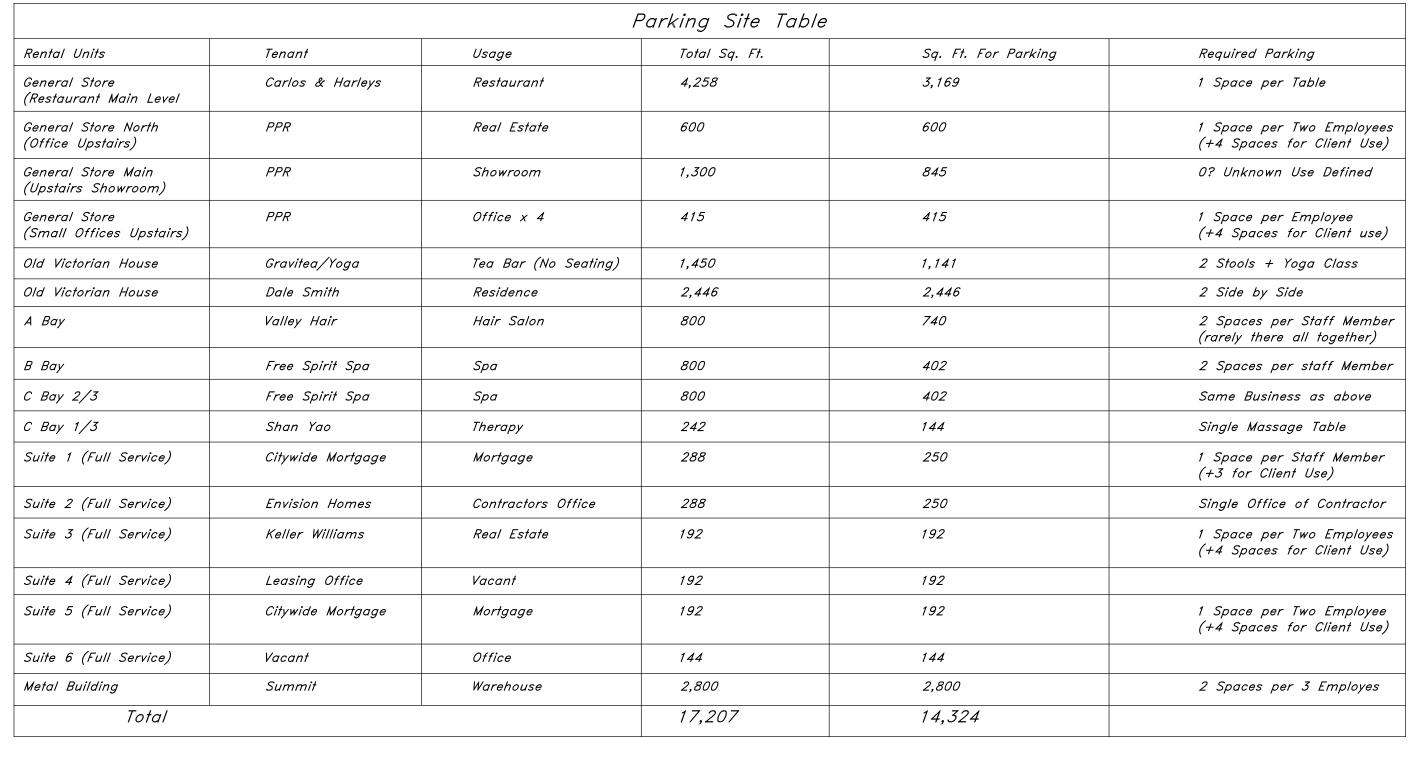
Limited Common Area

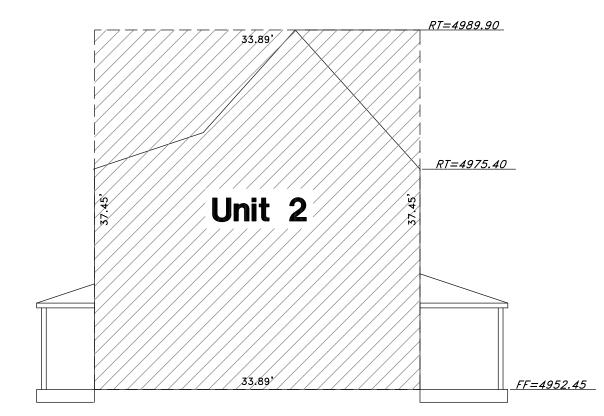
Common Area

Set Rebar

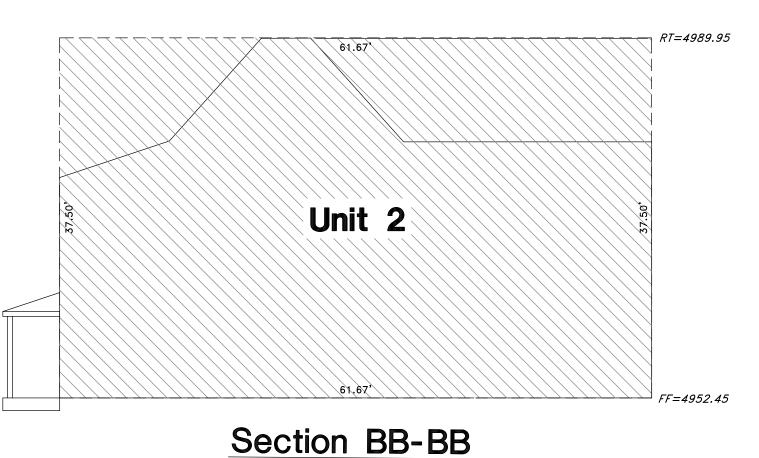
& Cap

200.41'





Section B-B



1. Each condominium unit contained within the project is as shown and is designated by one of the following:

Unit, consisting of 4 Units followed by

a unit number (See Sheets 2 thru 4).

General Common areas and facilities

Private ownership —

Limited common areas and facilities —

Convertible Space -

2. All patios, decks, or balconies, contained within the project are considered Limited Common Areas. They are set aside and reserved for the use of the respective condominium unit to which they are attached and/or appurtenant.

- 3. All other areas contained within the project, but not shown with diagonal stripe or cross hatched lines are considered Common Area, including sanitary sewer drain
- 4. Dimensions on Sheet 1 are to exterior foundation
- 5. All Common Area is considered to be an easement for public utility and drainage purposes.
- 6. Convertible Lands shall not occur after 5 years from the recordation of the declaration (or shorter if specified in declaration) unless  $\frac{3}{4}$  of unit owners vote in favor of



W W W . G R E A T B A S I N E N G I N E E R I N G . C O M

Sheet 3 of 5 WEBER COUNTY RECORDER \_\_\_\_FILED FOR RECORD AND RECORDED\_\_\_\_ \_\_ IN BOOK\_\_\_\_\_\_ OF OFFICIAL ECORDS, PAGE\_\_\_ WEBER COUNTY RECORDER MAIN (801)394-4515 S.L.C (801)521-0222 FAX (801)392-7544

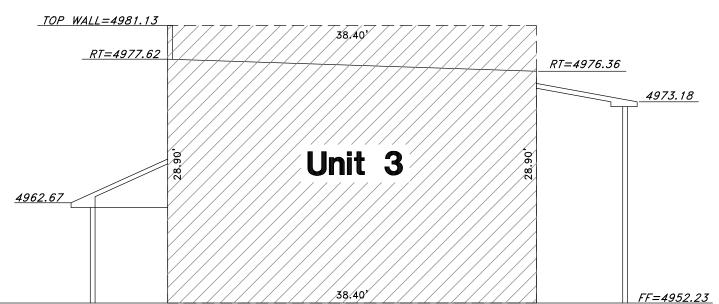
Unit 2

Common Area

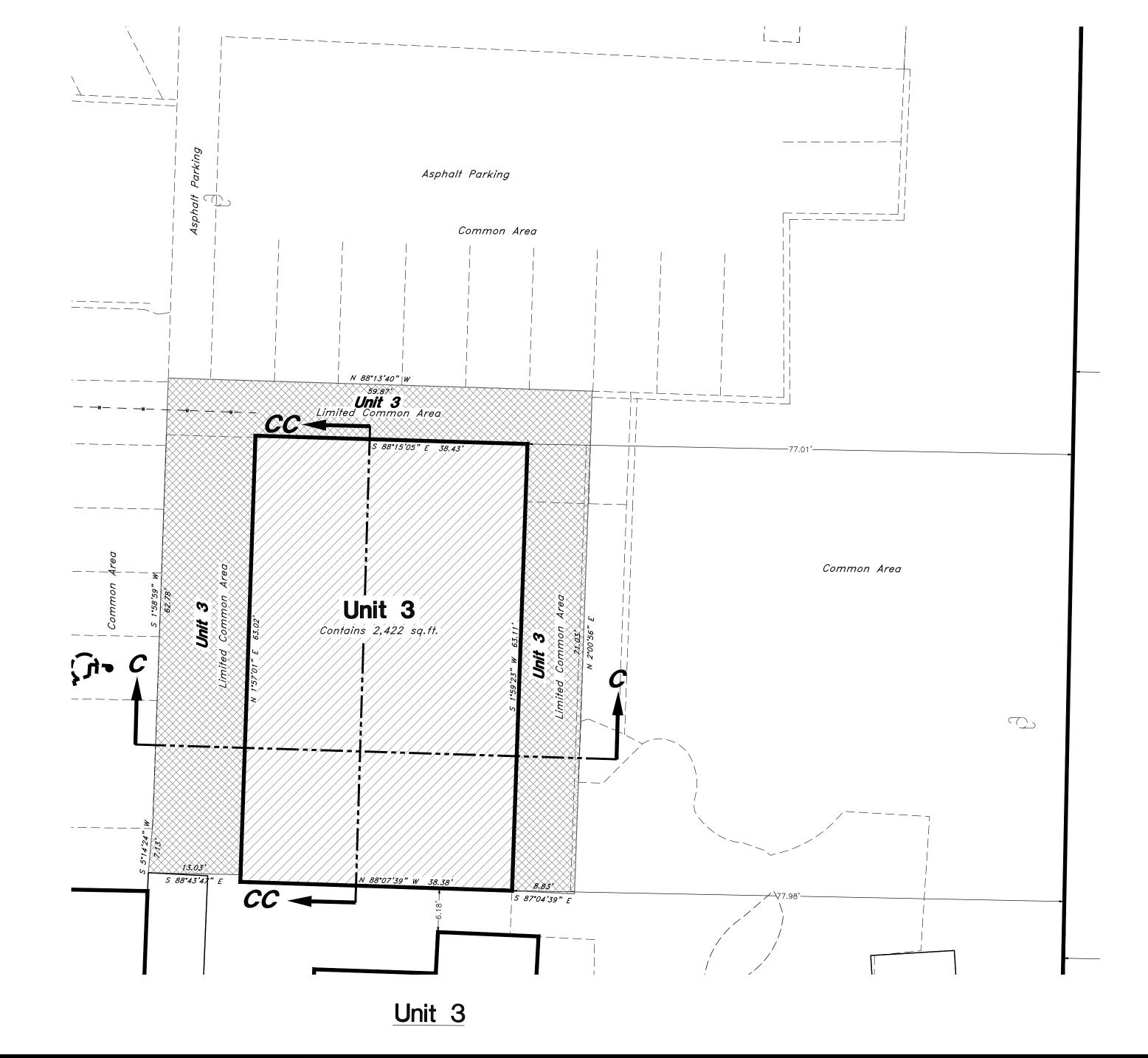
 $\odot$ Unit 2 $\odot$ 

## Old Town Eden Condominiums

November 2016



Section C-C

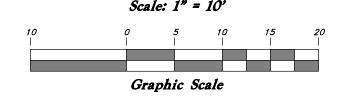


	An Expandable Utah Condominium Project									
4	<b>Part</b>	of	Section	<i>35,</i>	Township	7	North,	Range	1 East,	SLB&M
	Eden, Weber County, Utah									
	Marranah an 0010									

### Legend

- ▲ Found Nail & Washer
- Rebar & Cap ■ Set Hub & Tack
- Found Right of way Monument (Rad.) Radial Line
- (N/R) Non-Radial Line
- imes Fence W.C.S. Weber County Surveyor
- Meas. Measured Bearing or Distance Hwy State Highway Plan Information
- FF Finished Floor EVE Building Eve





		P	arking Site Table		
Rental Units	Tenant	Usage	Total Sq. Ft.	Sq. Ft. For Parking	Required Parking
General Store (Restaurant Main Level	Carlos & Harleys	Restaurant	4,258	3,169	1 Space per Table
General Store North (Office Upstairs)	PPR	Real Estate	600	600	1 Space per Two Employees (+4 Spaces for Client Use)
General Store Main (Upstairs Showroom)	PPR	Showroom	1,300	845	0? Unknown Use Defined
General Store (Small Offices Upstairs)	PPR	Office x 4	415	415	1 Space per Employee (+4 Spaces for Client use)
Old Victorian House	Gravitea/Yoga	Tea Bar (No Seating)	1,450	1,141	2 Stools + Yoga Class
Old Victorian House	Dale Smith	Residence	2,446	2,446	2 Side by Side
A Bay	Valley Hair	Hair Salon	800	740	2 Spaces per Staff Member (rarely there all together)
B Bay	Free Spirit Spa	Spa	800	402	2 Spaces per staff Member
C Bay 2/3	Free Spirit Spa	Spa	800	402	Same Business as above
C Bay 1/3	Shan Yao	Therapy	242	144	Single Massage Table
Suite 1 (Full Service)	Citywide Mortgage	Mortgage	288	250	1 Space per Staff Member (+3 for Client Use)
Suite 2 (Full Service)	Envision Homes	Contractors Office	288	250	Single Office of Contractor
Suite 3 (Full Service)	Keller Williams	Real Estate	192	192	1 Space per Two Employees (+4 Spaces for Client Use)
Suite 4 (Full Service)	Leasing Office	Vacant	192	192	
Suite 5 (Full Service)	Citywide Mortgage	Mortgage	192	192	1 Space per Two Employee (+4 Spaces for Client Use)
Suite 6 (Full Service)	Vacant	Office	144	144	
Metal Building	Summit	Warehouse	2,800	2,800	2 Spaces per 3 Employes
Total	I		17,207	14,324	

# TOP WALL=4981.13 Unit 3

Section CC-CC

- 1. Each condominium unit contained within the project is as shown and is designated by one of the following:
  - Unit, consisting of 4 Units followed by a unit number (See Sheets 2 thru 4).
  - General Common areas and facilities -
  - Private ownership —
- Limited common areas and facilities Convertible Space -
- 2. All patios, decks, or balconies, contained within the project are considered Limited Common Areas. They are set aside and reserved for the use of the respective condominium unit to which they are attached and/or
- 3. All other areas contained within the project, but not shown with diagonal stripe or cross hatched lines are considered Common Area, including sanitary sewer drain
- 4. Dimensions on Sheet 1 are to exterior foundation
- 5. All Common Area is considered to be an easement for public utility and drainage purposes.
- 6. Convertible Lands shall not occur after 5 years from the recordation of the declaration (or shorter if specified in declaration) unless  $\frac{3}{4}$  of unit owners vote in favor of




Sheet 4 of 5 WEBER COUNTY RECORDER ENTRY NO.\_ \_\_\_FILED FOR RECORD AND RECORDED\_\_\_\_ \_\_\_ IN BOOK\_\_\_\_\_\_ OF OFFICIAL RECORDS, PAGE\_\_\_\_\_\_. RECORDED WEBER COUNTY RECORDER

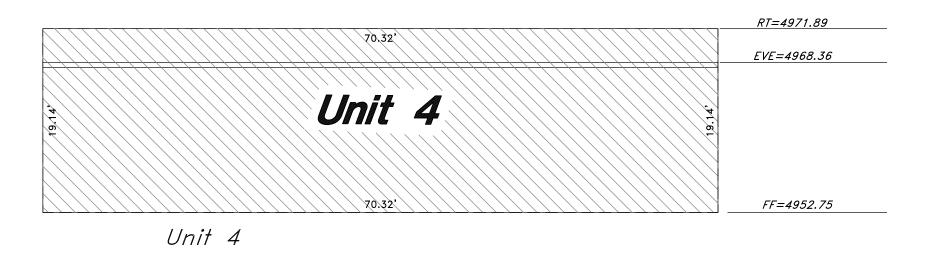
### Old Town Eden Condominiums

An Expandable Utah Condominium Project
A Part of Section 35, Township 7 North, Range 1 East, SLB&M
Eden, Weber County, Utah
November 2016

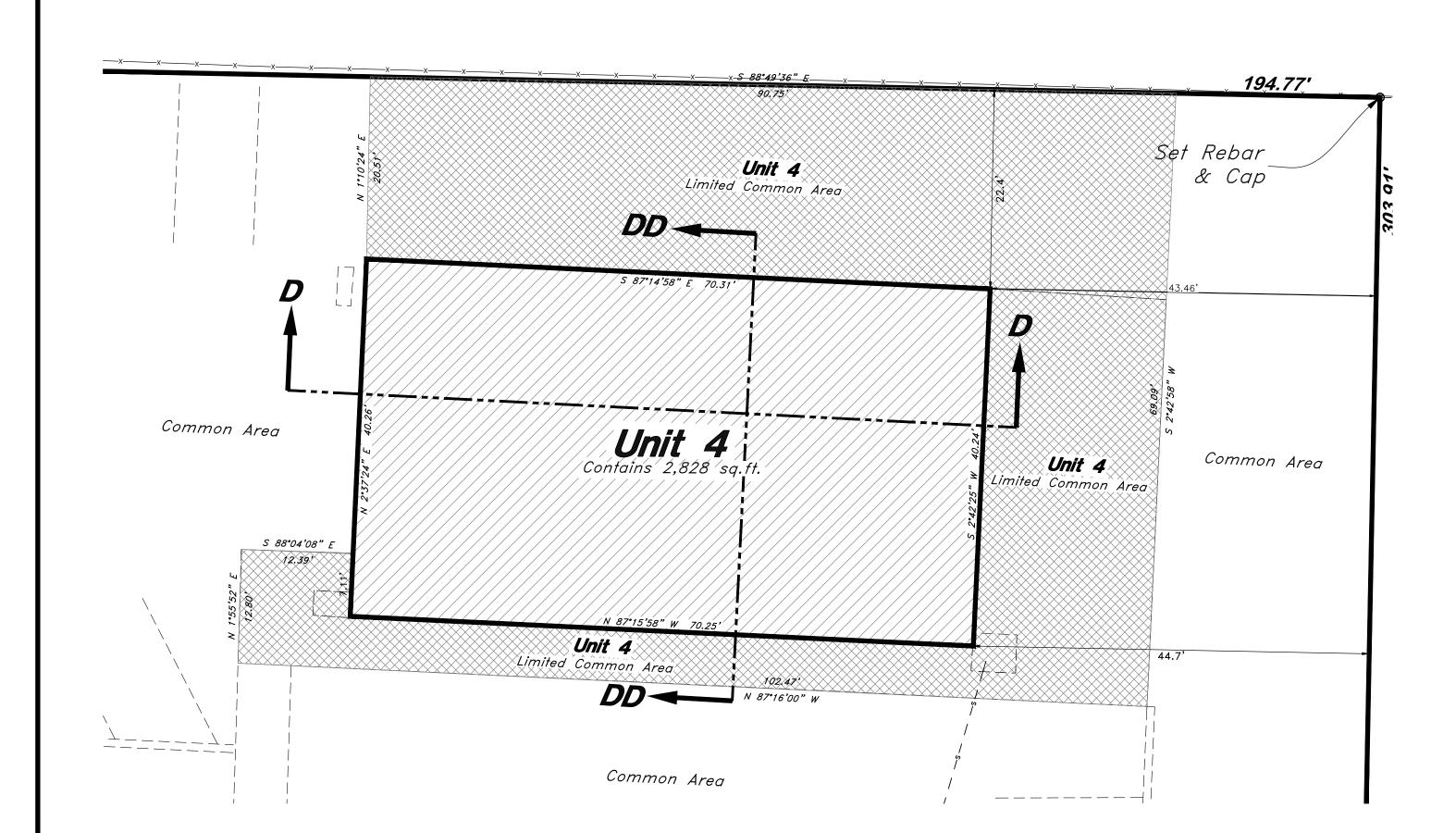
### Legend

- ▲ Found Nail & Washer
- Rebar & Cap
   Set Hub & Ta
- Set Hub & Tack
   Found Right of way Monument
- (Rad.) Radial Line (N/R) Non—Radial Line ——XX— Fence
- W.C.S. Weber County Surveyor
- Meas. Measured Bearing or Distance
  Hwy State Highway Plan Information
- RT Rooftop FF Finished Floor EVE Building Eve



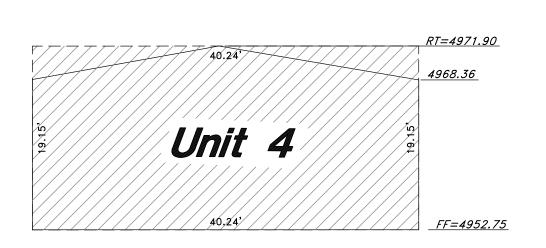


Section C-C



Unit 4

		7	arking Site Table		
Rental Units	Tenant	Usage	Total Sq. Ft.	Sq. Ft. For Parking	Required Parking
General Store (Restaurant Main Level	Carlos & Harleys	Restaurant	4,258	3,169	1 Space per Table
General Store North (Office Upstairs)	PPR	Real Estate	600	600	1 Space per Two Employee. (+4 Spaces for Client Use)
General Store Main (Upstairs Showroom)	PPR	Showroom	1,300	845	0? Unknown Use Defined
General Store (Small Offices Upstairs)	PPR	Office x 4	415	415	1 Space per Employee (+4 Spaces for Client use)
Old Victorian House	Gravitea/Yoga	Tea Bar (No Seating)	1,450	1,141	2 Stools + Yoga Class
Old Victorian House	Dale Smith	Residence	2,446	2,446	2 Side by Side
A Bay	Valley Hair	Hair Salon	800	740	2 Spaces per Staff Membe (rarely there all together)
B Bay	Free Spirit Spa	Spa	800	402	2 Spaces per staff Membe
C Bay 2/3	Free Spirit Spa	Spa	800	402	Same Business as above
C Bay 1/3	Shan Yao	Therapy	242	144	Single Massage Table
Suite 1 (Full Service)	Citywide Mortgage	Mortgage	288	250	1 Space per Staff Member (+3 for Client Use)
Suite 2 (Full Service)	Envision Homes	Contractors Office	288	250	Single Office of Contractor
Suite 3 (Full Service)	Keller Williams	Real Estate	192	192	1 Space per Two Employee. (+4 Spaces for Client Use)
Suite 4 (Full Service)	Leasing Office	Vacant	192	192	
Suite 5 (Full Service)	Citywide Mortgage	Mortgage	192	192	1 Space per Two Employee (+4 Spaces for Client Use,
Suite 6 (Full Service)	Vacant	Office	144	144	
Metal Building	Summit	Warehouse	2,800	2,800	2 Spaces per 3 Employes
Total			17,207	14,324	



Section DD-DD

### NOTES:

- Each condominium unit contained within the project is as shown and is designated by one of the following:
  - Unit, consisting of 4 Units followed by a unit number (See Sheets 2 thru 4).
  - a unit number (See Sheets 2 thru 4).

    General Common areas and facilities —
  - Private ownership -
  - Limited common areas and facilities Convertible Space –
- 2. All patios, decks, or balconies, contained within the project are considered Limited Common Areas. They are set aside and reserved for the use of the respective condominium unit to which they are attached and/or
- 3. All other areas contained within the project, but not shown with diagonal stripe or cross hatched lines are considered Common Area, including sanitary sewer drain field area.
- 4. Dimensions on Sheet 1 are to exterior foundation only.
- 5. All Common Area is considered to be an easement for public utility and drainage purposes.
- 6. Convertible Lands shall not occur after 5 years from the recordation of the declaration (or shorter if specified in declaration) unless  $\frac{3}{4}$  of unit owners vote in favor of



Sheet 5	of 5		
WEBER (	COUNTY	RECOR	PDER
ENTRY NO		FEE PAI	D
 RECORDED		FOR REC	
/N .	ВООК	OF	OFFICI
RECORDS, PAG		<i>F</i>	
WEBER	COUNTY	RECORDE	R
BY:			
	DEPUT	Y	