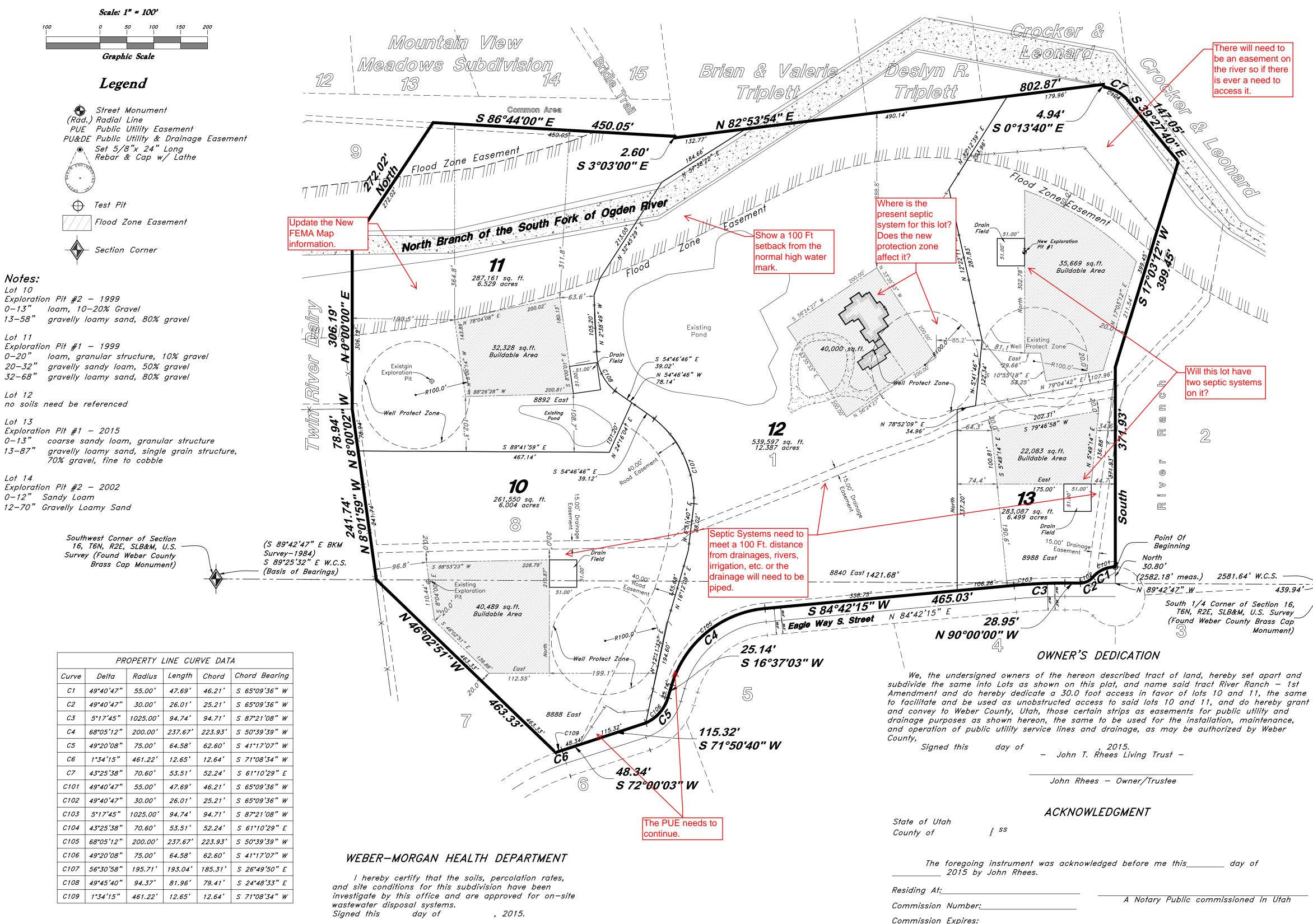
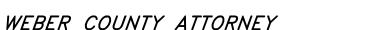
River Ranch - 1st Amendment

Amending Lot 1 River Ranch

A part of the Southwest 1/4 of Section 16 and the Northwest 1/4 of Section 21, T6N, R2E, SLB&M, U.S. Survey Huntsville District, Weber County, Utah September 2015





I have examined the financial guarantee and other documents associated with this subdivision plat, and in my opinion they conform with the County Ordinance applicable thereto and now in force and

Weber County Surveyor

Signed this , 2015.

Weber County Attorney

I hereby certify that the Weber County Surveyor's Office has reviewed this plat for mathematical correctness, section corner data, and for harmony with lines and monument on record in County Offices. The approval of this plat by the Weber County Surveyor does not relieve the licensed Land Surveyor who executed this plat from the responsibilities and/or liabilities associated therewith. Signed this

WEBER COUNTY SURVEYOR

day of , 2015.

Weber County Surveyor



WEBER COUNTY PLANNING COMMISSION APPROVAL

This is to certify that this subdivision plat was duly approved by the Weber County Planning Commission. Signed this , 2015. day of

Chairman, Weber County Planning Comission

WEBER COUNTY COMMISSION ACCEPTANCE

This is to certify that this subdivision plat, the

financial guarantee of public improvements associated

with this subdivision, thereon are hereby approved and

accepted by the commissioners of Weber County, Utah.

Chairman, Weber County Comission

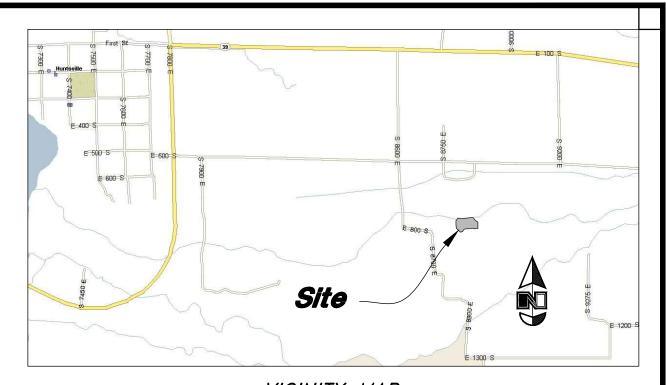
, 2015.

dedication of streets and other public ways and

day of

Attest:

Title:



VICINITY MAP Not to Scale

SURVEYOR'S CERTIFICATE

I, Andy Hubbard, do hereby certify that I am a Registered Professional Land Surveyor in the State of Utah, and that I hold Certificate No. 6242920 in accordance with Title 58, Chapter 22, o the Professional Engineers and Land Surveyors Licensing Act. I also certify that I have completed a survey of the property described hereon In accordance with Section 17-23-17 and that I have verified all measurements shown hereon this plat of River Ranch — 1st Amendment in Weber County, Utah and that it has been correctly drawn to the designated scale and is a true and correct representation of the following description of lands included in said subdivision, based on data compiled from records in the Weber County Recorder's Office. Monuments have been found or placed as represented on this plat.

S	Signed this day of, 2015.
6242920	
License No.	Andy Hubbard

BOUNDARY DESCRIPTION

A Part of River Ranch, Weber County, Utah being a Part of the Southwest Quarter and the Northwest Quarter of Section 21, Township 6 North, Range 2 East, Salt Lake Base and Meridian, U.S. Survey, Huntsville District Weber County, Utah and being more particularly described as

Beginning at the Southwest Corner of Lot 2 said River Ranch being 439.94 feet North 89°42'47" West and 30.80 feet Due North from the South Quarter Corner of said Section 16 and running thence eleven (11) courses along the Northerly of said Eagle Way South street as follows; (1) Southwesterly along the arc of a 55.00 foot Radius curve to the left a distance of 47.69 feet (Delta Angle equals 49°40'47", Center bears South 0°00'01" West, and Long Chord bears South 65°09'36" West 46.21 feet) to a point of curvature; (2) Southwesterly along the arc of a 30.00 foot Radius curve to the right a distance of 26.01 feet (Delta Angle equals 49°40'47". Center bears North 49°40'47" West, and Long Chord bears South 65°09'36" West 25.21 feet); (3) Due West 28.95 feet to a point of curvature; (4) Southwesterly along the arc of a 1025.00 foot Radius curve to the left a distance of 94.74 feet (Delta Angle equals 5°17'45", Center bears Due South, and Long Chord bears South 87°21'08" West 94.71 feet); (5) South 84°42'15" West 465.03 feet to a point of curvature; (6) Southwesterly along the arc of a 200.00 foot Radius curve to the left a distance of 237.67 feet (Delta Angle equals 68°05'12", Center bears South 5°17'45" East, and Long Chord bears South 50°39'39" West 223.93 feet); (7) South 16°37'03" West 25.14 feet to a point of curvature; (8) Southwesterly along the arc of a 75.00 foot Radius curve to the right a distance of 64.58 feet (Delta Angle equals 49°20'08", Center bears North 73°22'57" West, and Long Chord bears South 41°17'07" West 62.60 feet); (9) South 71° 50'40" West 115.32 feet; (10) South 72°00'03" West 48.34' to a point of curvature; (11) and Southwesterly along the arc of a 461.22 foot Radius curve to the left a distance of 12.64 feet (Delta Angle equals 1°34'15", Center bears South 17°58'54" East, and Long Chord bears South 71°08'34" West 12.64 feet) to the most Easterly Corner of Lot 7, said River Ranch; thence North 46°02'51" West 463.33 feet along the Easterly line of said lot 7; thence North 8°01'59" West 241.74 feet; thence North 8°00'02" West 78.94 feet to the Southeast corner of lot 9, said River Ranch; thence two (2) courses along the Easterly line of said lot 9 as follows; (1) Due North 306.19 feet; and (2) North 33°37'55" East 272.02 feet to the South line of Mountain Valley Meadows Subdivision, Weber County, Utah, thence South 86°44'00" East 450.05 feet along said South line; thence South 3°03'00" East 2.60 feet; thence North 82°53'54" East 802.87 feet; thence South 0°13'40" East 4.94 feet to a point on the arc of curve; thence Southeasterly along the arc of a 70.60 foot Radius curve to the right a distance of 53.51 feet (Delta Angle equals 43°25'38", Center bears South 7°06'42" West, and Long Chord bears South 61°10'29" East 52.24 feet); thence South 39°27'40" East 147.05 feet to the Northwest Corner of Lot 2, said River Ranch; thence two (2) courses along the West lines of said Lot 2 as follows; (1) South 17°03'12" West 399.45 feet; and (2) Due South 371.93 feet to the point of beginning.

Contains: 31.489 acres

NARRATIVE

This Plat and survey was requested by Mr. John Rhees for the purpose of amending Lots 1, 2 and 8 of River Ranch, Weber County, Utah.

The original survey was performed in 1984 for BKM Agricultural Development. A line bearing South 89°25'32" East between Southwest corner and

South quarter was used as the basis of bearings. The BKM Survey 1984 was honored and the basis of bearing has been rotated 0.2875 clockwise to match that survey.

Corners were monumented as depicted on this plat.

WEBER COUNTY ENGINEER

I hereby certify that the required public improvement standards and drawings for this subdivision conform with County standards and the amount of the financial guarantee is sufficient for the installation of these improvements.

Weber	County	Engineer	

ENTRY NO.	FEE
FIL	ED FOR RECORD
RECORDED	
IN BOOK_	OF OFF
RECORDS, PAGE	RECO
FOR	
	TY RECORDER
BY:	
DE	PUTY



GREAT BASIN 9