PLAT NOTES:

- I. THIS PLAT AMENDMENT IS SUBJECT TO ALL LEGALLY ENFORCEABLE RESTRICTIONS, RIGHTS AND LIMITATIONS SET FORTH IN THE PLAT NOTES THAT APPEAR ON THE SUMMIT EDEN PHASE IC (ENTRY# 2672945), INCLUDING CURRENTLY RECORDED AMENDMENTS, UNLESS OTHERWISE NOTED ON THIS PLAT.
- 2. SUMMIT EDEN PHASE IC AMENDMENT 10 IS LOCATED WITHIN THE NATURAL HAZARDS AREA. A GEOTECHNICAL AND GEOLOGIC INVESTIGATION HAS BEEN PERFORMED BY "IGES", DATED JANUARY 16, 2017, PROJECT #01628-022. THE FINAL REPORT IS AVAILABLE FOR PUBLIC REVIEW AT THE WEBER COUNTY PLANNING DIVISION OFFICE.

OWNER'S DEDICATION:

SMHG PHASE I, LLC ("DECLARANT), AS THE OWNER OF THE HEREIN DESCRIBED TRACT OF LAND, DOES HEREBY SET APART AND SUBDIVIDE THE SAME INTO LOTS AND PARCELS AS SHOWN HEREON, SUBJECT TO ALL OF THE RESTRICTIONS, RIGHTS AND LIMITATIONS SET FORTH IN THE PLAT NOTES, AND NAME SAID TRACT, TO BE KNOWN AS SUMMIT EDEN PHASE IC AMENDMENT 9

IN WITNESS WHEREOF, DECLARANT HAS EXECUTED THIS OWNER'S DEDICATION AS OF THE DAY ______ OF_____, 20_____.

SMHG PHASE I LLC, A DELAWARE LIMITED LIABILITY COMPANY BY: SMHG INVESTMENTS LLC, A DELAWARE LIMITED LIABILITY COMPANY, IT'S SOLE MEMBER

BY:	/	
NAME:	/	
TITLE:	,	

ACKNOWLEDGEMENT:

STATE OF UTAH __________, } S.S.

THE FOREGOING INSTRUMENT WAS ACKNOWLEDGED BEFORE ME THIS _____ DAY OF_____,

20_____ ____, THE AUTHORIZED SIGNATORY FOR SMHG INVESTMENTS LLC, THE SOLE MEMBER BY ____ OF SMHG PHASE I LLC.

	NOTARY	PUBLIC
--	--------	--------

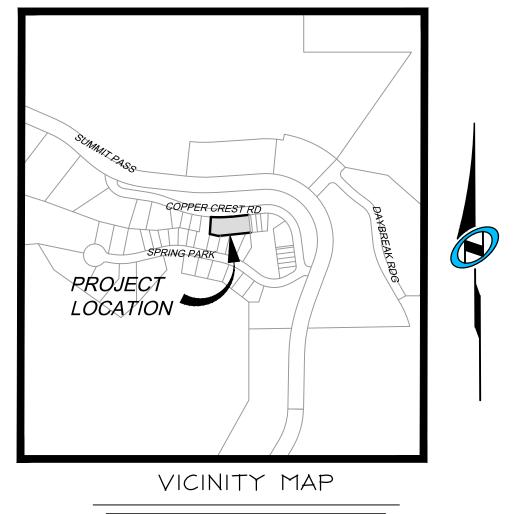
MY COMMISSION EXPIRES:

RESIDING IN:

OWNER	WEBER COUNTY ATTORNEY	
SMHG PHASE I, LLC 3632 N. WOLF CREEK DR, EDEN, UTAH 84310	I HAVE EXAMINED THE FINANCIAL GUARANTEE AND OTHER DOCUMENTS ASSOCIATED WITH THIS SUBDIVISION PLAT AND IN MY OPINION THEY CONFORM WITH THE COUNTY ORDINANCE APPLICABLE THERETO AND NOW IN FORCE AND AFFECT. SIGNED THIS DAY OF, 20	I HEREBY CERTIFY TH REVIEWED THIS PLAT HAVE BEEN SATISFIEL COUNTY SURVEYOR D EXECUTED THIS PLAT ASSOCIATED THEREW SIGNED THIS

SUMMIT EDEN PHASE IC, AMENDMENT IO AMENDING LOT 124 THROUGH LOT 130, CA"A" AND CA"B" OF THE SUMMIT EDEN PHASE IC AMENDMENT 4

LOCATED IN THE NORTHEAST CORNER OF SECTION 8, TOWNSHIP 7 NORTH, RANGE 2 EAST, SALT LAKE BASE & MERIDIAN, WEBER COUNTY, UTAH MARCH 2024



N.T.S.

Fix tie data and north quarter corner I believe your tie is coming off the northwest corner not the north quarter of section 8 per amendment 4

WEBER COUNTY SURVEYOR

THAT THE WEBER COUNTY SURVEYOR'S OFFICE HAS LAT AND ALL CONDITIONS FOR APPROVAL BY THIS OFFICE SFIED. THE APPROVAL OF THIS PLAT BY THE WEBER OR DOES NOT RELIEVE THE LICENSED LAND SURVEYOR WHO AMOUNT OF THE FINANCIAL GUARANTEE IS SUFFICIENT FOR 20_____ PLAT FROM THE RESPONSIBILITIES AND/OR LIABILITIES REWITH.

_____ DAY *O*F _____, 20____.

SIGNATURE

WEBER COUNTY ENGINEER

HEREBY CERTIFY THAT THE REQUIRED PUBLIC

THE INSTALLATION OF THESE IMPROVEMENTS.

IMPROVEMENT STANDARDS AND DRAWINGS FOR THIS

SIGNED THIS _____ DAY OF _____, 20 ____.

SUBDIVISION CONFORM WITH COUNTY STANDARDS AND THE COMMISSION ON THIS _____ DAY OF _____

CHAIRMAN-WEBER COUNTY PLANNING COMMISSION

SURVEYOR'S CERTIFICATE

I, NATHAN CHRISTENSEN, DO HEREBY CERTIFY THAT I AM A REGISTERED PROFESSIONAL LAND SURVEYOR AND HOLD A LICENSE IN THE STATE OF UTAH IN ACCORDANCE WITH TITLE 58, CHAPTER 22, PROFESSIONAL ENGINEERS AND PROFESSIONAL LAND SURVEYORS ACT, AND THAT I HAVE COMPLETED A SURVEY OF THE PROPERTY DESCRIBED ON THIS PLAT IN ACCORDANCE WITH SECTION 17-23-17 AND HAVE VERIFIED ALL MEASUREMENTS AND HAVE PLACED MONUMENTS AS REPRESENTED ON THIS PLAT, IN ACCORDANCE WITH STATE CODE AND COUNTY ORDINANCE WCO 106-1-8(C)(2), AND THAT THIS PLAT, SUMMIT EDEN PHASE IC, AMENDMENT 10, IN WEBER COUNTY, UTAH, HAS BEEN DRAWN CORRECTLY TO THE DESIGNATED SCALE AND IS A TRUE AND CORRECT REPRESENTATION OF THE HEREON DESCRIBED LANDS, BASED UPON DATA COMPILED FROM RECORDS IN THE WEBER COUNTY RECORDER'S OFFICE AND FROM SAID SURVEY MADE ON THE GROUND. I FURTHER CERTIFY THAT THE REQUIREMENTS OF APPLICABLE STATUTES AND ORDINANCES OF WEBER COUNTY CONCERNING ZONING REQUIREMENTS REGARDING LOT MEASUREMENTS HAVE BEEN COMPLIED WITH.



NATHAN CHRISTENSEN PROFESSIONAL LAND SURVEYOR UTAH CERTIFICATE NO. 10175991

LEGAL DESCRIPTION

ALL OF LOT 124, LOT 125, LOT 126, LOT 127, LOT 128, LOT 129, LOT 130, CA"A", AND CA"B" OF THE SUMMIT EDEN PHASE IC AMENDMENT 4 SUBDIVISION AS RECORDED AND ON FILE WITH THE WEBER COUNTY RECORDERS OFFICE.

MORE PARTICULARLY DESCRIBED AS FOLLOWS:

BEGINNING AT A POINT ON THE SOUTHERLY RIGHT OF WAY LINE OF COPPER CREST ROAD, SAID POINT BEING SOO°45'10E 626.92 FEET AND EAST 3693.42 FEET FROM THE NORTH QUARTER CORNER OF SECTION & T.7N., R.2E., S.L.B. #M., (BASIS-OF-BEARING IS N89°55'51"W ALONG THE LINE BETWEEN THE NORTHEAST CORNER OF SECTION 1, T.7N., R.IE., S.L.B. \$M. AND THE SET WEBER COUNTY MONUMENT ON THE INTERSECTION OF THE WEBER / CACHE COUNTY LINE AND THE SECTION LINE), THENCE ALONG SAID SOUTHERLY LINE ALONG A CURVE TO THE LEFT HAVING A RADIUS OF 518.00 FEET, THROUGH A CENTRAL ANGLE OF 09"39'20" (CHORD BEARING AND DISTANCE OF N88"53'31"E 87.19 FEET) FOR AN ARC DISTANCE OF 87.29 FEET; THENCE CONTINUING ALONG SAID SOUTHERLY LINE N84°03'51"E 80.68 FEET; THENCE S05°59'36"E 75.00 FEET; THENCE S84°03'51"W 144.07 FEET; THENCE N77°52'47" W 37.44'; THENCE N03°43'11"E 71.75 FEET TO THE POINT OF BEGINNING.

CONTAINING 13,140 S.F. OR 0.302 AC.

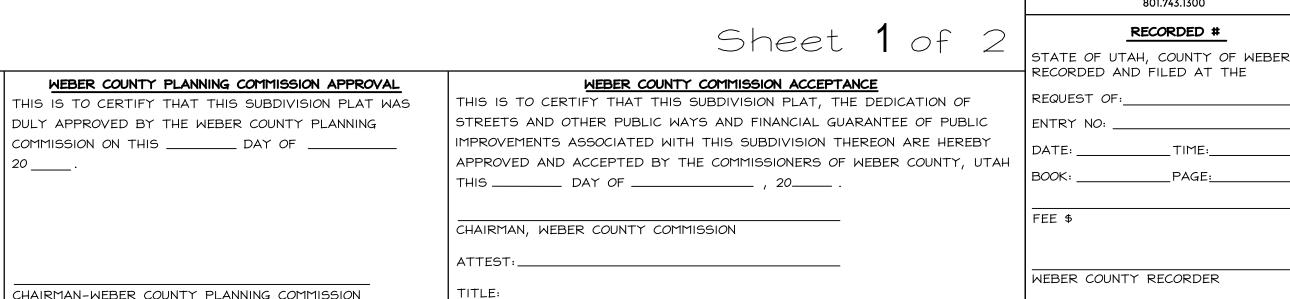
SURVEYOR'S NARRATIVE:

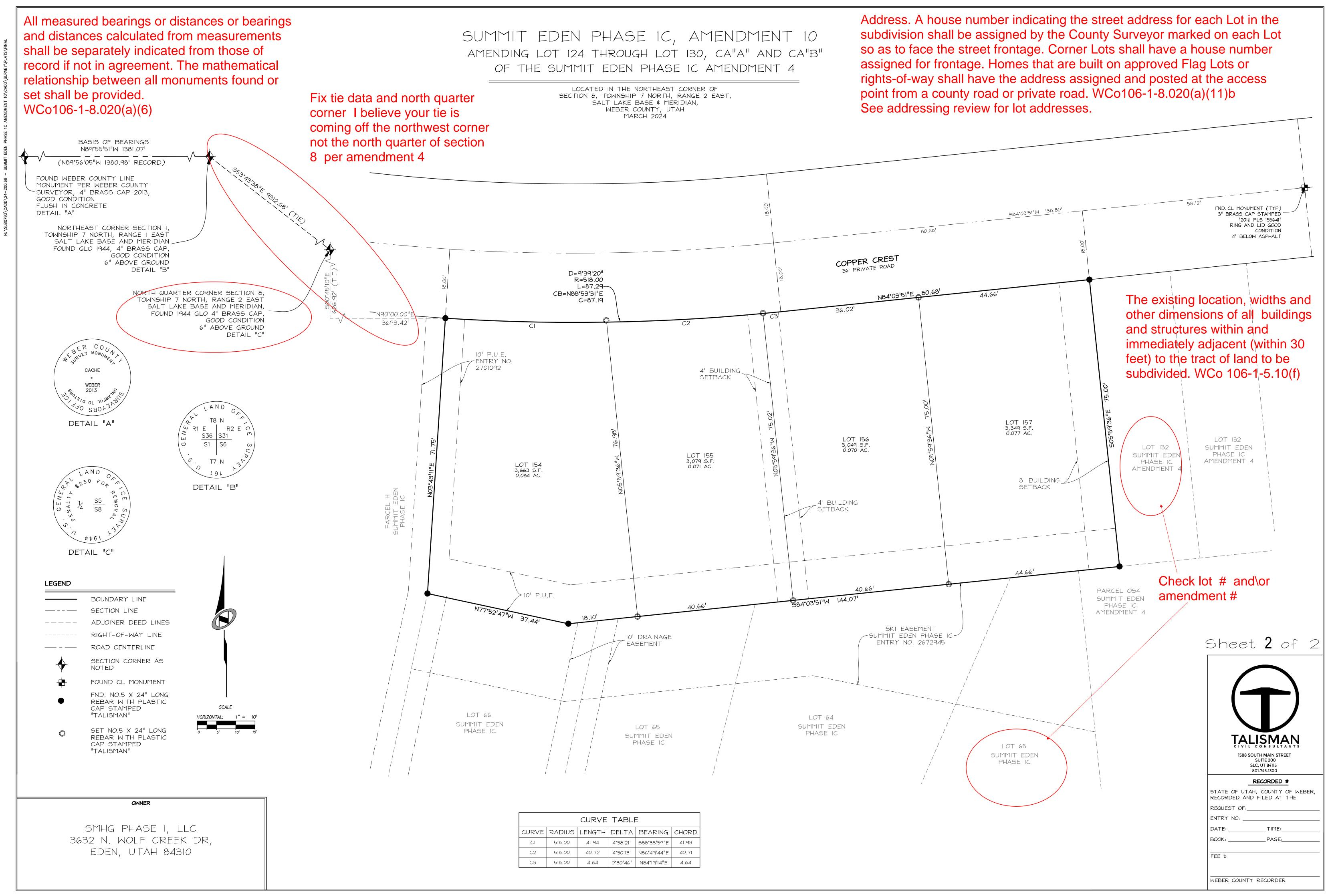
I. THE PURPOSE FOR THIS SURVEY AND PLAT IS TO COMBINE LOT 124, LOT 125, LOT 126, LOT 127, LOT 128, LOT 129, LOT 130, CA"A", AND CA"B" OF SUMMIT EDEN PHASE I C AMENDMENT4 INTO FOUR LOTS.

2. THE BASIS-OF-BEARING FOR THIS PLAT IS N 89°55'51"W ALONG THE NORTH SECTION LINE BETWEEN THE NORTHEAST CORNER OF SECTION 1, T.7N., R.IE., S.L.B. #M., AND A FOUND WEBER COUNTY MONUMENT AT THE INTERSECTION OF THE WEBER/CACHE COUNTY LINE AND SAID SECTION SECTION LINE. (THIS BEARING DIFFERS FROM THE WEBER COUNTY SURVEYOR'S BEARING BY 00°00'14" AS SHOWN ON THE COUNTY LINE DECLARATION RECORD PLAT BOOK 74, PAGE 64.)

3. THE BOUNDARY LINES WERE SET BY THE EXISTING PLATS OF SUMMIT EDEN PHASE IC, AMENDMENT 4 SUBDIVISION. THE LOCATION OF SAID PLATS WERE DETERMINED BY THE FOUND CENTERLINE MONUMENTS IN SUMMIT PASS, COPPER CREST, AND SPRING PARK, AND SECTION CORNER MONUMENTS AS REFERENCED ON EXISTING PLAT. FOUND SURVEY MONUMENT USED ARE SHOWN HEREON.

IS88 SOUTH MAIN STREET SUITE 200 SLC, UT 84115 801.743.1300
RECORDED #
STATE OF UTAH, COUNTY OF WEBER, RECORDED AND FILED AT THE
REQUEST OF:
ENTRY NO:
DATE:TIME:
B00K:PAGE:
FEE \$





CURVE TABLE								
CURVE	RADIUS	LENGTH	DELTA	BEARING	CHORD			
CI	518.00	41.94	4°38'21"	588°35'59"E	41.93			
C2	518.00	40.72	4°30'13"	N86°49'44"E	40.71			
C3	518.00	4.64	0°30'46"	N84°19'14"E	4.64			