| | | REAS | LOT AF | |
|--|---------------------------------|------------------------|---------------------------------|--------------------|
| | AREA | LOT# | AREA | LOT# |
| | 11,474.95 SQ FT (0.26 ACRES) | LOT 13 | 16,097.40 SQ FT (0.37 ACRES) | LOT 1 |
| FRONT | 10,662.21 SQ FT (0.25 ACRES) | LOT 14 | 34,648.33 SQ FT (0.80 ACRES) | LOT 2 |
| SIDE SE | 10,662.92 SQ FT (0.25 ACRES) | LOT 15 | 13,950.94 SQ FT (0.32 ACRES) | LOT 3 |
| REAR S | 10,663.60 SQ FT (0.25 ACRES) | LOT 16 | 12,349.75 SQ FT (0.28 ACRES) | LOT 4 |
| FRONT | 10,664.33 SQ FT (0.25 ACRES) | LOT 17 | 12,348.80 SQ FT (0.28 ACRES) | LOT 5 |
| LA | 10,665.04 SQ FT (0.25 ACRES) | LOT 18 | 12,825.42 SQ FT (0.29 ACRES) | LOT 6 |
| TOTAL GRO (ACRES) | 10,665.74 SQ FT (0.25 ACRES) | LOT 19 | 13,160.3 SQ FT (0.30 ACRES) | LOT 7 |
| MINIMUM LO (ACRES) | 10,666.45 SQ FT (0.25 ACRES) | LOT 20 | 13,196.17 SQ FT (0.30 ACRES) | LOT 8 |
| TOTAL NUM RIGHT OF V (ACRES) | 10,662.80 SQ FT (0.25 ACRES) | LOT 21 | 13,196.17 SQ FT (0.30 ACRES) | LOT 9 |
| (- , | 11,095.40 SQ FT (0.26 ACRES) | LOT 22 | 13,196.17 SQ FT (0.30 ACRES) | LOT 10 |
| | 11,335.69 SQ FT (0.26 ACRES) | LOT 23 | 13,170.00 SQ FT (0.30 ACRES) | LOT 11 |
| | 11,336.49 SQ FT (0.26 ACRES) | LOT 24 | 13,205.30 SQ FT (0.30 ACRES) | LOT 12 |
| | 16,316.97 SQ FT (0.37 ACRES) | LOT 25 | | |
| 36.0' | | | 30.0' | 4 |
| 2.0' | 18.0' | 18.0' | 5.0' | 1.0' |
| | -2.0% | -2.0% | | |
| CURB AND GUTTER APWA 205.2 'TYPE G' | | 71 71 71 200.2 111 2 0 | | SIDEWA |
| RKSTRIP — | PAR | CENTERLINE - | PARKSTRIP | APWA 23 EDGE OF |
| 1 | ROSS SECTION | 1 TYPICAL 66' C | -WAY | RIGHT-OF |

TYP. PUE & **SETBACKS**

30.0'

LOT 12

S89°12'06"E 326.50'

LOT 14

LOT 15

PROPERTY ZONE: R-1-6

30.0 FT **SETBACK**

12.0 FT ETBACK

ETBACK 30.0 FT R SIDE SETBACK 30.0 FT

PUE & DE 10 FT

ND USE TABLE

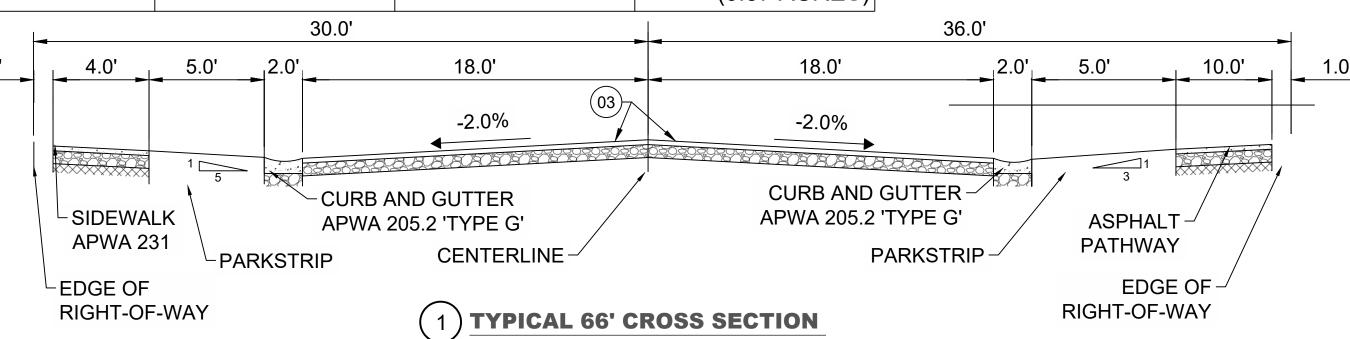
OSS ACREAGE 435,947 SQ FT

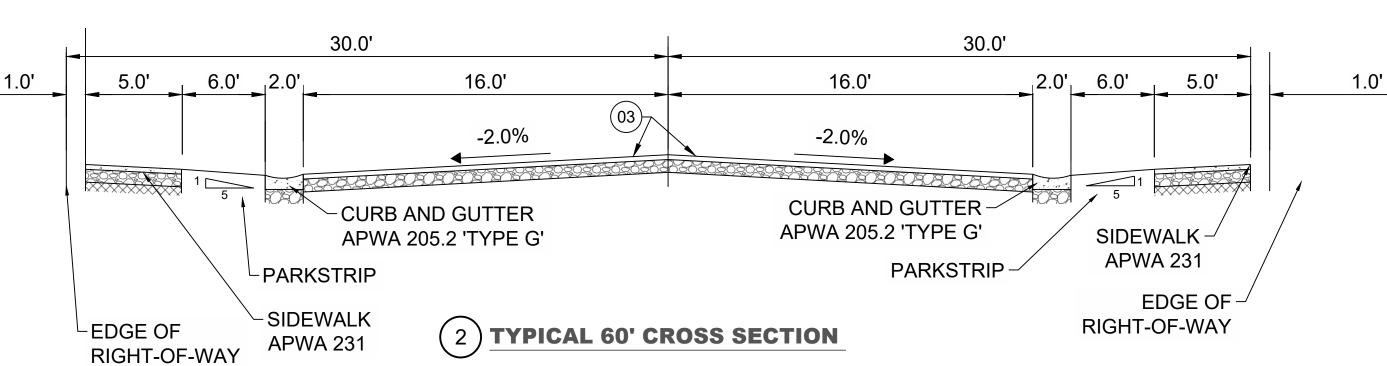
(10.00 ACRES)

OT SIZE 14,000 SQ FT (0.32 ACRES)

IBER OF LOTS 25 LOTS

VAY AREA 103,230 SQ FT (2.37 ACRES)

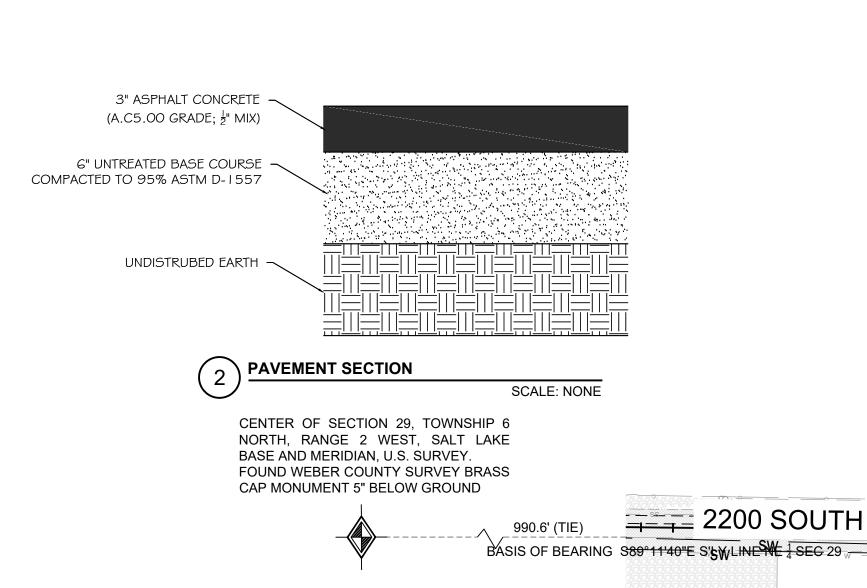


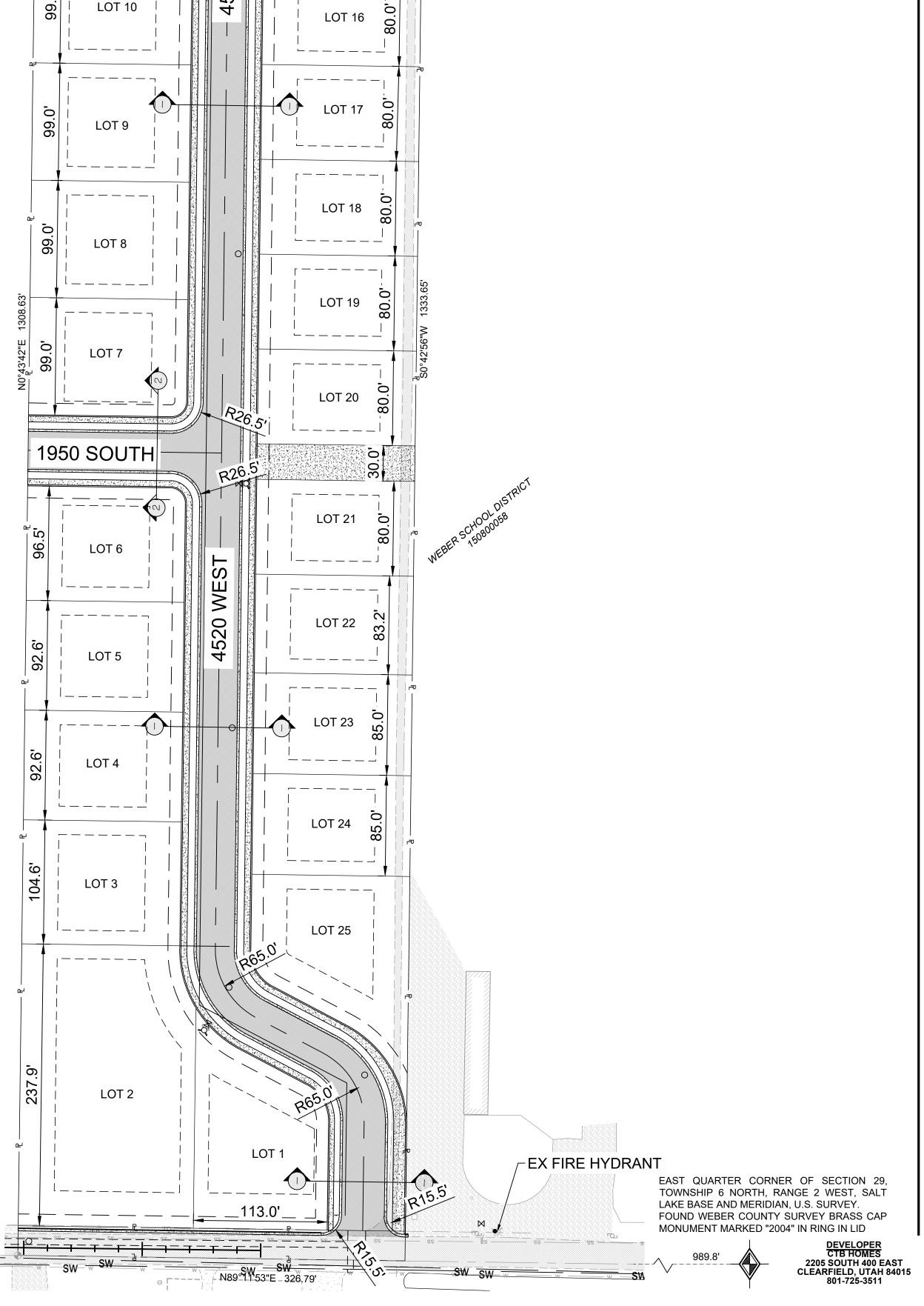


CAUTION: NOTICE TO CONTRACTOR

THE CONTRACTOR IS SPECIFICALLY CAUTIONED THAT THE LOCATION AND/OR ELEVATION OF EXISTING UTILITIES AS SHOWN ON THESE PLANS IS BASED ON RECORDS OF THE VARIOUS UTILITY COMPANIES AND, WHERE POSSIBLE, MEASUREMENTS TAKEN IN THE FIELD. THE INFORMATION IS NOT TO BE RELIED ON AS BEING EXACT OR COMPLETE. THE CONTRACTOR MUST CALL THE LOCAL UTILITY LOCATION CENTER AT LEAST 48 HOURS BEFORE ANY EXCAVATION TO REQUEST EXACT FIELD LOCATIONS OF THE UTILITIES. IT SHALL BE THE RESPONSIBILITY OF THE CONTRACTOR TO RELOCATE ALL EXISTING UTILITIES WHICH CONFLICT WITH THE PROPOSED IMPROVEMENTS SHOWN ON THE PLANS. IF A CONFLICT IS IDENTIFIED, THE ENGINEER OF RECORD SHOULD BE CONTACTED IMMEDIATELY, PRIOR TO ANY FURTHER WORK BEING DONE RELATED TO THE ISSUE. CONTRACTOR IS TO BEGIN CONSTRUCTION AT LOW SIDE OF ALL GRAVITY LINES.

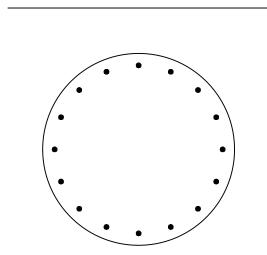






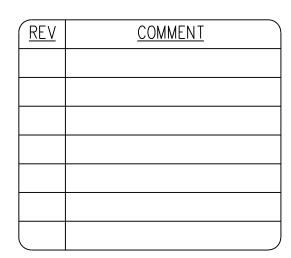


1246 E Driggs Ave SLC, UT 84106 isaac@irecivil.com (801) 860-2191



SUBDIVISION R

CLIENT CONTACT NAME: CHAD BUCK ADDRESS: 2205 SOUTH 400 EAST **CLEARFIELD, UTAH 84015** PHONE: (801) 725-3511 EMAIL: CTBHOMES19@GMAIL.COM



SHEET NO.

C200