23 24

T6N R2E

1982

MONUMEN<sup>-</sup>

DETAIL 1

(NOT TO SCALE)



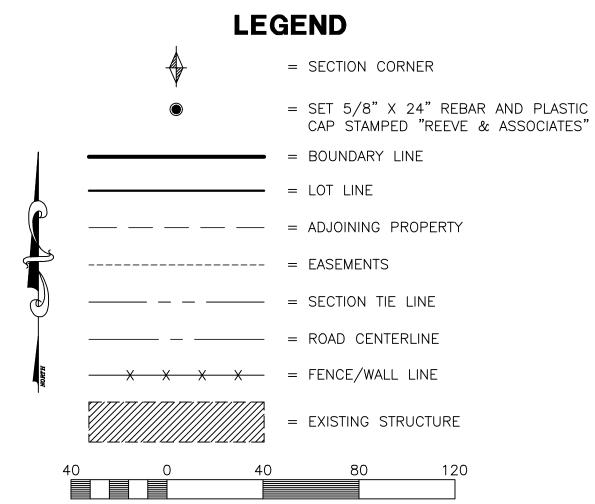
VICINITY MAP (NOT TO SCALE)

## **BOUNDARY DESCRIPTION**

ALL OF LOTS 18 AND 19 OF SHADOW OAKS SUBDIVISION NO. 3 ACCORDING TO THE OFFICIAL PLAT THEREOF ON RECORD IN THE OFFICE OF THE WEBER COUNTY RECORDER BEING LOCATED IN THE PART OF THE NORTHEAST QUARTER OF SECTION 26, TOWNSHIP 5 NORTH, RANGE 1 WEST, SALT LAKE BASE AND MERIDIAN, U.S. SURVEY. MORE PARTICULARLY DESCRIBED AS FOLLOWS:

BEGINNING AT A POINT, SAID POINT BEING SO0°29'50"E 350.74 FEET FROM THE NORTHEAST CORNER OF SAID SECTION 26; THENCE S00°29'53"E 452.17 FEET; THENCE N89°38'37"W 433.85 FEET TO THE EAST LINE OF LOT 17 OF SHADOW OAKS SUBDIVISION NO. 3; THENCE N13°37'53"E ALONG SAID EAST LINE, 176.17 FEET; THENCE ALONG A NON-TANGENT CURVE TURNING TO THE LEFT WITH A RADIUS OF 45.00 FEET, AN ARC LENGTH OF 93.37 FEET, A DELTA ANGLE OF 118°52'38", A CHORD BEARING OF N54°18'48"E, AND A CHORD LENGTH OF 77.50 FEET; THENCE ALONG A REVERSE CURVE TURNING TO THE RIGHT WITH A RADIUS OF 29.36 FEET, AN ARC LENGTH OF 28.18 FEET, A DELTA ANGLE OF 54°59'52", A CHORD BEARING OF N21°44'07"E, AND A CHORD LENGTH OF 27.11 FEET; THENCE ALONG A COMPOUND CURVE TURNING TO THE RIGHT WITH A RADIUS OF 307.96 FEET, AN ARC LENGTH OF 192.27 FEET, A DELTA ANGLE OF 35°46'19", A CHORD BEARING OF N66°28'55"E, AND A CHORD LENGTH OF 189.17 FEET; THENCE N84°22'04"E 25.39 FEET; THENCE ALONG A TANGENT CURVE TURNING TO THE LEFT WITH A RADIUS OF 129.39 FEET, AN ARC LENGTH OF 191.64 FEET, A DELTA ANGLE OF 84°51'44", A CHORD BEARING OF N41°56'13"E, AND A CHORD LENGTH OF 174.60 FEET TO THE POINT OF BEGINNING

CONTAINING 117552 SQUARE FEET OR 2.698 ACRES MORE OR LESS.



Scale: 1'' = 40'

## CURVE TABLE

	#	RADIUS	ARC LENGTH	CHORD LENGTH	TANGENT	CHORD BEARING	DELTA ANGLE
[	C1	45.00'	93.37'	77.50'	76.21'	N54°18'48"E	118°52'38"
[	C2	29.36'	28.18'	27.11'	15.28'	N21°44'07"E	54°59'52"
	C3	307.96'	192.27'	189.17'	99.39 <b>'</b>	N66°28'55"E	35°46'19"
[	C4	129.39'	191.64'	174.60'	118.28'	N41°56'13"E	84°51'44"
	C5	45.00'	65.54'	59.90'	40.13 <b>'</b>	N72°01'32"E	83°27'10"
[	C6	45.00'	27.82'	27.38'	14.37'	N12°35'13"E	35°25'28"


WEBER COUNTY PLANNING	WEBER COUNTY ENGINEER	WEBE
COMMISSION APPROVAL THIS IS TO CERTIFY THAT THIS SUBDIVISION PLAT WAS DULY APPROVED BY THE WEBER COUNTY PLANNING COMMISSION. SIGNED THIS DAY OF, 20	I HEREBY CERTIFY THAT THE REQUIRED PUBLIC IMPROVEMENT STANDARDS AND DRAWINGS FOR THIS SUBDIVISION CONFORM WITH THE COUNTY STANDARDS AND THE AMOUNT OF THE FINANCIAL GUARANTEE IS SUFFICIENT FOR THE INSTALLATION OF THESE IMPROVEMENTS.	THIS IS DEDICA FINANC ASSOC APPRO WEBER SIGNEE 20
CHAIRMAN, WEBER COUNTY PLANNING COMMISSION	WEBER COUNTY ENGINEER	

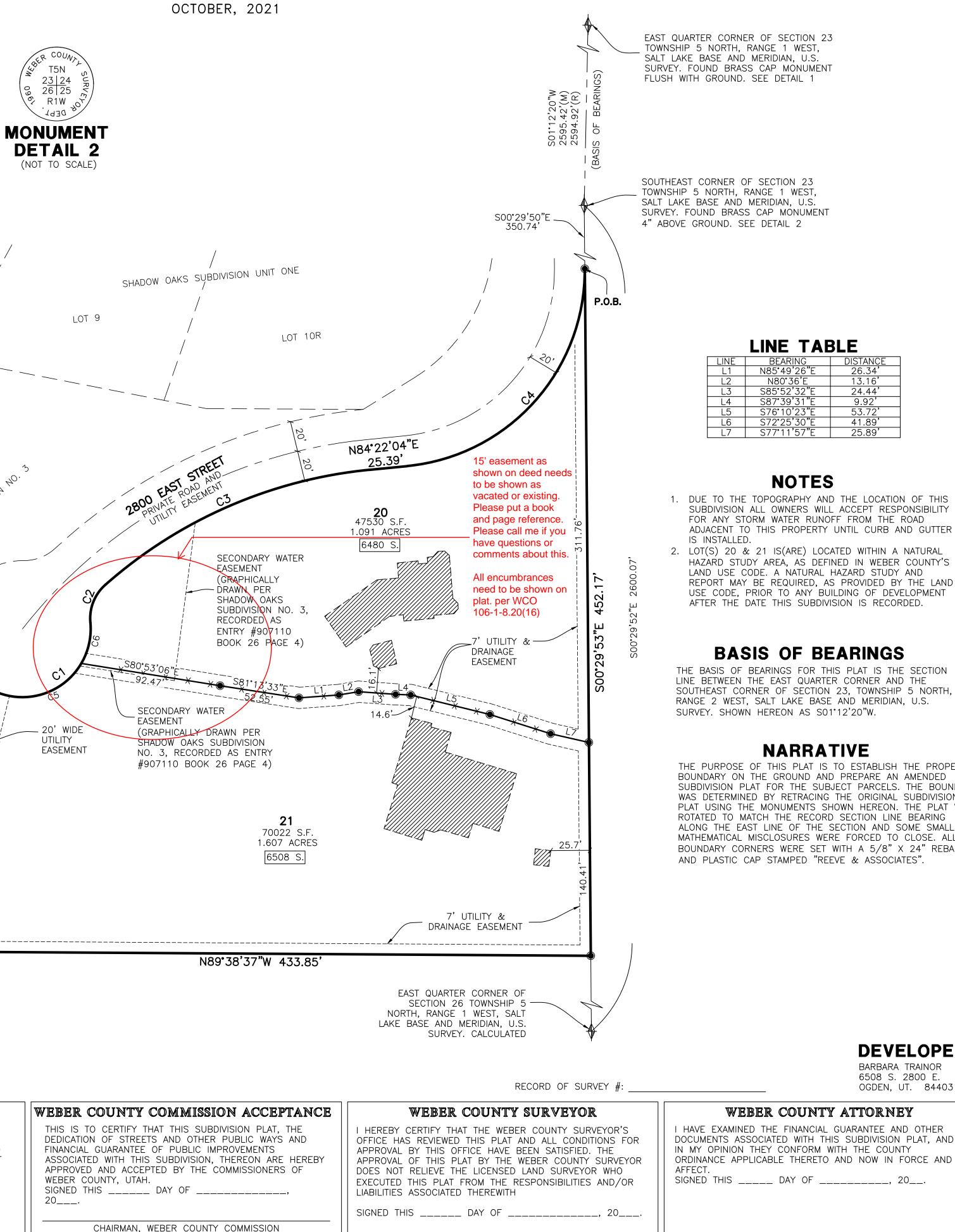
\_\_\_\_\_

T5N

DEPT

## SHADOW OAKS SUBDIVISION NO. 3, 1ST AMENDMENT





WEBER COUNTY SURVEYOR

ATTEST

TITLE

	SURVEYOR'S CER	TIFICATE					
	I, TREVOR J. HATCH, DO HEREBY CERTIFY THAT I A THE STATE OF UTAH IN ACCORDANCE WITH TITLE 5 ENGINEERS AND LAND SURVEYORS ACT; AND THAT PROPERTY DESCRIBED ON THIS PLAT IN ACCORDAN VERIFIED ALL MEASUREMENTS, AND HAVE PLACED M PLAT, AND THAT THIS PLAT OF SHADOW OAKS SUB WEBER COUNTY, UTAH, HAS BEEN DRAWN CORRECT TRUE AND CORRECT REPRESENTATION OF THE HER SUBDIVISION, BASED UPON DATA COMPILED FROM F RECORDER'S OFFICE AND FROM SAID SURVEY MADE CERTIFY THAT THE REQUIREMENTS OF ALL APPLICAT WEBER COUNTY, CONCERNING ZONING REQUIREMENT BEEN COMPLIED WITH. SIGNED THIS DAY OF UTAH LICENSE NUMBER	8, CHAPTER 22, PROFESSIONAL I HAVE COMPLETED A SURVEY OF THE CE WITH SECTION 17–23–17 AND HAVE MONUMENTS AS REPRESENTED ON THIS <b>DIVISION NO. 3. 1ST AMENDMENT</b> IN TLY TO THE DESIGNATED SCALE AND IS A EIN DESCRIBED LANDS INCLUDED IN SAID RECORDS IN THE <b>WEBER COUNTY</b> E BY ME ON THE GROUND, I FURTHER BLE STATUTES AND ORDINANCES OF TS REGARDING LOT MEASUREMENTS HAVE					
ISTANCE	<b>OWNERS DEDICATION AND CERTIFICATION</b> WE THE UNDERSIGNED OWNERS OF THE HEREIN DESCRIBED TRACT OF LAND, DO HEREBY SET APART AND SUBDIVIDE THE SAME INTO LOTS AS SHOWN ON THE PLAT AND NAME SAID TRACT <b>SHADOW OAKS SUBDIVISION NO. 3. 1ST AMENDMENT</b> , AND DO HEREBY DEDICATE TO PUBLIC USE ALL THOSE PARTS OR PORTIONS OF SAID TRACT OF LAND DESIGNATED AS STREETS, THE SAME TO BE USED AS PUBLIC THOROUGHFARES AND ALSO TO GRANT AND DEDICATE A PERPETUAL RIGHT AND EASEMENT OVER, UPON AND UNDER THE LANDS DESIGNATED HEREON AS PUBLIC UTILITY AND STORM DRAIN EASEMENTS, THE SAME TO BE USED FOR THE INSTALLATION MAINTENANCE AND OPERATION OF PUBLIC UTILITY SERVICE LINE, STORM DRAINAGE FACILITIES, IRRIGATION CANALS OR FOR THE PERPETUAL PRESERVATION OF WATER CHANNELS IN THEIR NATURAL STATE WHICHEVER IS APPLICABLE AS MAY BE AUTHORIZED BY THE GOVERNING AUTHORITY, WITH NO BUILDINGS OR STRUCTURES BEING ERECTED WITHIN SUCH EASEMENTS.						
26.34' 13.16' 24.44'	SIGNED THIS DAY OF	, 20					
9.92' 53.72' 41.89' 25.89'							
	DANIEL PUSTY	JERRY A WRIGHT					
E LOCATION OF THIS CEPT RESPONSIBILITY ROM THE ROAD	BARBARA TRAINOR	SALLY H WRIGHT					
IL CURB AND GUTTER WITHIN A NATURAL	ACKNOWLEDGMENT						
IN WEBER COUNTY'S RD STUDY AND OVIDED BY THE LAND G OF DEVELOPMENT IS RECORDED.	STATE OF UTAH  )ss.    COUNTY OF						
RINGS LAT IS THE SECTION DRNER AND THE TOWNSHIP 5 NORTH,	COMMISSION EXPIRES	NOTARY PUBLIC					
) MERIDIAN, U.S. 20"W.	ACKNOWLEDGMENT						
/E							
ESTABLISH THE PROPERTY	STATE OF UTAH )SS. COUNTY OF )						
PARCELS. THE BOUNDARY ORIGINAL SUBDIVISION HEREON. THE PLAT WAS	BEFORE ME, THE UNDERSIGNED NOTARY PUBLIC, (AND)						
CTION LINE BEARING ON AND SOME SMALL ORCED TO CLOSE. ALL A 5/8" X 24" REBAR & ASSOCIATES".	AND OF SAI SIGNED THE ABOVE OWNER'S DEDICATION AND CER IN BEHALF OF SAID CORPORATION FOR THE PURPC	TIFICATION FREELY, VOLUNTARILY, AND					
	COMMISSION EXPIRES	NOTARY PUBLIC					
		Project Info.					
		Surveyor: <u>T. HATCH</u>					
	Roo Roo	Designer: <u>E. ROCHE</u> Begin Date:					
	RA Ree & Associat	$\begin{array}{c c} & & \\ & &$					
<b>DEVELOPER:</b> BARBARA TRAINOR	C    Associa      5160 S 1500 W, RIVERDAL      TEL: (801) 621–3100 FAX: (801) 621						
6508 S. 2800 E. OGDEN, UT. 84403							
	WEBER-MORGAN HEALTH DEPARTME						
UBDIVISION PLAT, AND	I HEREBY CERTIFY THAT THE SOILS, PERCOLATION RAT AND SITE CONDITIONS FOR THIS SUBDIVISION HAVE BE INVESTIGATED BY THIS OFFICE AND ARE APPROVED FO	EEN    And Recorded,					

ON-SITE WASTEWATER DISPOSAL SYSTEMS.

SIGNED THIS \_\_\_\_\_ DAY OF \_\_\_\_\_, 20\_\_.

DIRECTOR. WEBER-MORGAN HEALTH DEPARTMENT

Of The Official Records, Page

Weber County Recorder

Recorded For: