

⁰⁴10^{d00m}E

FLOOD HAZARD INFORMATION

NOTES TO USERS

For information and questions about this Flood Insurance Rate Map (FIRM), available products associated

with this FIRM, including historic versions, the current map date for each FIRM panel, how to order

products, or the National Flood Insurance Program (NFIP) in general, please call the

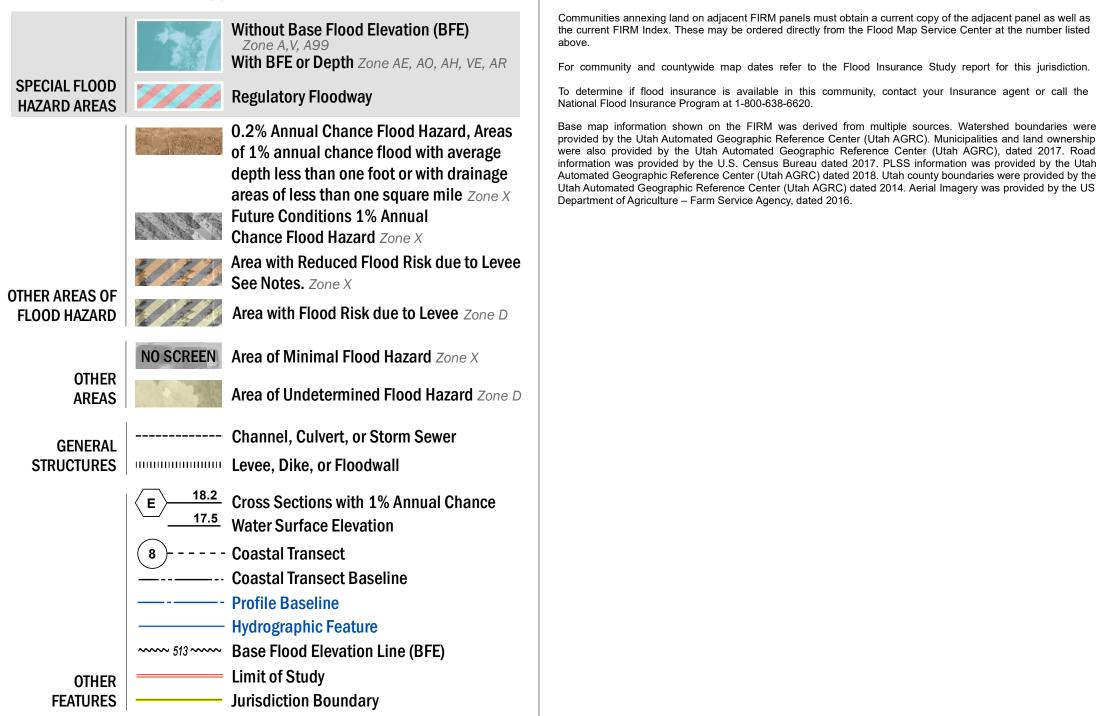
FEMA Mapping and Insurance eXchange at 1-877-FEMA-MAP (1-877-336-2627) or visit the FEMA Flood

Map Service Center website at https://msc.fema.gov. Available products may include previously

issued Letters of Map Change, a Flood Insurance Study Report, and/or digital versions of this map.

Many of these products can be ordered or obtained directly from the website.

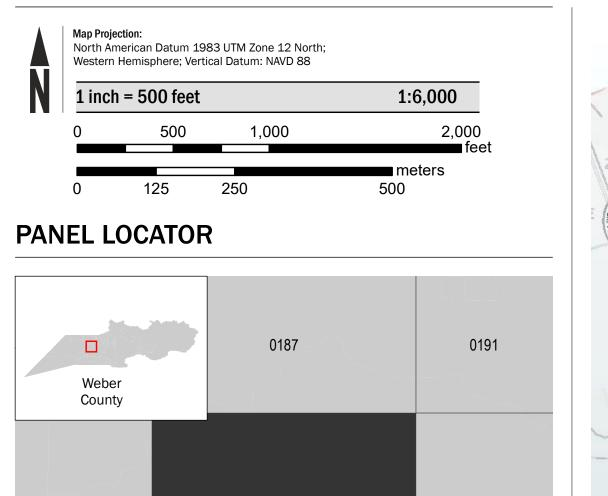
SEE FIS REPORT FOR DETAILED LEGEND AND INDEX MAP FOR FIRM PANEL LAYOUT THE INFORMATION DEPICTED ON THIS MAP AND SUPPORTING DOCUMENTATION ARE ALSO AVAILABLE IN DIGITAL FORMAT AT HTTPS://MSC.FEMA.GOV



SCALE

0188

0401

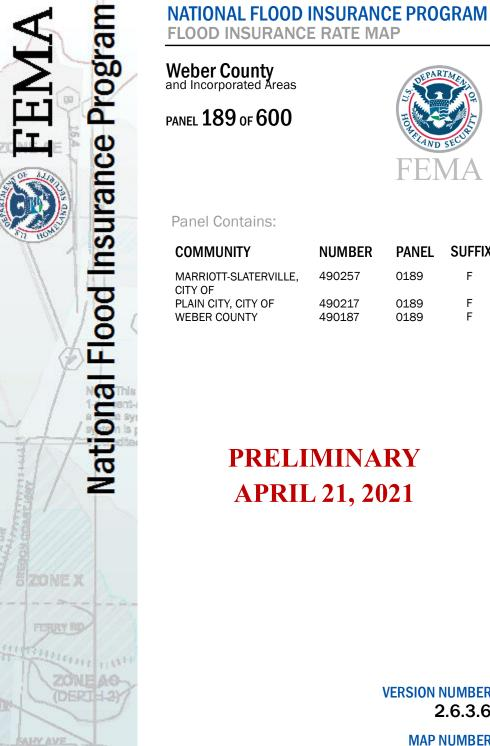


0189

0402

0193

0406





Panel Contains:

COMMUNITY	NUMBER	PANEL	SUFFI
MARRIOTT-SLATERVILLE, CITY OF	490257	0189	F
PLAIN CITY, CITY OF WEBER COUNTY	490217 490187	0189 0189	F F

PRELIMINARY APRIL 21, 2021

VERSION NUMBER 2.6.3.6

MAP NUMBER 49057C0189F

MAP REVISED