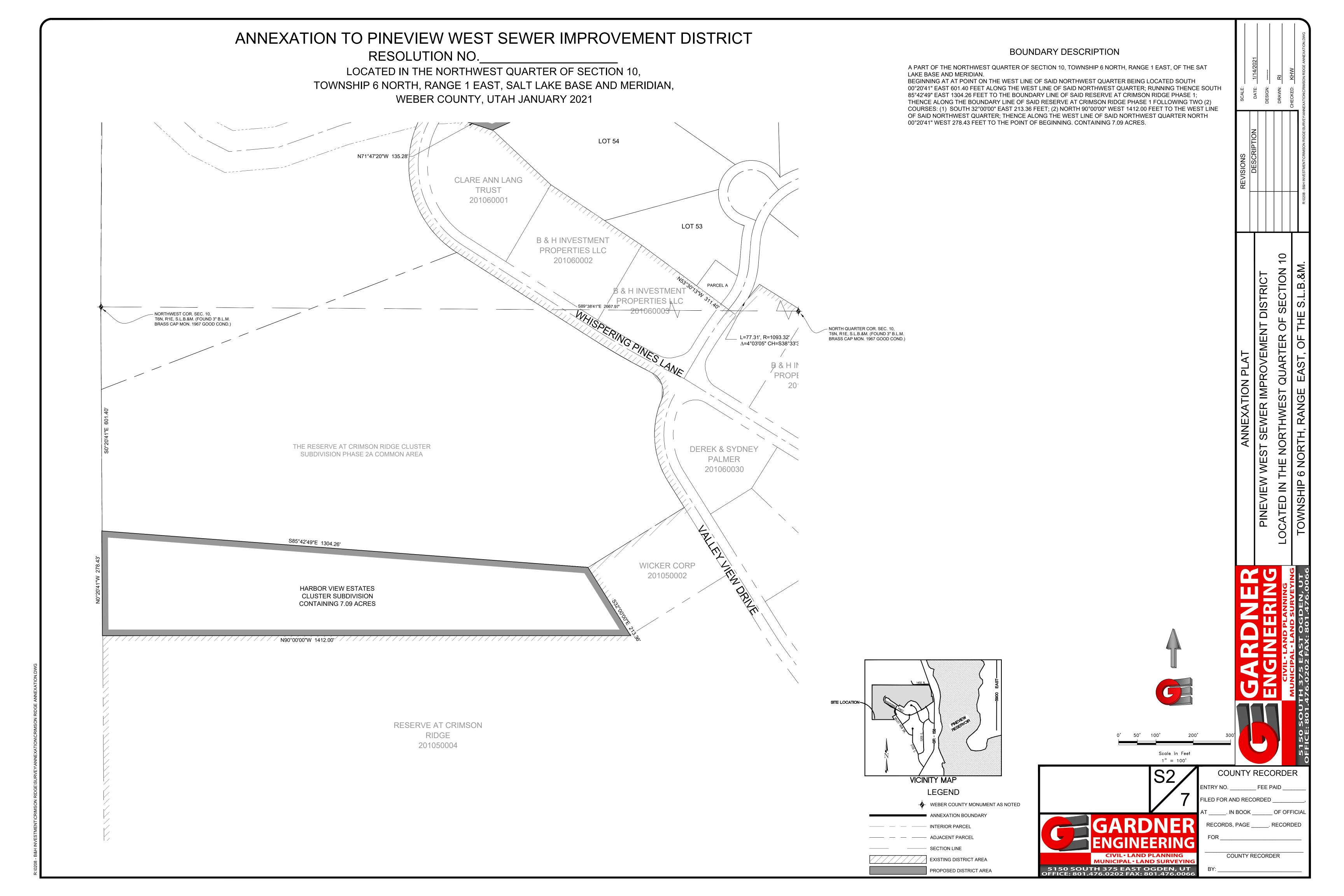
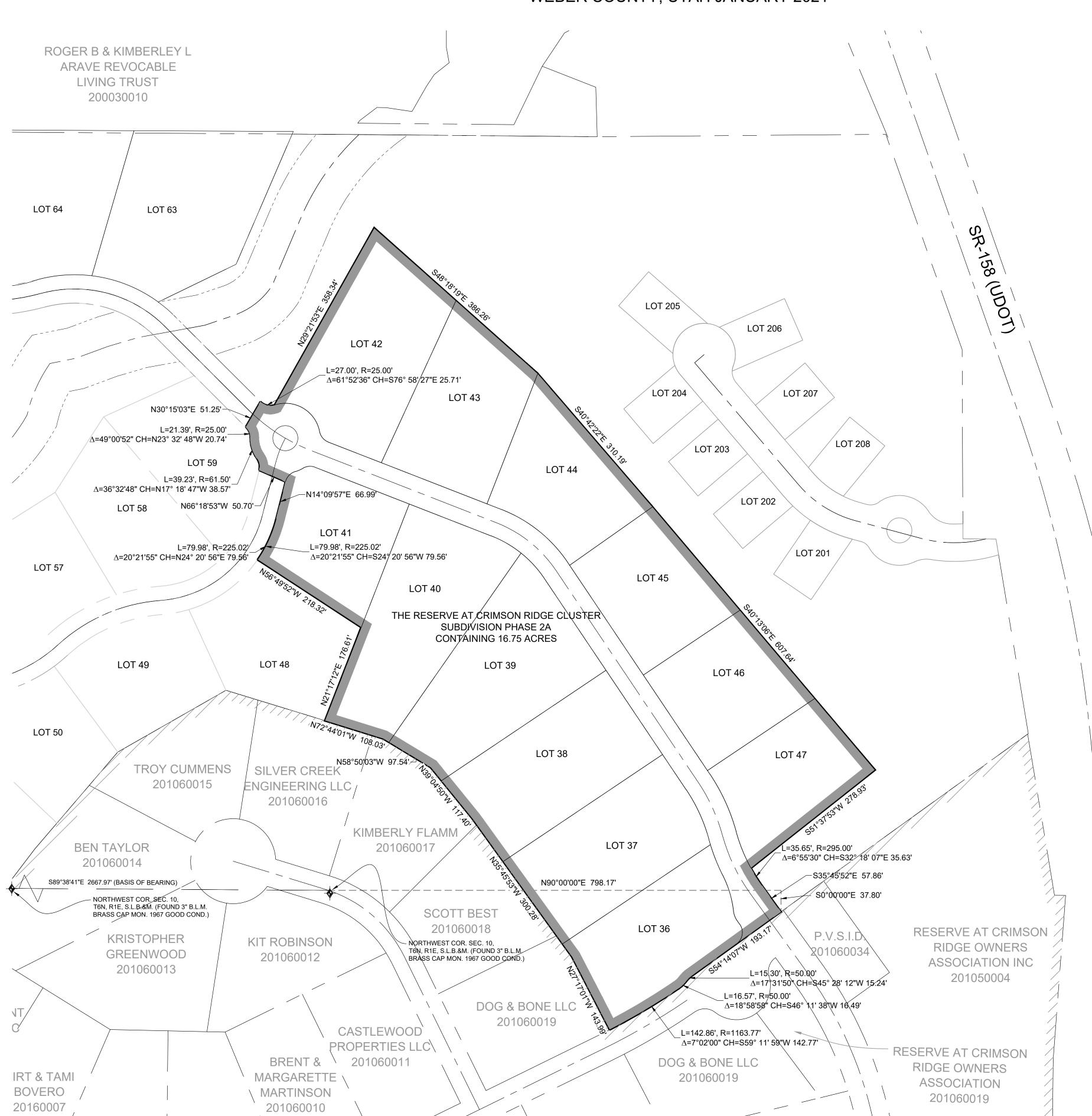
ANNEXATION TO PINEVIEW WEST SEWER IMPROVEMENT DISTRICT **BOUNDARY DESCRIPTION** RESOLUTION NO. A PART OF THE NORTHEAST QUARTER OF SECTION 10 AND A PART OF THE SOUTH HALF OF SECTION 3, LOCATED IN THE NORTHEAST QUARTER OF SECTION 10 AND, THE SOUTH HALF OF SECTION 3 TOWNSHIP 6 NORTH, RANGE 1 EAST OF THE SALT LAKE BASE AND MERIDIAN. BEGINNING AT A POINT ON THE NORTHERLY BOUNDARY LINE OF THE RESERVE AT CRIMSON RIDGE PHASE BEING LOCATE NORTH 90°00'00" EAST 798.17 FEET AND SOUTH 00°00'00" EAST 37.80 FEET FROM THE NORTH TOWNSHIP 6 NORTH, RANGE 1 EAST, SALT LAKE BASE AND MERIDIAN, QUARTER CORNER OF SECTION 10, TOWNSHIP 6 NORTH, RANGE 1 EAST, OF THE SALT LAKE BASE AND MERIDIAN (BASIS OF BEARING BEING THE NORTH LINE OF THE NORTHWEST QUARTER OF SECTION 10. WEBER COUNTY, UTAH JANUARY 2021 TOWNSHIP 6 NORTH, RANGE 1 EAST, OF THE SALT LAKE BASE AND MERIDIAN SOUTH 89°38'41" EAST); RUNNING THENCE NORTH 35°45'52" WEST 57.86 FEET; THENCE ALONG THE ARC OF A 295.00 FOOT RADIUS CURVE TO THE RIGHT 35.65 FEET, HAVING A CENTRAL ANGLE OF 06°55'30", CHORD BEARS NORTH 32°18'07 WEST 35.63 FEET; THENCE NORTH 51°37'53" EAST 278.93 FEET; THENCE NORTH 40°13'06" WEST 607.64 FEET; VENTURE ROGER ARAVE THENCE NORTH 40°42'22" WEST 310.19 FEET; THENCE NORTH 48°18'19" WEST 386.26 FEET; THENCE SOUTH ROGER ARAVE **DEVELOPMENT GROUP** 200030008 29°21'53" WEST 358.34 FEET; THENCE ALONG THE ARC OF A 25.00 FOOT RADIUS CURVE TO THE RIGHT 27.00 200030010 FEET, HAVING A CENTRAL ANGLE OF 61°52'36", CHORD BEARS NORTH 76°58'27" WEST 25.71 FEET; THENCE LLC 200030007 N89°31'33"E 508.87' NORTH 45°02'30" WEST 210.44 FEET; THENCE ALONG THE ARC OF A 250.00 FOOT RADIUS CURVE TO THE LEFT S89°36'44"E 101.63' S89°28'56"E 436.43 41.41 FEET, HAVING A CENTRAL ANGLE OF 09°29'22", CHORD BEARS NORTH 49°04'50" WEST 41.36 FEET; THENCE NORTH 64°06'26" EAST 152.56 FEET; THENCE NORTH 23°18'36" EAST 250.13 FEET TO AN EXISTING FENCE LINE: THENCE ALONG SAID EXISTING FENCE LINE THE FOLLOWING THREE (3) COURSES: (1) SOUTH 89°36'44" EAST 101.63 FEET; (2) SOUTH 89°28'56" EAST 436.43 FEET; (3) NORTH 89°31'33" EAST 508.87 FEET TO THE WEST RIGHT-OF-WAY LINE OF HIGHWAY 158; THENCE ALONG SAID WEST RIGHT-OF-WAY LINE THE FOLLOWING FOUR (4) COURSES: (1) SOUTH 19°31'57" EAST 403.00 FEET; (2) SOUTH 00°13'57" EAST 333.69 FEET; .OT 65 HARBOR VIEW ESTATES (3) SOUTH 89°36'59" EAST 58.25 FEET; (4) SOUTH 09°26'55" EAST 347.95 FEET TO THE NORTH BOUNDARY LINE LOT 64 LOT 63 **CLUSTER SUBDIVISION** OF SAID RESERVE AT CRIMSON RIDGE PHASE 1: THENCE LONG SAID NORTH BOUNDARY LINE SOUTH 54°14'07" WEST 537.83 FEET TO THE POINT OF BEGINNING. CONTAINING 19.478 ACRES **CONTAINING 19.50 ACRES** LOT 206 LOT 42 **LOT 204** LOT 43 LOT 203 LOT 59 LOT 44 SURVEYOR'S CERTIFICATE I, KLINT H. WHITNEY, DO HEREBY CERTIFY THAT I AM A LICENSED PROFESSIONAL LAND SURVEYOR LOT 202 IN THE STATE OF UTAH AND THAT I HOLD CERTIFICATE NO. 8227228 IN ACCORDANCE WITH TITLE 58, LOT 58 S89°36'59"E CHAPTER 22, OF THE PROFESSIONAL ENGINEERS AND LAND SURVEYORS ACT; I FURTHER CERTIFY THAT BY AUTHORITY OF THE OWNERS I HAVE COMPLETED A SURVEY OF THE PROPERTY LOT 41 DESCRIBED ON THIS RECORD OF SURVEY PLAT IN ACCORDANCE WITH SECTION 17-23-20 AND HAVE VERIFIED ALL MEASUREMENTS; THAT THE REFERENCE MONUMENTS SHOWN ON THIS RECORD OF L=79.98', R=225.02' LOT 201 SURVEY PLAT ARE LOCATED AS INDICATED AND ARE SUFFICIENT TO RETRACE OR REESTABLISH Δ=20°21'55" CH=S24°/20' 56"W 79.56' THIS SURVEY; AND THAT THE INFORMATION SHOWN HEREIN IS SUFFICIENT TO ACCURATELY LOT 57 ESTABLISH THE LATERAL BOUNDARIES OF THE HEREIN DESCRIBED TRACT OF REAL PROPERTY. LOT 45 Klint H. PINVIEW WEST SEWER IMPROVEMENT DISTRICT ACCEPTANCE Whitney LOT 48 LOT 46 THIS IS TO CERTIFY THAT THIS ANNEXATION PLAT WAS DULY APPROVED BY THE TAYLOR WEST WEBER WATER IMPROVEMENT DISTRICT. WITNESS MY HAND AND OFFICIAL SEAL KLINT H. WHITNEY, PLS NO. 8227228 THIS____DAY OF _____ LOT 50 LOT 47 TAYLOR WEST WEBER WATER IMPROVEMENT DISTRICT TROY CUMMENS SILVER CREEK WEBER COUNTY SURVEYOR 201060015 ENGINEERING LLC / I HEREBY CERTIFY THAT THE WEBER COUNTY 201060016 SURVEYOR'S OFFICE HAS REVIEWED THIS PLAT AND ALL CONDITIONS FOR APPROVAL BY THIS OFFICE HAVE BEEN SATISFIED. THE APPROVAL KIMBERLY FLAMM OF THIS PLAT BY THE WEBER COUNTY NORTH QUARTER COR. SEC. 10, ~ LOT 37 SURVEYOR WHO EXECUTED THIS PLAT FROM **BEN TAYLOR** T6N, R1E, S.L.B.&M. (FOUND 3" B.L.M. 201060017 BRASS CAP MON. 1967 GOOD COND.) THE RESPONSIBILITIES AND/OR LIABILITIES 201060014 ASSOCIATED THEREWITH. S89°38'41"E 2667.97' (BASIS OF BEARING) N90°00'00"E 798.17' SIGNED THIS____DAY OF ____ T6N, R1E, S.L.B.&M. (FOUND 3" B.L.M. SCOTT BEST BRASS CAP MON. 1967 GOOD COND.) LOT 36/35°45'52"W 57.86' 201060018 WEBER COUNTY SURVEYOR RESERVE AT CRIMSON KRISTOPHER KIT ROBINSON RIDGE OWNERS 201060034 **GREENWOOD** 201060012 ASSOCIATION INC 201060013 201050004 DOG & BONE LLC & H INVESTMENT 201060019 ROPERTIES LLG CASTLEWOOD L=142.86', R=1163.77' Scale in Feet 201060006 _ Δ=7°02'00" CH=S59° 11' 59"W 142.77' PROPERTIES LLC RESERVE AT CRIMSON 1" = 100' BRENT & 201060011 DOG & BONE LLC RIDGE OWNERS **COUNTY RECORDER** KIRT & TAMI **MARGARETTE** 201060019 ASSOCIATION VICINITY MAP **MARTINSON** BOVERO ENTRY NO. 201060019 LEGEND 20160007 201060010 FILED FOR AND RECORDED ◆ WEBER COUNTY MONUMENT AS NOTED FORDS INC ANNEXATION BOUNDARY 201060008 KS TRUST I RECORDS, PAGE INTERIOR PARCEL 201060009 ADJACENT PARCEL SECTION LINE COUNTY RECORDER EXISTING DISTRICT AREA MUNICIPAL - LAND SURVEYIN 5150 SOUTH 375 EAST OGDEN, UT OFFICE: 801.476.0202 FAX: 801.476.0066 PROPOSED DISTRICT AREA



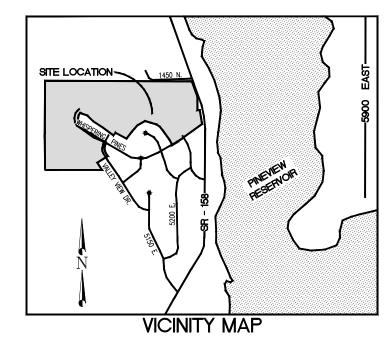
ANNEXATION TO PINEVIEW WEST SEWER IMPROVEMENT DISTRICT RESOLUTION NO._


LOCATED IN THE NORTHEAST QUARTER OF SECTION 10 AND, THE SOUTH HALF OF SECTION 3 TOWNSHIP 6 NORTH, RANGE 1 EAST, SALT LAKE BASE AND MERIDIAN, WEBER COUNTY, UTAH JANUARY 2021

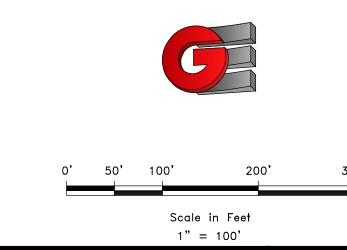


BOUNDARY DESCRIPTION

A PART OF THE NORTHEAST QUARTER OF SECTION 10 AND A PART OF THE SOUTH HALF OF SECTION 3. TOWNSHIP 6 NORTH, RANGE 1 EAST OF THE SALT LAKE BASE AND MERIDIAN. BEGINNING AT A POINT ON THE NORTHERLY RIGHT-OF-WAY LINE OF THE RESERVE AT CRIMSON RIDGE RUNNING THENCE ALONG THE NORTHERLY BOUNDARY OF THE RESERVE AT CRIMSON RIDGE PHASE 1 CLUSTER SUBDIVISION FOLLOWING NINE (9) COURSES: (1) SOUTH 54°14'07" WEST 193.17 FEET; (2) ALONG THE ARC OF A 50.00 FOOT RADIUS CURVE TO THE LEFT 15.30 FEET, HAVING A CENTRAL ANGLE OF 17°31'50' WITH A CHORD BEARING SOUTH 45°28'12" WEST 15.24 FEET; (3) ALONG THE ARC OF A 50.00 FOOT RADIUS CURVE TO THE RIGHT 16.57 FEET, HAVING A CENTRAL ANGLE OF 18°58'58" WITH A CHORD BEARING SOUTH 46°11'38" WEST 16.49 FEET; (4) ALONG THE ARC OF A 1163.77 FOOT RADIUS CURVE 142.86 FEET, HAVING A CENTRAL ANGLE OF 6°57'20" WITH A CHORD BEARING SOUTH 59°11'59" WEST 142.77 FEET; (5) NORTH RADIUS CURVE TO THE LEFT 79.98 FEET, HAVING A CENTRAL ANGLE OF 20°21'55" WITH A CHORD BEARING NORTH 24°20'56" EAST 79.56 FEET; THENCE NORTH 14°09'57" EAST 66.99 FEET; THENCE NORTH 66°18'53" WEST 50.70 FEET; THENCE ALONG THE ARC OF A 25.00 FOOT RADIUS CURVE TO THE LEFT 21.71 FEET, HAVING A CENTRAL ANGLE OF 49°45'08" WITH A CHORD BEARING NORTH 10°42'37" WEST 21.03 FEET; THENCE ALONG THE ARC OF A 61.50 FOOT RADIUS CURVE TO THE RIGHT 39.23 FEET, HAVING A CENTRAL ANGLE OF 36°32'48" WITH A CHORD BEARING NORTH 17°18'47" WEST 38.57 FEET: THENCE ALONG THE ARC OF A 25.00 FOOT RADIUS CURVE TO THE LEFT 21.39 FEET. HAVING A CENTRAL ANGLE OF 49°00'52" WITH A CHORD BEARING NORTH 23°32'48" WEST 20.74 FEET; THENCE NORTH 30°15'03" EAST 51.25 FEET TO THE SOUTHERLY BOUNDARY OF HARBOR VIEW ESTATES CLUSTER SUBDIVISION: THENCE ALONG SAID SOUTHERLY BOUNDARY FOLLOWING EIGHT (8) COURSES: (1) ALONG THE ARC OF A 25.00 FOOT RADIUS CURVE TO THE RIGHT 27.00 FEET, HAVING A CENTRAL ANGLE OF 61°52'36" WITH A CHORD BEARING SOUTH 76°58'27" WEST 25.71 FEET; (2) NORTH 29°21'53" EAST 358.34 FEET; (3) SOUTH 48°18'19" EAST 386.26 FEET; (4) SOUTH 40°42'22" EAST 310.19 FEET; (5) SOUTH 40°13'06" EAST 607.64 FEET; (6) SOUTH 51°37'53" WEST 278.93 FEET; (7) ALONG THE ARC OF A 295.00 FOOT RADIUS CURVE TO THE RIGHT 35.65 FEET, HAVING A CENTRAL ANGLE OF 6°55'30" WITH A CHORD BEARING SOUTH 32°18'07" EAST 35.63 FEET; (8) SOUTH 35°45'52" EAST 57.86 FEET TO THE POINT OF BEGINNING. CONTAINING 16.750 ACRES







LEGEND ◆ WEBER COUNTY MONUMENT AS NOTED ANNEXATION BOUNDARY

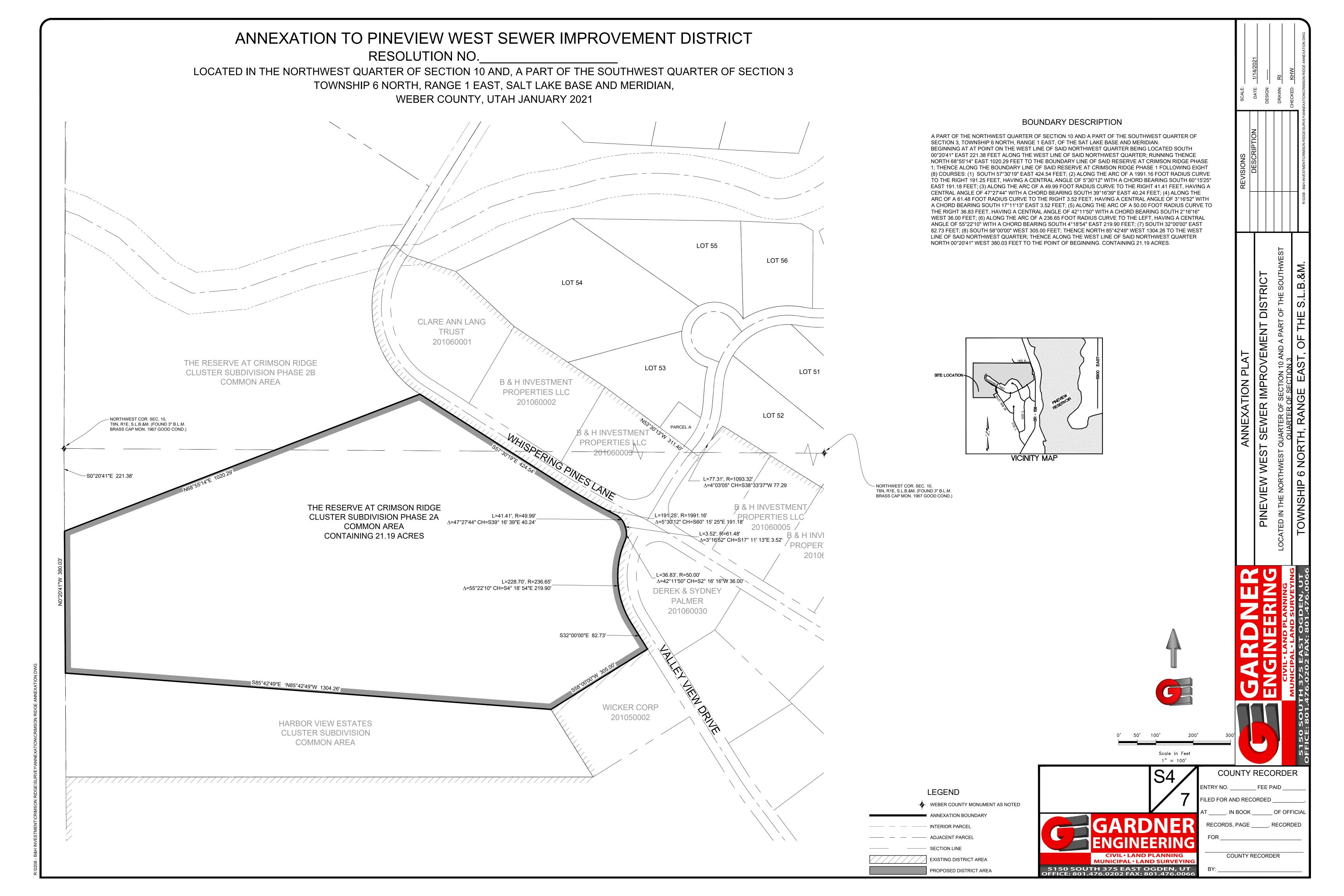
INTERIOR PARCEL ADJACENT PARCEL

SECTION LINE EXISTING DISTRICT AREA PROPOSED DISTRICT AREA



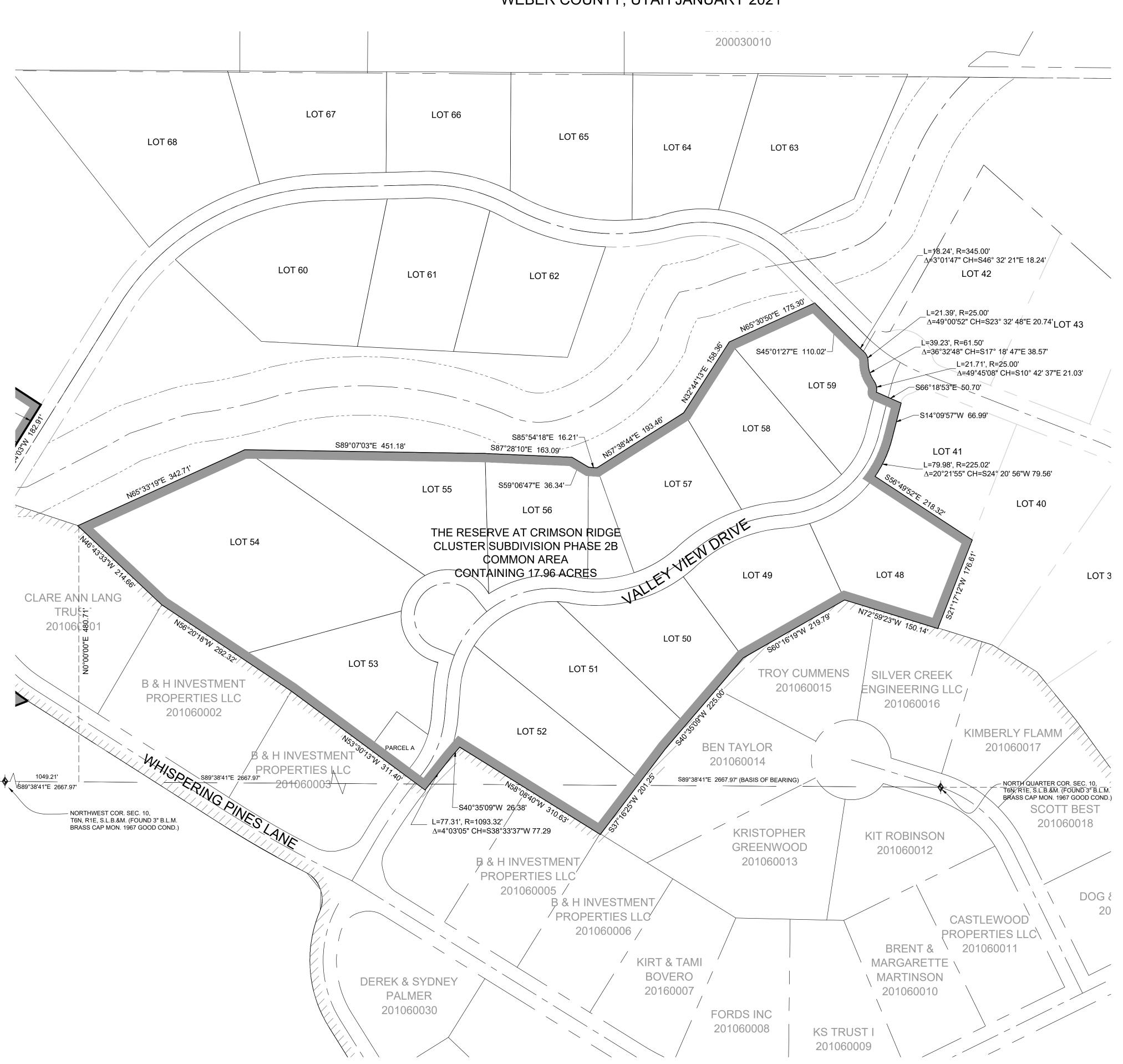
200	300			50 CE
Feet 00'	_			51 OFF
	COUNTY RECORDER			
	ENTRY NO FEE PAID			
7	FILED FOR AND RECORDED,			
	AT IN BOOK OF OFFICIAL			
R	RECORDS, PAGE RECORDED			
IG	FOR	 		

COUNTY RECORDER



ANNEXATION TO PINEVIEW WEST SEWER IMPROVEMENT DISTRICT RESOLUTION NO.__

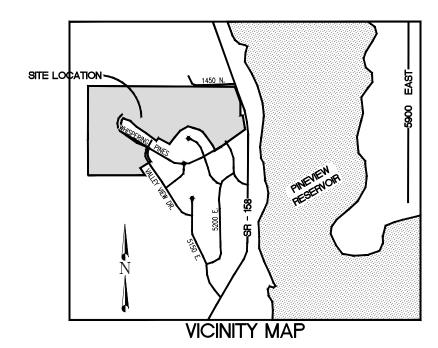
LOCATED IN THE NORTH HALF OF SECTION 10 AND, A PART OF THE SOUTH HALF OF SECTION 3 TOWNSHIP 6 NORTH, RANGE 1 EAST, SALT LAKE BASE AND MERIDIAN, WEBER COUNTY, UTAH JANUARY 2021

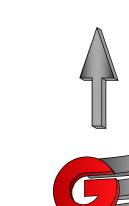


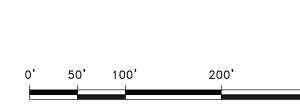
BOUNDARY DESCRIPTION

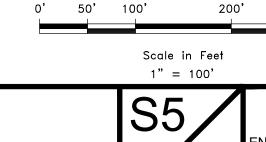
PART OF THE NORTH HALF OF SECTION 10 AND A PART OF THE SOUTH HALF OF SECTION 3, TOWNSHIP 6

BEGINNING AT A POINT ON THE NORTHERLY BOUNDARY LINE OF THE RESERVE AT CRIMSON RIDGE PHASE 1 BEING LOCATED SOUTH 89°38'41" EAST 1049.21 FEET ALONG THE NORTH LINE OF SAID SECTION 10 AND 20.74 FEET; (2) ALONG THE ARC OF A 61.50 FOOT RADIUS CURVE TO THE LEFT 39.23 FEET, HAVING A CENTRAL ANGLE OF 36°32'48" WITH A CHORD BEARING SOUTH 17°18'47" EAST 38.57 FEET; (3) ALONG THE ARC OF A 25.00 FOOT RADIUS CURVE TO THE RIGHT 21.71 FEET, HAVING A CENTRAL ANGLE OF 49°45'08" WITH A CHORD BEARING SOUTH 10°42'37" EAST 21.03 FEET; (4) SOUTH 66°18'53" EAST 50.70 FEET; (5) SOUTH 14°09'57" WEST 66.99 FEET; (6) ALONG THE ARC OF A 225.02 FOOT RADIUS CURVE TO THE RIGHT 79.98 FEET HAVING A CENTRAL ANGLE OF 20°21'55" WITH A CHORD BEARING SOUTH 24°20'56" WEST 79.56 FEET; (7) SOUTH 56°49'52" EAST 218.32 FEET; (8) SOUTH 21°17'12" WEST 176.61 FEET TO THE NORTHERLY BOUNDARY LINE OF THE CRIMSON RIDGE PRESERVE CLUSTER SUBDIVISION PHASE 1; THENCE ALONG SAID NORTHERLY BOUNDARY FOLLOWING ELEVEN (11) COURSES: (1) NORTH 72°44'01" WEST 32.26 FEET (2) NORTH 72°59'23" WEST 150.14 FEET; (3) SOUTH 60°16'19" WEST 219.79 FEET; (4) SOUTH 40°35'09" WEST 225.00 FEET; (5) SOUTH ALONG THE ARC OF A 1093.32 FOOT RADIUS CURVE TO THE LEFT 77.31 FEET, HAVING A CENTRAL ANGLE OF 4°03'05" WITH A CHORD BEARING SOUTH 38°33'37" WEST 77.29 FEET; (9) NORTH 53°30'13" WEST 311.40 FEET; (10) NORTH 56°20'18" WEST 292.32 FEET; (11) NORTH 46°43'33" WEST 214.66 FEET TO THE POINT OF BEGINNING. CONTAINING 17.96 ACRES.













LEGEND - WEBER COUNTY MONUMENT AS NOTED

ANNEXATION BOUNDARY INTERIOR PARCEL - ADJACENT PARCEL

SECTION LINE EXISTING DISTRICT AREA

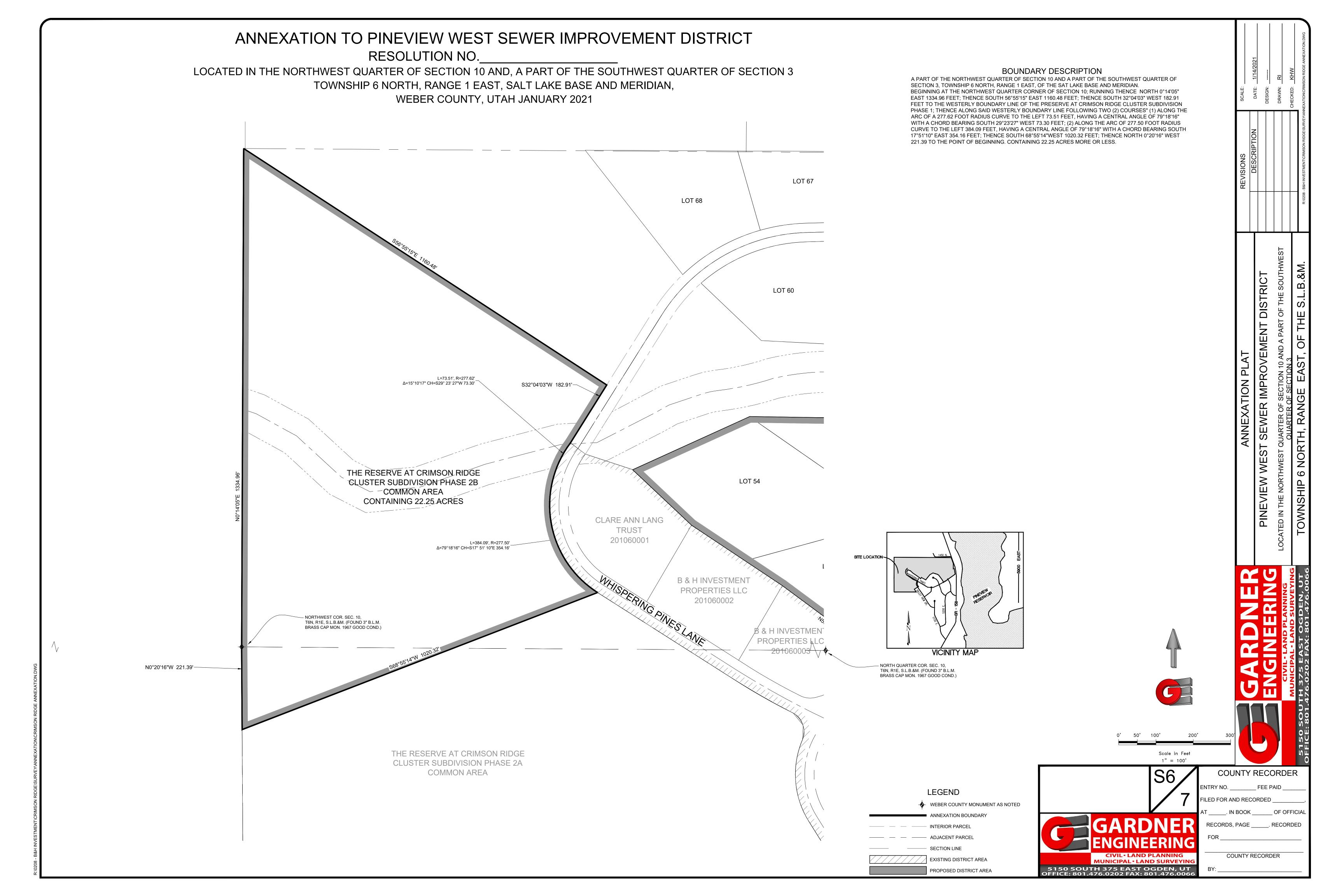
PROPOSED DISTRICT AREA

5150 SOUTH 375 EAST OGDEN, UT OFFICE: 801.476.0202 FAX: 801.476.0066

COUNTY RECORDER

FILED FOR AND RECORDED

COUNTY RECORDER



ANNEXATION TO PINEVIEW WEST SEWER IMPROVEMENT DISTRICT RESOLUTION NO.__ **BOUNDARY DESCRIPTION** LOCATED IN THE NORTH HALF OF SECTION 10 AND, A PART OF THE SOUTH HALF OF SECTION 3 A PART OF THE NORTH HALF OF SECTION 10 AND A PART OF THE SOUTH HALF OF SECTION 3. TOWNSHIP 6 NORTH, RANGE 1 EAST OF THE SALT LAKE BASE AND MERIDIAN. TOWNSHIP 6 NORTH, RANGE 1 EAST, SALT LAKE BASE AND MERIDIAN, BEGINNING AT A POINT ON THE NORTHERLY BOUNDARY LINE OF THE RESERVE AT CRIMSON RIDGE PHASE 1 BEING LOCATED SOUTH 89°38'41" EAST 1049.21 FEET ALONG THE NORTH LINE OF SAID SECTION 10 AND WEBER COUNTY, UTAH JANUARY 2021 NORTH 00°00'00" EAST 480.71 FEET FROM THE NORTHWEST QUARTER CORNER OF SAID SECTION 10, OF THE 89°38'41" EAST); RUNNING THENCE NORTH 71°47'20" WEST 135.28 FEET; THENCE NORTH 53°01'30" WEST 50.00 FOLLOWING FOUR (4) COURSES: (1) SOUTH 23°18'36" WEST 250.13 FEET; (2) SOUTH 64°06'26" WEST 152.56 FEET; (3) ALONG THE ARC OF A 249.99 FOOT RADIUS CURVE TO THE RIGHT 41.41 FEET, HAVING A CENTRAL ANGLE OF 9°29'23" WITH A CHORD BEARING SOUTH 49°04'51" EAST 41.36 FEET; (4) SOUTH 45°02'30" EAST 210.44 FEET TO THE WEST BOUNDARY LINE OF THE RESERVE AT CRIMSON RIDGE CLUSTER SUBDIVISION PHASE 2A; THENCE ALONG SAID WEST BOUNDARY SOUTH 30°15'03" WEST 51.25 FEET TO THE NORTHERN BOUNDARY OF THE RESERVE AT CRIMSON RIDGE CLUSTER SUBDIVISION PHASE 3B; THENCE ALONG SAID NORTHERN BOUNDARY FOLLOWING TEN (10) COURSE: (1) ALONG THE ARC OF A 345.00 FOOT RADIUS CURVE TO THE RIGHT 18.24 FEET, HAVING A CENTRAL ANGLE OF 3°01'47" WITH A CHORD BEARING NORTH 46°32'21" WEST 18.24 FEET; (2) NORTH 45°01'27" WEST 110.02 FEET; (3) SOUTH 65°30'50" WEST 175.30 FEET; (4) SOUTH 32°44'13" WEST 158.36 FEET; (5) SOUTH 57°38'44" WEST 193.46 FEET; (6) NORTH 85°54'18" WEST 16.21 FEET; (7) NORTH 59°06'47" WEST 36.34 FEET; (8) NORTH 87°28'10" WEST 163.09 FEET; (9) NORTH 89°07'03" WEST 451.18 FEET; (10) SOUTH 65°33'19" WEST 342.71 FEET TO THE POINT OF BEGINNING. CONTAINING 31.247 ACRES EDEN SLOPES LLC JENSEN FAMILY 200030016 REAL ESTATE EDEN SLOPES LLC 200030006 200030011 ROGER B & KIMBERLEY L ARAVE REVOCABLE LIVING TRUST 200030010 S89°37'01"E 2067.79' S89°36'44"E 530.94' LOT 67 LOT 68 THE RESERVE AT CRIMSON RIDGE CLUSTER SUBDIVISION PHASE 2C COMMON AREA CONTAINING 31.25 ACRES SKYLINE DRIVE S64°06'26"W 152.56'/ L=41.41', R=249.99' LOT 60 LOT 42 [/]S65°3⁄0'50"W 175,30'= LOT 43 THE RESERVE AT CRIMSON RIDGE /S32°44'13"W 158.36' CLUSTER SUBDIVISION PHASE 2B **COMMON AREA** _Δ=β°01'47" CH=N46° 32' 21"W 18.24' N89°07'03"W 451.18' N87°28'10"W 163.09' LOT 55 -N45°01'27"W 110.02' LOT 54 N71°47'20"W 135.28' LOT 39 CLARE ANI - ANG SITE LOCATION LOT 50 LOT 53 LOT 51 TROY CUMMENS SILVER CREEK B & H INVESTMENT 201060015 ENGINEERING LLC PROPERTIES LLC 201060016 201060002 — NORTHWEST COR. SEC. 10, T6N, R1E, S.L.B.&M. (FOUND 3" B.L.M. LOT 52 KIMBERLY FLAMM BEN TAYLOR 201060017 BRASS CAP MON. 1967 GOOD COND.) 8 & H INVESTMENT 201060014 PROPERTIES LLC 1049.21' NORTH QUARTER COR. SEC. 10, T6N, R1E, S.L.B.&M. (FOUND 3" B.L.M. BRASS CAP MON. 1967 GOOD COND.) S89°38'41"E 2667.97' VICINITY MAP KRISTOPHER KIT ROBINSON GREENWOOD 201060012 & H INVESTMENT 201060013 PROPERTIES LLO DOG & BOI 3 & H INVESTMENT 201060 PROPERTIES LL 201060006 PROPERTIES LLC BRENT & 201060011 MARGARETTE THE RESERVE AT CRIMSON RIDGE BOVERO MARTINSON **DEREK & SYDNEY** 20160007 201060010 **CLUSTER SUBDIVISION PHASE 2A** PALMER 201060030 **COMMON AREA** FORDS INC 201060008 KS TRUST I Scale in Feet 201060009 1" = 150' **COUNTY RECORDER** LEGEND FILED FOR AND RECORDED WICKER CORP ◆ WEBER COUNTY MONUMENT AS NOTED 201050002 ANNEXATION BOUNDARY INTERIOR PARCEL ADJACENT PARCEL - SECTION LINE COUNTY RECORDER EXISTING DISTRICT AREA 5150 SOUTH 375 EAST OGDEN, UT OFFICE: 801.476.0202 FAX: 801.476.0066 PROPOSED DISTRICT AREA