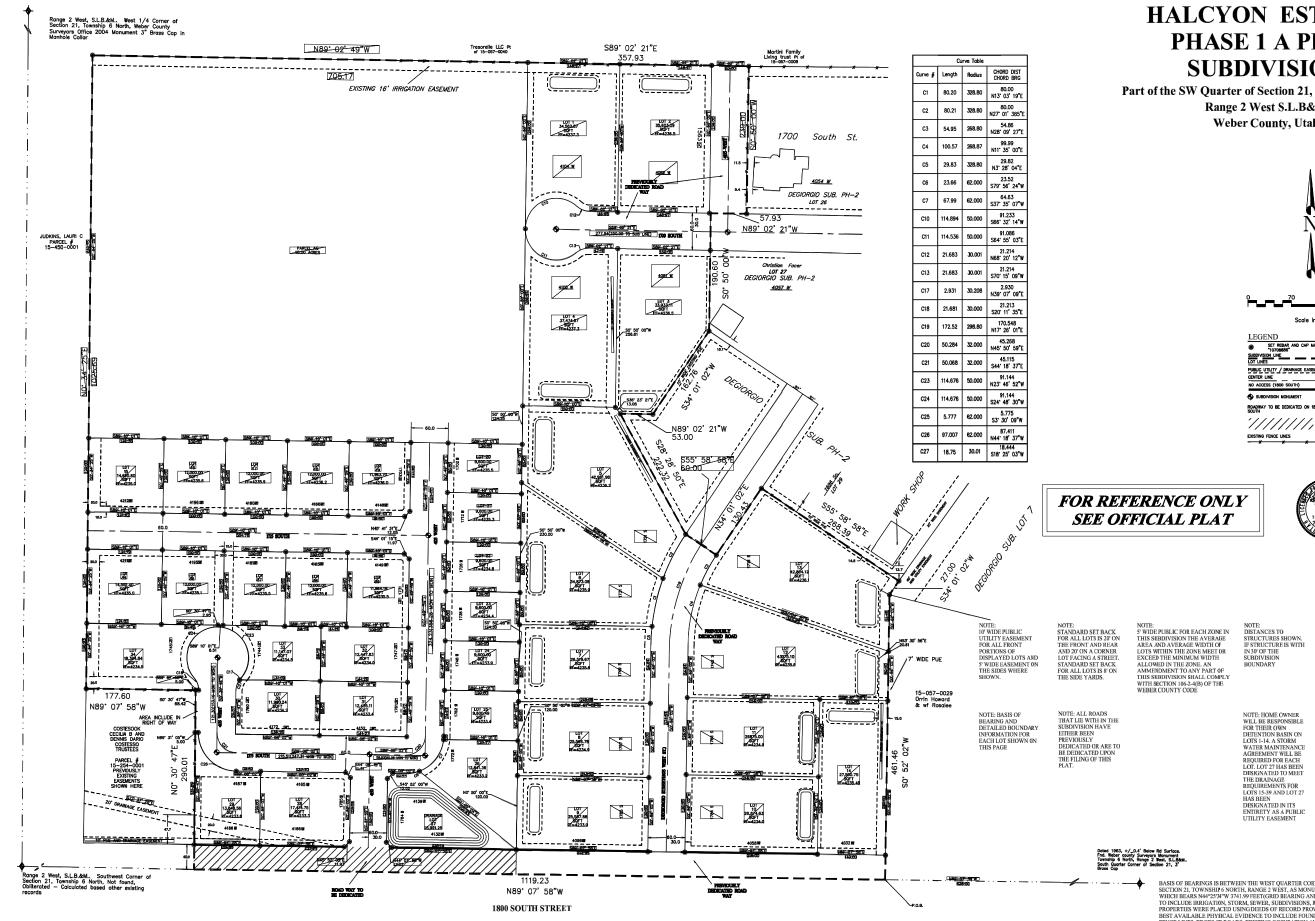




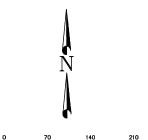
		HALCYON ESTATI	ES SUBDIVISIO	N LOCATION	
FOR REFERENCE ONLY		PHASE 1 A PRUD			
		SUBDIVISION			
SEE OFFICIAL PLAT	n		APPLICANTS C	F SUBDIVISION	
	Pa	art of the Southwest Quarter of Section 21, T	ownship 6 keith r. ward - WAKELESS	HOLDINGS, LLC - DEVELOPER	
		North, Range 2 West S.L.B&M	1064 SPYGLASS HILL, SYRAC	USE, UTAH 84075	
		Weber County, Utah			
		July 16, 2020			
			A OKNOWI EDCEN		
ACKNOWLEDGEMENT		ACKNOWLEDGEMENT	ACKNOWLEDGEN	<u>1ENI</u>	NOTE:
STATE OF UTAH } SS:	STATE OF UTAH } SS: COUNTY OF WEBER }		STATE OF UTAH } SS: COUNTY OF WEBER }		AN IMPROVEMENT GUARANTEE AND ESCROW WILL BE SET ASIDE FOR THE
COUNTY OF WEBER } ON THIS DAY OF 2020 PERSONALLY APPEARED	ON THISDAY OF	,2020 PERSONALLY APPEARED	ON THISDAY OF ,2020 PERSONALLY	APPEARED	SUBDIVISION IMPROVEMENTS TO INCLUDE STREET TREES,
			I DRAN, MORE IT ADAPT		SIDEWALK, AND STREET LIGHTS.
KEITH R. WARD, A MEMBER OF WAKELESS HOLDINGS, LLC	BRENCHLY, BRANDON C & WF MEI	JSSA W BRENCHLY	ARBON, MICHAEL SCOTT		NOTE: AGRICULTURE IS THE PREFERRED USE IN THE AGRICULTURAL ZONES,
TFLOR BRENCHLY, A MEMBER OF WAKELESS HOLDINGS, LLC	SIGNER(S) OF THE ADJACENT INSTRU	UMENT, WHO DULY ACKNOWLEDGED TO ME THAT THEY EXECUTED THE	SIGNER(S) OF THE ADJACENT INSTRUMENT, WHO DULY ACKNOW SAME.	LEDGED TO ME THAT THEY EXECUTED THE	AGRICULTURAL OPERATIONS AS SPECIFED IN THE LAND USE CODE FOR A
	SAME.		NOTARY PUBLIC R	ESIDING AT	PARTICULAR ZONE ARE PERMITTED AT ANY TIME INCLUDING THE OPERATION OF
SKINER(S) OF THE ADJACENT INSTRUMENT, WHO DULY ACKNOWLEDGED TO ME THAT THEY EXECUTED THE SAME.	NOTARY PUBLIC	RESIDING AT	······································		FARM MACHINERY AND NO ALLOWED AGRICULATURAL SHALL BE SUBJECT TO RESTRICTION ON THE BASIS THAT IT
NDTARY PUBLIC RESIDING AT	MY COMMISSION EXPIRES:		MY COMMISSION EXPIRES:		INTERFERES WITH ACTIVITIES OF FUTURE RESIDENTS OF THIS SUBDIVISION.
MY COMMISSION EXPIRES:					NOTE: DISTANCES TO EXISTING
AL COMMISSION LATINGS.					STRUCTURES SHOWN IF STRUCTURE IS WITH IN 30' OF THE SUBDIVISION
ACKNOWI EDGEMENT					BOUNDARY(SEE PAGE 2)
<u>ACKNOWLEDGEMENT</u>		ACKNOWLEDGEMENT	ACKNOWLEDGEN	<u>AENT</u>	NOTE: BASIS OF BEARING AND
STATE OF UTAH } SS: CCUNTY OF WEBER }	STATE OF UTAH } SS:		STATE OF UTAH } SS:		DETAILED BOUNDARY INFORMATION FOR
ONTHISDAY OF,2020 PERSONALLY APPEARED	COUNTY OF WEBER }		COUNTY OF WEBER } ON THISDAY OF,2020 FERSONALLY		EACH LOT SHOWN ON PAGE 2
LARSON, JAKE TROY & WF MADISONNICOLE LARSON	ON THIS DAY OF	,2020 PERSONALLY APPEARED			NOTE: STANDARD SET BACK FOR ALL LOTS IS AS
LAKSON, JAKE IKOT & WE MADISONNICOLE LAKSON	STONE PEAK CONSTRUCTION LLC	KIRT MERRILL, OWNER	STEPHAN NELSON		FOLLOWS 20' ON THE FRONT AND
SIGNER(S) OF THE ADJACENT INSTRUMENT, WHO DULY ACKNOWLEDGED TO ME THAT THEY EXECUTED THE	SIGNED (S) OF THE ADJACENT INSTRI	UMENT, WHO DULY ACKNOWLEDGED TO ME THAT THEY EXECUTED THE	SIGNER(S) OF THE ADJACENT INSTRUMENT, WHO DULY ACKNOW SAME.	LEDGED TO ME THAT THEY EXECUTED THE	REAR AND 20' (IN A CORNER LOT FACING A STREET, STANIIARD
SIGNER(5) OF THE ADJACENT INSTRUMENT, WHO JULT ACKNOWLEDGED TO ME THAT THEY EAECUTED THE SAME.	SAME.	IMENT, WID DULT ACKNOWLEDGED TO ME THAT THET EXECUTED THE	NOTARY PUBLICR	ESIDING AT	SET BACK FOR ALL LOTS IS 8' ON THE SIDE
NOTARY PUBLICRESIDING AT	NOTARY PUBLIC	RESIDING AT			YARDS. NOTE:
M¥ COMMISSION EXPIRES:	MY COMMISSION EXPIRES:		MY COMMISSION EXPIRES:		BUILDING HEIGHT: 40'
					NOTE: 10' WIDE PUBLIC UTILITY EASEMENT
ACKNOWLEDGEMENT		ACKNOWLEDGEMENT	ACKNOWLEDGEN	<u>IENT</u>	FOR FRONT PORTIONS OF DISPLAYED LOTS UNLESS OTHERWISE
STATE OF UTAH }		<u>ACKNOWLEDGEMENT</u>	STATE OF UTAH } SS:		NOTED. NOTE: HOME OWNER
SS: COUNTY OF WEBER }	STATE OF UTAH } SS: COUNTY OF WEBER }		COUNTY OF WEBER } ON THIS DAY OF ,2020 PERSONALLY	APPEARED AN AUTHORIZED	WILL BE RESPONSIBLE FOR THEIR OWN
ON THISDAY OF20/20 PERSONALLY APPEARED	ON THISDAY OF	,2020 PERSONALLY APPEARED	REPRESENTATIVE OF BUILD 2 SUIT INC AND ASPIRE INC MARKET	ING INC	DETENTION BASIN. A STORM WATER MAINTENANCE
NANNEY, ADAM K & WF ELIZABETH M NANNEY	MCCARTHY, MITCH AND WF SYDNE	7Y RASMUSSEN	SIGNATURE OF AUTHORIZED REPRESENTATIVE	TITLE OF REPRESENTATIVE	AGREEMENT WILL BE REQUIRED FOREACH
			SIGNER(S) OF THE ADJACENT INSTRUMENT, WHO DULY ACKNOW	LEDGED TO ME THAT THEY EXECUTED THE	LOT. NOTE: UNDER WEBER
SIGNER(S) OF THE ADJACENT INSTRUMENT, WHO DULY ACKNOWLEDGED TO ME THAT THEY EXECUTED THE	SIGNER(S) OF THE ADJACENT INSTRU SAME.	MENT, WHO DULY ACKNOWLEDGED TO ME THAT THEY EXECUTED THE	SAME.		COUNTY LANDUSE CODE (108-5-6(đ(2)), THE AGRICULTURAL
SAME.	N0TARY PUBLIC	RESIDING AT	NOTARY PUBLICR	ESIDING AT	OPEN SPACE PARCEL MAY BE INDIVIDUALLY
NOTARY PUBLICRESIDING AT	MY COMMISSION EXPIRES:		MY COMMISSION EXPIRES:		OWNED REGARDLESS OF WHETHER THE PERSON OWNS A
NY COMMISSION EXPIRES:					RESIDENTIAL LOT WITH IN THE PRUD
WEBER COUNTY ENGINEER I HEREBY CERTIFY THAT THE REQUIRED PUBLIC IMPROVEMENT STANDARDS AND DR	AWINGS FOR THIS	WEBER COUNTY PLANNING CO	MMISSION APPROVAL		WEBER COUNTY ATTORNEY
SUBDIVISION CONFORM WITH COUNTY STANDARDS AND THE AMOUNT OF FINANCIA SUFFICIENT FOR THE INSTALLATION OF THESE IMPROVEMENTS. SIGNED THIS	L GUARANTEE IS DAY	THIS IS TO CERTIFY THAT THIS SUBDIVISION PLAT WAS DULY COMMISSION ON THEDAY OF,2020.	APPROVED BY THE WEBER COUNTY PLANNING		NCIAL GUARANTEE AND OTHER DOCUMENTS ASSOC Y OPINION THEY CONFORM WITH THE COUNTY ORD
OF,2020.				THERETO AND NOW IN FORCE	
				SIGNED THIS DAY OF	, 2020
SIGNATURE WEBER COUNTY ENGINEER	_				
SIGNATORE WEBER COUNTY ENGINEER		CHAIRMAN, WEBER COUNTY PL	ANNING COMMISSION	SIG	GNATURE WEBER COUNTY ATTORNE
		·····			
WEBER COUNTY COMMISSION ACCEPTANC		WEBER COUNTY S		WEB	BER-MORGAN HEALTH DEPARTM
THIS IS TO CERTIFY THAT THIS SUBDIVISION PLAT, THE DEDICATION OF STREETS AND O AND FINANCIAL GUARANTEE OF PUBLIC IMPROVEMENTS ASSOCIATED WITH THIS SUBD	IVISION, THEREON	I HEREBY CERTIFY THAT THE WEBER COUNTY SURVEYOR'S C CONDITIONS FOR APPROVAL BY THIS OFFICE HAVE BEEN SAT			
ARE HEREBY APPROVED AND ACCEPTED BY THE COMMISSIONERS OF WEBER COUNTY, DAY OF,2020.		WEBER COUNTY SURVEYOR DOES NOT RELIEVE THE LICENSI FROM THE RESPONSIBILITIES AND/OR LIABILITIES ASSOCIAT	ED LAND SURVEYOR WHO EXECUTED THIS PLAT	HAVE BEEN INVESTIGATED E	E SOILS, PERCOLATION RATES, AND SITE CONDITION BY THIS OFFICE AND ARE APPROVED FOR ON-SITE WA
		SIGNED THIS DAY OF, 2020.		SYSTEMS.	
	TITLE			SIGNED THIS DAY	OF,2020
				DIRECTO	R, WEBER-MORGAN HEALTH DEPART
CHAIRMAN, WEBER COUNTY COMMISSION A	TTEST	SIGNATURE WEBER COU	JNTY SURVEYOR		

N.V.	<u>SU</u>	RVEYOR'S CERTIFICATE	
A THE REAL	OF UTAH IN ACCORDANCE WITH LICENSING ACT, AND THAT I HAV ACCORDANCE WITH SECTION 17–2 MONUMENTS AS REPRESENTED O SUBDIVISION, IN WEBER COUNTY, TRUE AND CORRECT REPRESENT BASED UPON DATA COMPILED FR SURVEY MADE BY ME ON THE GR		S AND LAND SURVEYORS CRIBED ON THIS PLAT IN AND HAVE PLACED I ESTATES PHASE 1, A PRUD DESIGNATED SCALE AND IS A DED IN SAID SUBDIVISION, R'S OFFICE AND FROM SAID LENTS OF ALL APPLICABLE
-			weive
and the second	Pr	LAYTON SUR ofessional Land Surveying -663-1641 Willis.long@laytonsurveys.com	V E & S 1812 West 2575 South Syracuse, UT 84075
	7-16-2020	WNERS' DEDICATION	oy, double, of 04070
D	SUBDIVIDE THE SAME INTO LOTS AI ESTATES PHASE, IA PRUD SUBDIVE THOSE PARTS OR PORTIONS OF SAID THORUGHEARES FOREVER. AND AI UPON, AND UNDER THE LANDS DESI AND DRAINAGE EASEMENTS, THE SI PUBLIC UTLITY SERVICE LIMES, STC DRAINAGE CHANNELS IN THEIR MATUR AUTHORITY WITH NO BULDINGS OR SI UNDERSIGNED OWNERS GRANT AND CC OVER THE AGRICULTURAL, PRESINVAT PARCEL REMAINS OPEN AND UNIVELI THE APPROVED SPACE LIAN, FURTHER		NID TRACT HALCYON VIEY TO PUBLIC USE ALL METO BE USED AS PUBLIC AL RIGHT EASEMENT OVER. WATER DETENTION PONDS GANCE AND OPERATION OF PRESERVATION OF WATER RIZED BY GOVERNMENTAL FURTHER MORE THE HT AND EASEMENT ON AND AGRICULTURAL DEPN SPACE A MANNER CONSISTENT WITH NORE LAND USE CODE
	KEITH R. WARD, A MEMBER OF WAKELS	S HOLDINGS, LLC	
	TYLOR BRENCHLY, A MEMBER OF WAK	ELESS HOLDINGS, LLC	
	LARSON, JAKE TROY & WF MADISON NI	COLE LARSON	
	BRENCHLY, BRANDON C & WF MELISSA	WBRENCHLY	
	NANNEY, ADAM K & WF ELIZABETH M ?	IANNEY	
	STONEPEAK CONSTRUCTION LLC		
	MCCARTHY, MITCH AND WF SYDNEY R.	ASMUSSEN	
	ARBON, MICHAEL SCOTT		
	STEPHAN NELSON		
	BUILD 2 SUIT INC / ASPIRE MARKETING	INC	
	MERIDIAN, BEGINNING AT A POINT WHI QUARTER SECTION, RUNNING THENCE N 177.60 FEET; THENCE N00°34'25'E 1025.57 THENCE S00°5000'W 239.00 FEET; THENCE 162.76 FEET; THENCE N89°02'21'W 33.00 F	BOUNDARY DESCRIPTION PSECTION 21, TOWNSHIP 6 NORTH, RANGE 2 WEST, SA EN N89'075'W 35.600 FEET FROM THE SOUTHEAST (389'075'W 1119.23 FEET, THENCE N00'3047'E 2001 FE FEET, THENCE SOUTHOFT, THENCE SOUTHOFT, SOUTHOFT 0.89'0225'W 57.39 FEET, THENCE SOUTHOFT 0.89'225'W 57.39 FEET, THENCE SOUTHOFT 0.89'225'W 57.39 FEET, THENCE SOUTHOFT 84'02'W 2000 FEET, THENCE SOUTHOFT 0.89'22'W 27.00 FEET, THENCE SOUTHOFT 0.89'21'W 2000 FEET, FEET, FEET, FEET, FEET, FEET, FEET, FEET, FEET, FEET	20RNER OF SAID ET; THENCE N89°07'58"W 21"E 357.93 FEET; EET; THENCE S34°01'02"W "E 60.00 FEET; THENCE
	HALCYON LAKE ESTATES PHASE I	DICATION OF 4075 WEST STREET PER DEGIORGIO SUBI	DIVISION PHASE 3 AND
	CONTAINING 1,424,807.06 SQFT/32.11 ACF	ES, MORE OR LESS	
	THE PURPOSE OF THIS SURVEY IS THE A SUBDIVIVSION AND TO MAKE THE SUB HARMONY WITH EXISTING BOUNDARII	ACCURATELY LOCATE THE EXTERIOR BOUNDARIES OF DIVISION OF THESE LANDS AND MARK THE SAME ON	SAID PROPOSED THE GROUND IN
	NORTH, RANGE 2 WEST, AS MONUMEN 3741.99 FEET(GRID BEARING AND GROU SEWER, SUBDIVISIONS, ROAD RIGHTS (RECORD PROVIDED ON MULTIPLE TITL	Y CORNER AND THE SOUTH QUARTER CORNER OF SEC TED BY WEBER COUNTY SURVEYORS OFFICE. WHICH F ND DISTANCES, SURROUNDING ENTITIES TO INCLUDE F WAY AND INDIVIDUAL PROPERTIES WERR FLACED F WAY AND INDIVIDUAL PROPERTIES WERR FLACED D EXISTING FENCE LINES, EDGES OF ROADS, EXISTIN	BEARS N44°25'34"W IRRIGATION, STORM, JSING DEEDS OF VIDENCE TO INCLUDE
EY			
S ASS	SOCIATED WITH THIS RDINANCE APPLICABLE		
		COUNTY R ENTRY NO. FF	ECORDER TE PAID
		FILE FOR RECORD AND 2020, AT_	
ORI	NEY	IN BOOK PAGE	3
DT		OF OFFICIAL RECORDS RECORDED FOR:	
	<u>MENT</u>	COUNTY RECORDER	
	ONS FOR THIS SUBDIVISION WASTEWATER DISPOSAL	BY:	
PAF	RTMENT		



HALCYON ESTATES PHASE 1 A PRUD **SUBDIVISION**

Part of the SW Quarter of Section 21, Township 6 North, Range 2 West S.L.B&M Weber County, Utah



Scale in Feet

LEGEND

SET REBAR AND CAP MARKED PUBLIC UTILITY / DRAINAGE EASEMENT NO ACCESS (1800 SOUTH) ROADWAY TO BE DEDICATED ON 1800 *'|||||*||

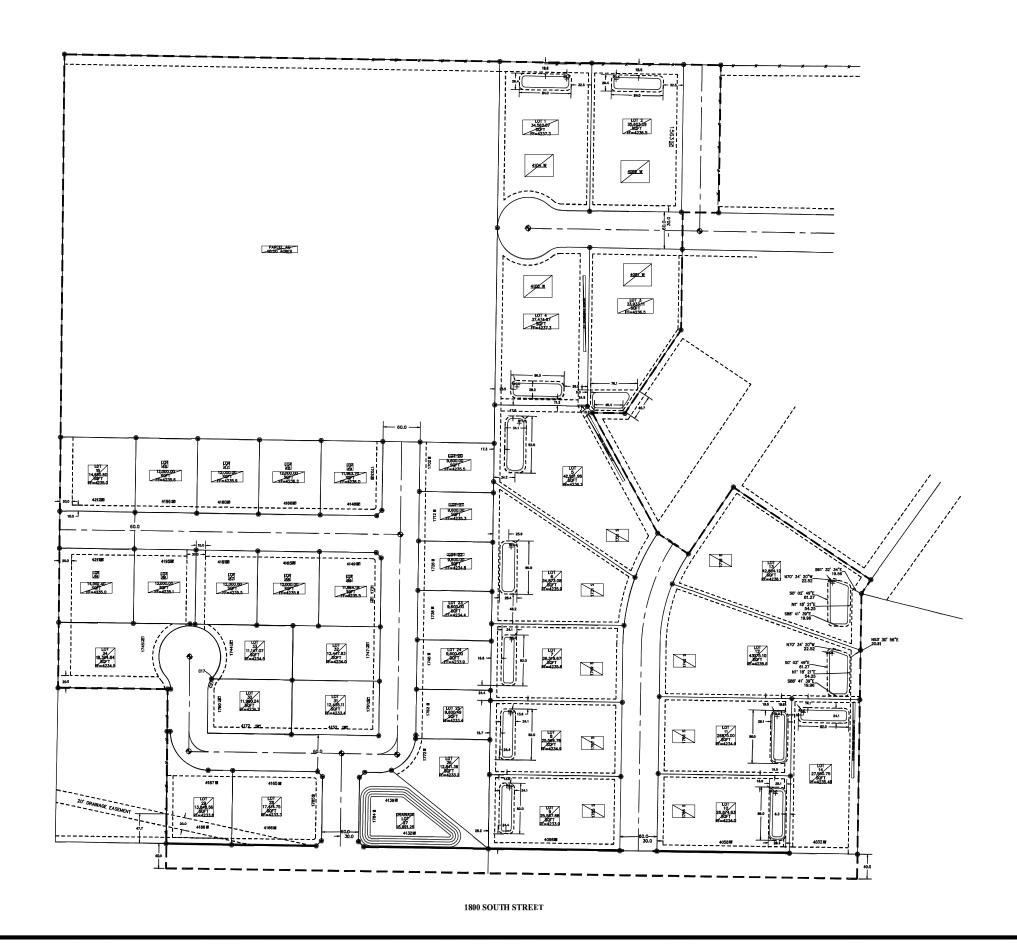


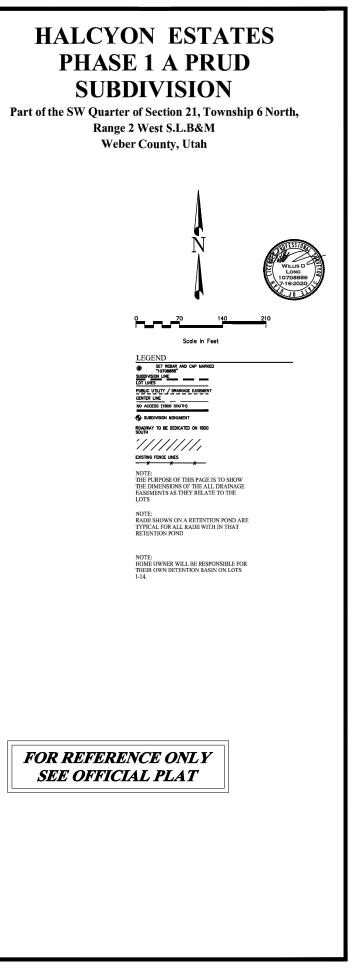
NOTE: DISTANCES TO STRUCTURES SHOWN. IF STRUCTURE IS WITH IN 30' OF THE SUBDIVISION BOUNDARY

NOTE: HOME OWNER WILL BE RESPONSIBLE FOR THER OWN DEFENTION BASIN ON LOTS 1-14. A STORM WATER MAINTENANCE ACREEMENT WILL BE REQUIRED FOR EACH LOT. LOT 27 HAS BEEN DENIGNATED TO MEET THE DRAINAGE REQUIREMENTS FOR LOTE, 15.29 AND LOT 27 REQUIREMENTS FOR LOTS 15-39 AND LOT 27 HAS BEEN DESIGNATED IN ITS ENTIRETY AS A PUBLIC UTILITY EASEMENT

NOTE: AGRICULTURE IS THE PREFERRED USE IN THE AGRICULTURAL ZONES, AGRICULTURAL OPERATIONS AS SPECIFED IN THE LANG USE CODE FOR A PARTICULAR ZONE ARE PERMITTED AT ANY TIME INCLUDING THE OPERATION OF FARM MACHINERY AND NO ALLOWED AGRICULATURAL SHALL BE SUBJECT TO RESTRUCTION ON THE BASIS THAT IT INTERFERSE WITH ACTIVITIES OF FUTURE RESIDENTS OF THISSUBDIVISION.

BASIS OF BEARINGS IS BETWEEN THE WEST QUARTER CORNER AND THE SOUTH QUARTER CORNER OF SECTION 21, TOWNSHIP & NORTH, RANGE 2 WEST, AS MONUMENTED BY WEBER COUNTY SURVEYORS OFFICE. WHICH BEAR M44253'W 371.99 FEET; (CALI DE BEARING AND GROUND DISTANCE), SURRONDING ENTITIES TO INCLUDE IRRIGATION, STORM, SEWER, SUBDIVISIONS, ROAD RIGHTS OF WAY AND INDIVIDUAL PROPERTIES WERE PLACED USING DEEDS OF RECORD PROVIDED ON MULTIPLE TITLE REPORTS AS WELL AS BEST AVAILABLE PHYRCAL EVIDENCE TO INCLUDE FOUND LOT / SUBDIVISION CORNERS AND EXISTING FERCE LINES, EDGES OF ROADS, EXISTING OCCUPATION AND PAROLE EVIDENCE.





LEGEND

PROPERTY	
	BOUNDARY LINE
	CENTERLINE
	RIGHT-OF-WAY LINE
	LOT LINE
·	SECTION LINE
	EASEMENT LINE
	SETBACK LINE
	PROJECT LIMITS
UTILITIES	
SD	STORM DRAINAGE LINE
SS	SANITARY SEWER LINE
w	WATER LINE
———E ———	ELECTRIC LINE
——— F ———	FUEL LINE
T	TELEPHONE LINE
———F0 ———	FIBER OPTIC LINE
сту	CABLE TV LINE
G	NATURAL GAS LINE
	IRRIGATION LINE
SL	STREET LIGHT LINE
TS	TRAFFIC SIGNAL LINE
FM	SANITARY SEWER FORCE MAIN
RW	RECLAIMED WATER LINE
UNK	UNKNOWN UTILITY LINE
OHCTV	OVERHEAD CABLE TV LINE
OHE	OVERHEAD ELECTRIC LINE
OHFO	OVERHEAD FIBER OPTIC LINE
OHT	OVERHEAD TELEPHONE LINE
OHU	OVERHEAD UTILITY LINE
OHW	OVERHEAD WIRE, TYPE AS NOTED
ABAN	ABANDONED LINE
()	INDICATES AS BUILT INFORMATION
55470050	
FEATURES	
	BUILDING FACE
	BUILDING OVERHANG LINE
	TREE/VEGETATION LINE
x	FENCE LINE, BARBED WIRE
o	FENCE LINE, CHAIN LINK
o	FENCE LINE, WOODEN
	FENCE LINE, METAL
	EDGE OF CONCRETE

EDGE OF GRAVEL

GUARD RAILS

RAILROAD TRACKS

EDGE OF PAVEMENT

evuen e

v		111	v		
_	-				

- AERIAL PANEL AIR RELEASE VALVE ы BACKFLOW PREVENTER
- BENCHMAR
- 4 BIKE - ÁÁA
- BOLLARD
- BUSH
- CACTUS
- CATCH BASIN ROUND (CB)
- СВ CATCH BASIN - SQUARE
- CTV CATV MANHOLE
- Π CATV RISER CATV WARNING SIGN CTV
- 60 CLEANOUT
- CONTROL POINT
- CROSSWALK SIGNAL Ā.
- pun CURB INLET m DITCH INLET
- 00 DRY WELL
- PB ELECTRIC CABINET
- J ELECTRIC JUNCTION BOX
- E ELECTRIC MANHOLE
- M ELECTRIC METER
- И ELECTRIC RISER
- Т ELECTRIC TRANSFORMER
- FIBER OPTIC WARNING SIGN FO
- FIRE DEPT CONNECTION
- Q FIRE HYDRANT
- FLAGPOLE
- 0 FOUND MONUMENT
- ⊳Q⊲ FOUND QUARTER SECTION
- ÷. FOUND SECTION CORNER
- G GAS METER
- GAS RISER
- βV GAS VALVE
- GAS WARNING SIGN
- GATE POST
- \leftarrow GUY ANCHOR
- 6 HANDICAP IRRIGATION CONTROL
- IRRIGATION VALVE
- IRRIGATION METER
- Θ (\square) COMBINATION AIR-VAC
- $\langle \gamma \rangle$ LEFT AND RIGHT TURN
- 5 LEFT TURN
- × × LIGHT - 2 ARMS
- ⊶× LIGHT - ARM
- ٥ LIGHT - GROUND
- × LIGHT - ROUND
- Θ MAILBOX

È RIGHT TURN S SANITARY SEWER MANHOLE SET MONUMENT -0-SET QUARTER SECTION CORNER ÷ SET SECTION CORNER SIGN -.♥.▲ SPEED BUMP SPRINKLER HEAD SPRINKLER VALVE Å 8 STANDPIPE D STORM DRAIN MANHOLE 4 STRAIGHT AND LEFT TURN (p> STRAIGHT AND RIGHT TURN STRAIGHT ARROW Ŷ STREET LIGHT JUNCTION BOX \oplus SURVEY MONUMENT (T) TELEPHONE MANHOLE TELEPHONE RISER -<u>ī</u>-TELEPHONE WARNING SIGN TESTHOLE 9 TRAFFIC SIGNAL TRAFFIC SIGNAL JUNCTION BOX 191 ¥−? TRAFFIC SIGNAL LIGHT POLE TRAFFIC SIGNAL LOOP TRAFFIC SIGNAL POLE F°. TREE - CONIFEROUS \odot TREE - DECIDUOUS TREE - PALM ß UG CATV VAULT E UG ELECTRIC VAULT F UG FIBER OPTIC VAULT G UG GAS VAULT T UG TELEPHONE VAULT U UG UNKNOWN VAULT Ŵ UG WATER VAULT Ū, UNKNOWN CABINET U UNKNOWN JUNCTION BOX U UNKNOWN MANHOLE UNKNOWN RISER W WATER HANDHOLE

MW

-0-

PN

MONITORING WELL

POST INDICATOR VALVE

POLE

- W WATER MANHOLE
- $\langle W \rangle$ WATER METER
- WATER SPIGOT
- \bowtie WATER VALVE
- 0 WATER WELL

- **GENERAL NOTES**
- 1. CONFLICTING WORK CONDITIONS.
- ALL BE FIELD VERIFIED.
- OWNER BEFORE PROCEEDING WITH ANY WORK INVOLVED.

- HE PROJECT
- POWER LINES.
- 9. ON THIS PROJECT
- REGULATIONS.
- H ANY DESIGN WORK CHANGES SHALL BE BORN BY THE CONTRACTOR AND/OR O
- 13. CONTRACTOR SHALL BE RESPONSIBLE FOR SAFETY AND PROTECTION WITHIN AND ADJACENT TO THE JOB SITE.
- AS INSPECTION NOR APPROVAL OF CONSTRUCTION
- BE MAINTAINED IN CONTINUOUS SERVICE THROUGHOUT THE ENTIRE CONTRACT PERIOD
- CONCERNED WITH THE DISRUPTION AND RECONSTRUCTION.
- 19. COMPACTION NOTES: ALL FILL MATERIAL IN ROAD RIGHT-OF-WAY OR UNDER PERMANENT STRUCTURES SHALL BE
- MATERIAL
- WILL CONFIRM TO THESE STANDARDS.
- 23. CONTRACTOR TO ENSURE THAT CAST-IN-PLACE MANHOLES ARE DESIGNED BY A LICENSED STRCUTURAL ENGINEER TO MEET H20 LIVE LOADING

THE CONTRACTOR SHALL COORDINATE WORK SCHEDULES WITH THE OWNER'S REPRESENTATIVE TO PREVENT ANY

2. LOCATIONS, ELEVATIONS AND DIMENSIONS OF EXISTING UTILITIES, STRUCTURES AND OTHER FEATURES ARE SHOWN ACCORDING TO THE BEST INFORMATION AVAILABLE AT THE TIME OF THE PREPARATION OF THESE PLANS, BUT DO NOT PURPORT TO BE ABSOLUTELY CORRECT AND ARE APPROXIMATE. THE CONTRACTOR SHALL BE RESPONSIBLE FOR VERIFYING LOCATIONS, ELEVATIONS AND DIMENSIONS OF ALL EXISTING UTILITIES, STRUCTURES AND OTHER FEATURES AFFECTING THIS WORK AND AVOIDING DAMAGE TO SAME.

3. LOCATIONS, DIMENSIONS, AND ELEVATION OF ALL EXISTING UTILITIES AND INFRASTRUCTURE ARE APPROXIMATE AND

4. THE CONTRACTOR SHALL VERIFY ALL DIMENSIONS BEFORE STARTING WORK AND SHALL IMMEDIATELY NOTIFY THE OWNER OF ANY DISCREPANCIES, ADDITIONALLY, ALL OMISSIONS OR CONFLICTS BETWEEN THE VARIOUS ELEMENTS OF THE WORKING DRAWINGS AND/OR SPECIFICATIONS SHALL BE BROUGHT TO THE ATTENTION OF THE ENGINEER AND

5. UNLESS DETAILED, SPECIFIED OR INDICATED OTHERWISE, CONSTRUCTION SHALL BE AS INDICATED IN THE APPLICABLE TYPICAL DETAILS AND GENERAL NOTES. TYPICAL DETAILS ARE MEANT TO APPLY EVEN THOUGH NOT REFERENCED AT SPECIFIC LOCATIONS OR ON SPECIFIC DRAWINGS.

6. SCREENING OR SHADING OF WORK IS USED TO INDICATE EXISTING COMPONENTS OR TO DE-EMPHASIZE PROPOSED. MPROVEMENTS TO HIGHLIGHT SELECTED TRADE WORK. REFER TO CONTEXT OF EACH DRAWING FOR USAGE

7. CONTRACTOR SHALL PREPARE AND FURNISH TO THE OWNER A SET OF AS-BUILT DRAWINGS AT THE COMPLETION OF

8. CONTRACTOR SHALL KEEP ALL CONSTRUCTION EQUIPMENT AT LEAST 10' FROM EXISTING OVERHEAD POWER LINES. IF THIS IS NOT FEASIBLE, CONTACT THE UTILITY OWNER TO INSTALL A TEMPORARY PROTECTIVE COVERING ON THE

DRAWINGS SHOWING GENERAL SYMBOLOGY ARE STANDARD DRAWINGS. ALL SYMBOLS ARE NOT NECESSARILY USED

10. ALL DESIGN, CONSTRUCTION, AND INSPECTION SHALL BE IN CONFORMANCE WITH ALL APPLICABLE CODES AND

11. DRAWINGS INDICATE THE FINISHED PRODUCT. THEY DO NOT INDICATE A METHOD OF CONSTRUCTION. CONTRACTOR SHALL TAKE ALL PRECAUTIONS NECESSARY TO PROTECT NEW AND EXISTING STRUCTURES DURING CONSTRUCTION SUCH PRECAUTIONS SHALL INCLUDE, BUT NOT BE LIMITED TO, BRACING, SHORING FOR CONSTRUCTION EQUIPMENT

12. THE CONTRACTOR SHALL BE RESPONSIBLE FOR COORDINATING ALL REQUIRED DESIGN CHANGES. COST ASSOCIATED

14. OBSERVATION VISITS TO THE JOB SITE BY FIELD REPRESENTATIVES OF THE ENGINEER SHALL NEITHER BE CONSTRUED

15. IT IS THE RESPONSIBILITY OF THE CONTRACTOR TO NOTIFY THE APPROPRIATE UTILITY COMPANIES BEFORE BEGINNING THE ADPROPRIATE UTILITY COMPANIES LOCATE ANY UTILITY LOCATIONS WHICH MIGHT INTERFERE WITH CONSTRUCTION. THE CONTRACTOR SHALL BE RESPONSIBLE FOR MAINTAINING SERVICE OF EXISTING UTILITIES AND FOR RESTORING ANY UTILITIES DAMAGED DUE TO CONSTRUCTION AT NO ADDITIONAL COST TO THE OWNER

16. CONTINUOUS SERVICE - UNLESS OTHERWISE REQUIRED, ALL UTILITIES, BOTH UNDERGROUND AND OVERHEAD, SHALL

17. ACCIDENTAL INTERRUPTION OF SERVICE - IN THE EVENT OF INTERRUPTION OF OTHER UTILITY SERVICES AS A RESULT OF ACCIDENTAL BREAKAGE, THE CONTRACTOR SHALL PROMPTLY NOTIFY THE APPROPRIATE RESPONSIBLE AUTHORITY. THE CONTRACTOR SHALL THEN COOPERATE WITH THAT AUTHORITY TO RESTORE SERVICE AS SOON AS POSSIBLE.

18. TEMPORARY INTERRUPTION AND RELOCATION - IF THE CONTRACTOR DESIRES TO DISRUPT ANY UTILITY OR APPURTENANCE, THE CONTRACTOR SHALL MAKE THE NECESSARY ARRANGEMENTS AND AGREEMENTS WITH THE OWNER OR OPERATOR OF THE RESPECTIVE UTILITY AND SHALL BE COMPLETELY RESPONSIBLE FOR ALL COSTS

PLACED WITH A MAXIMUM OF 6 INCH LIFTS AND COMPACTED TO 95% OF THE "MODIFIED PROCTOR" TEST, ASTM D1557 / AASHTO T180 UNLESS OTHERWISE SPECIFIED, MOISTURE CONTENT SHALL BE WITHIN 2% +/- OF OPTIMUM.

20. SUBGRADE SHALL BE SCARIFIED, MOISTURE CONDITIONED, AND RE-COMPACTED PRIOR TO THE PLACEMENT OF ANY FILL

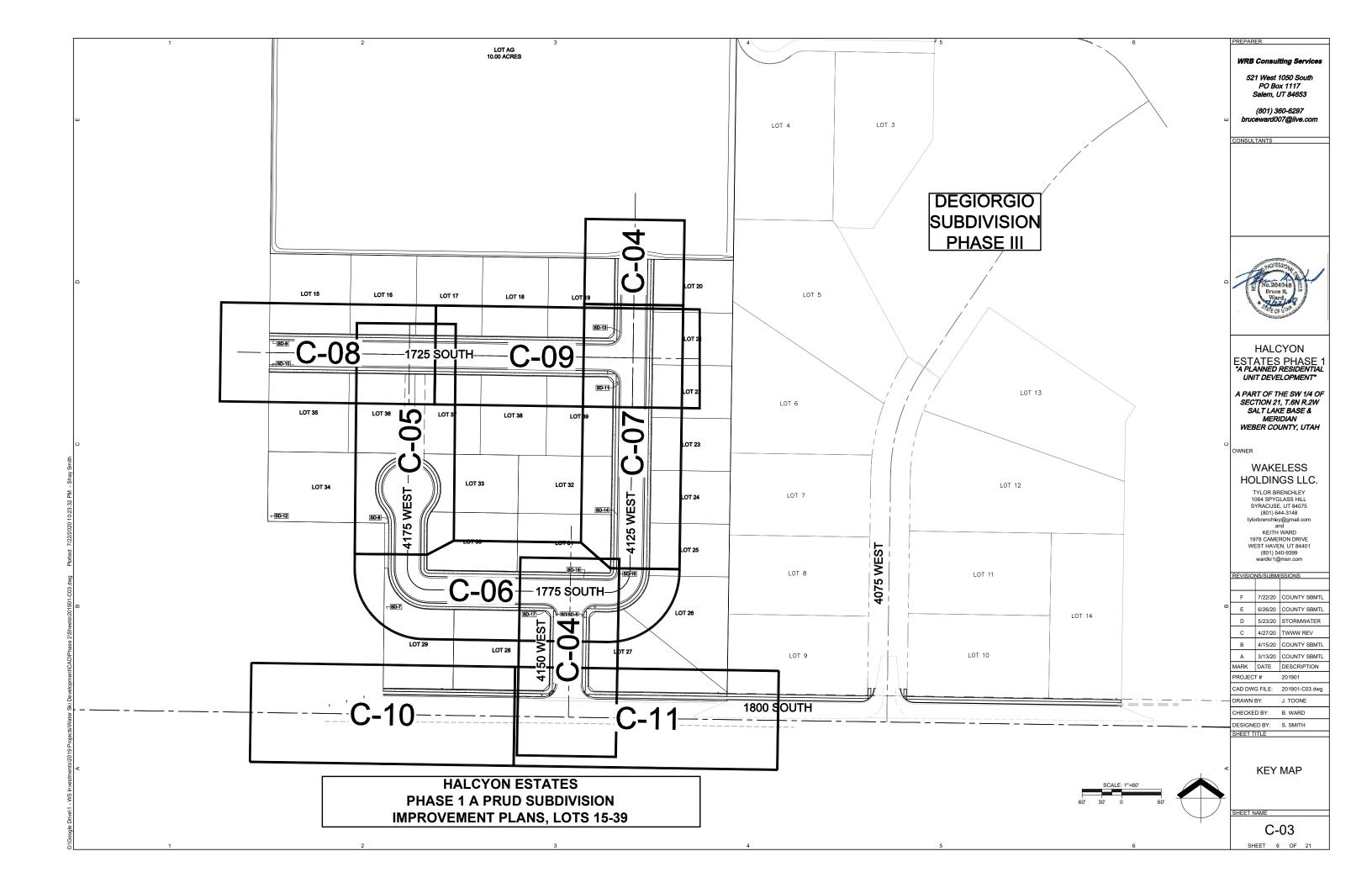
21. THE CONTRACTOR SHALL BE RESPONSIBLE TO OBTAIN ALL NECESSARY CITY, COUNTY, STATE, AND FEDERAL PERMITS REQUIRED TO COMPLETE THE WORK AS DESCRIBED HEREIN.

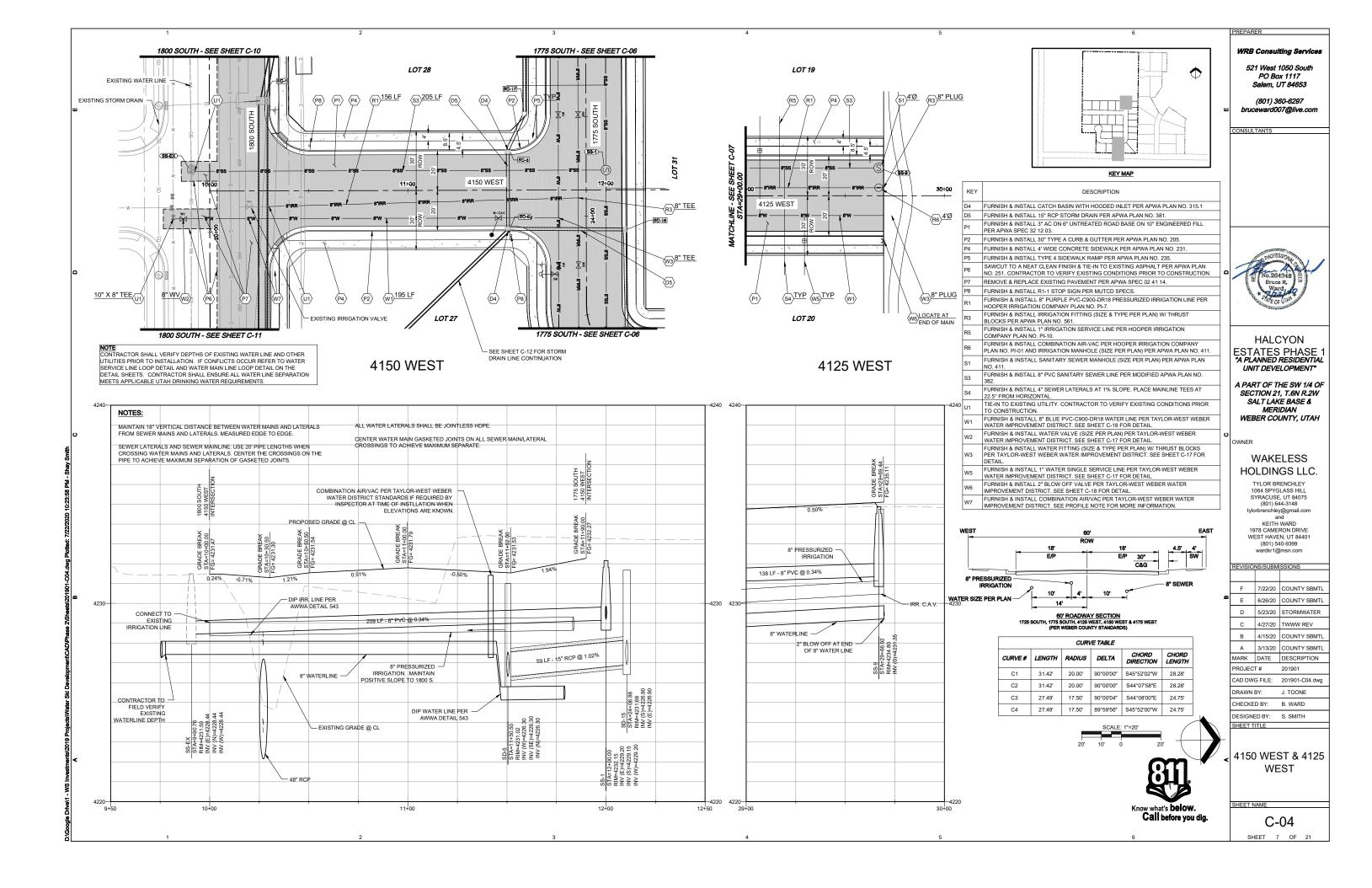
22. THE HOOPER IRRIGATION COMPANY PRESSURIZED IRRIGATION STANDARDS AND SPECIFICATIONS ARE INCLUDED BY REFERENCE. THE CONTRACTOR SHALL ENSURE THAT ALL WORK ON THE PRESSURIZED IRRIGATION INFRASTRUCTURE

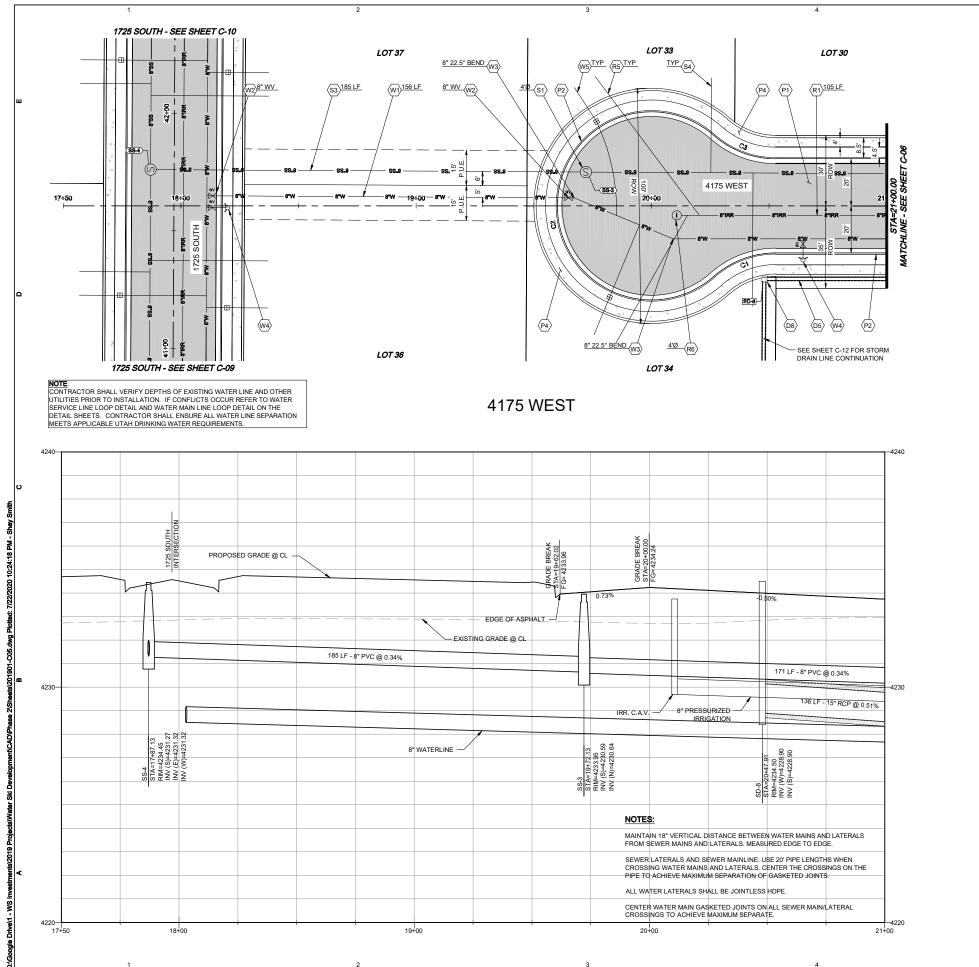


	PREPAR	ER	
	WRB	Consul	ting Services
			-
	52	PO Bo	1050 South x 1117
	6	Salem, L	IT 84653
		(801) 30	60-6297
ш	bruc	eward00)7@live.com
	CONSUL	TANTS	
	CONSUL	TANTS	
	6	PHOFES	SIONA
۵		No.264	Rich
	10	Bruce	R
	60	* STATE OF	AND THE REAL
		* STATE OF	WIAH STAR
		HALC	YON
			PHASE 1
	"A PL⁄	ANNED	RESIDENTIAL
		TDEVE	LOPMENT"
			HE SW 1/4 OF , T.6N R.2W
		ALT LAK	E BASE &
	WEE		DIAN UNTY, UTAH
U	OWNER		
	۱ I	NAKF	
			GS LLC.
	1	YLOR BR	ENCHLEY
		YRACUSE	LASS HILL , UT 84075
	tylc	(801) 64 orbrenchley	/@gmail.com
		ar KEITH	WARD
	19 WE	EST HAVE	RON DRIVE N, UT 84401
		(801) 54 wardkr1@	
	REVISIO	NS/SUBMI	SSIONS
	F	7/22/20	COUNTY SBMTL
в	E	6/26/20	COUNTY SBMTL
	D	5/23/20	STORMWATER
	С	4/27/20	TWWW REV
	B A	4/15/20 3/13/20	COUNTY SBMTL
	A MARK	3/13/20 DATE	DESCRIPTION
	PROJEC		201901
	CAD DW	G FILE:	201901-C02.dwg
	DRAWN	BY:	J. TOONE
	CHECKE		B. WARD
	DESIGNE SHEET T		S. SMITH
		TILC	
A		LEGE	ND &
٨		LEGE IERA	ND & L NOTES
A		LEGE IERA	ND & L NOTES
A	GEN	IERA	ND & L NOTES
A		IERA	L NOTES

SHEET 5 OF







D5 D8 P1 APWA SPEC 32 12 03. P2 P4 R1 R5 NO. PI-10. R6 S1 S3 S4 FROM HORIZONTAL W1 W2 W3 W4 W5

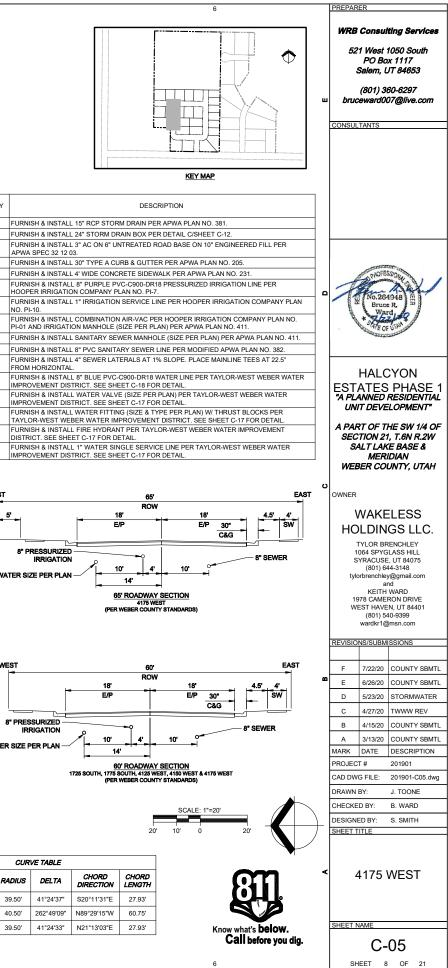
KEY

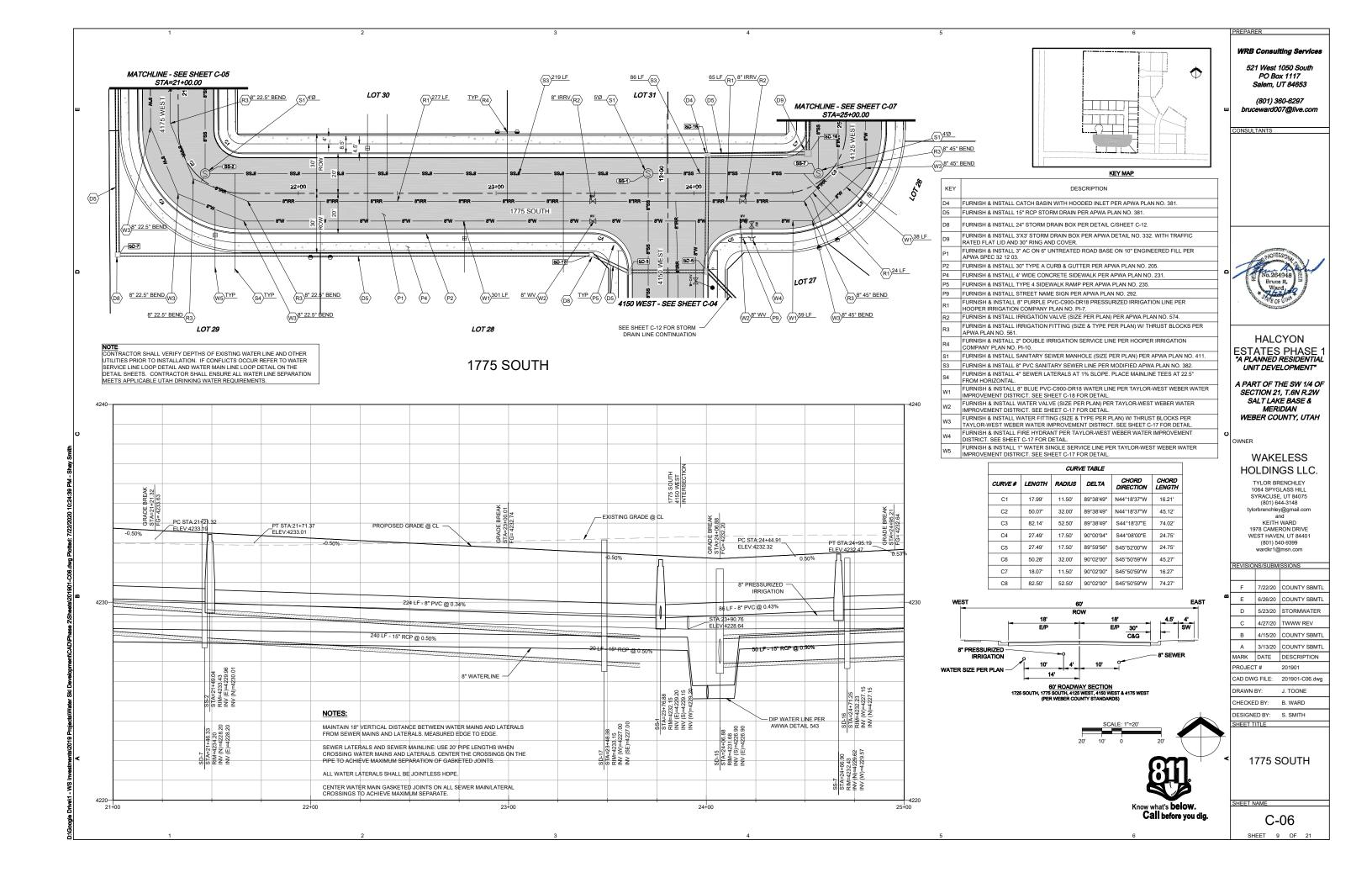


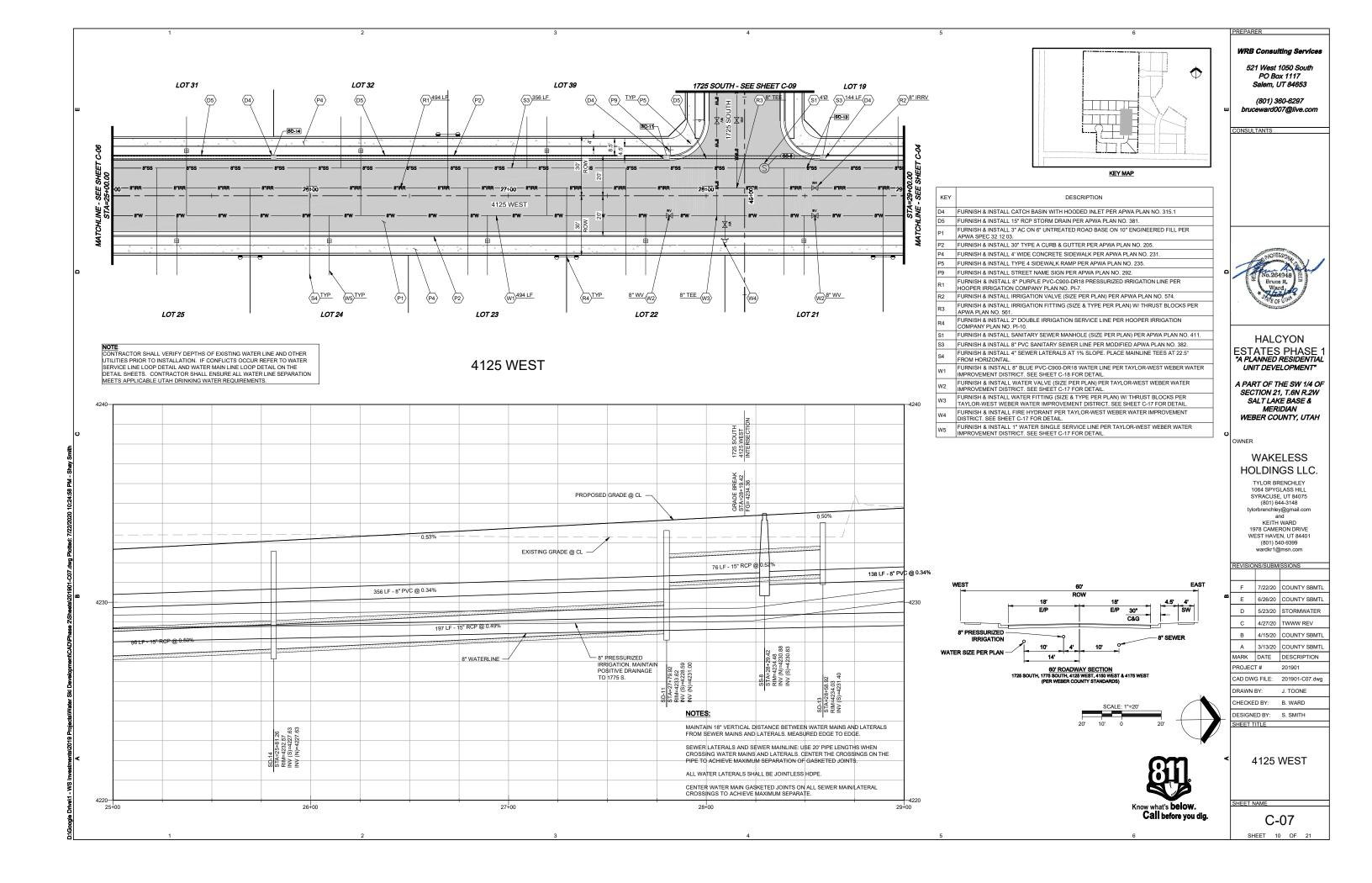


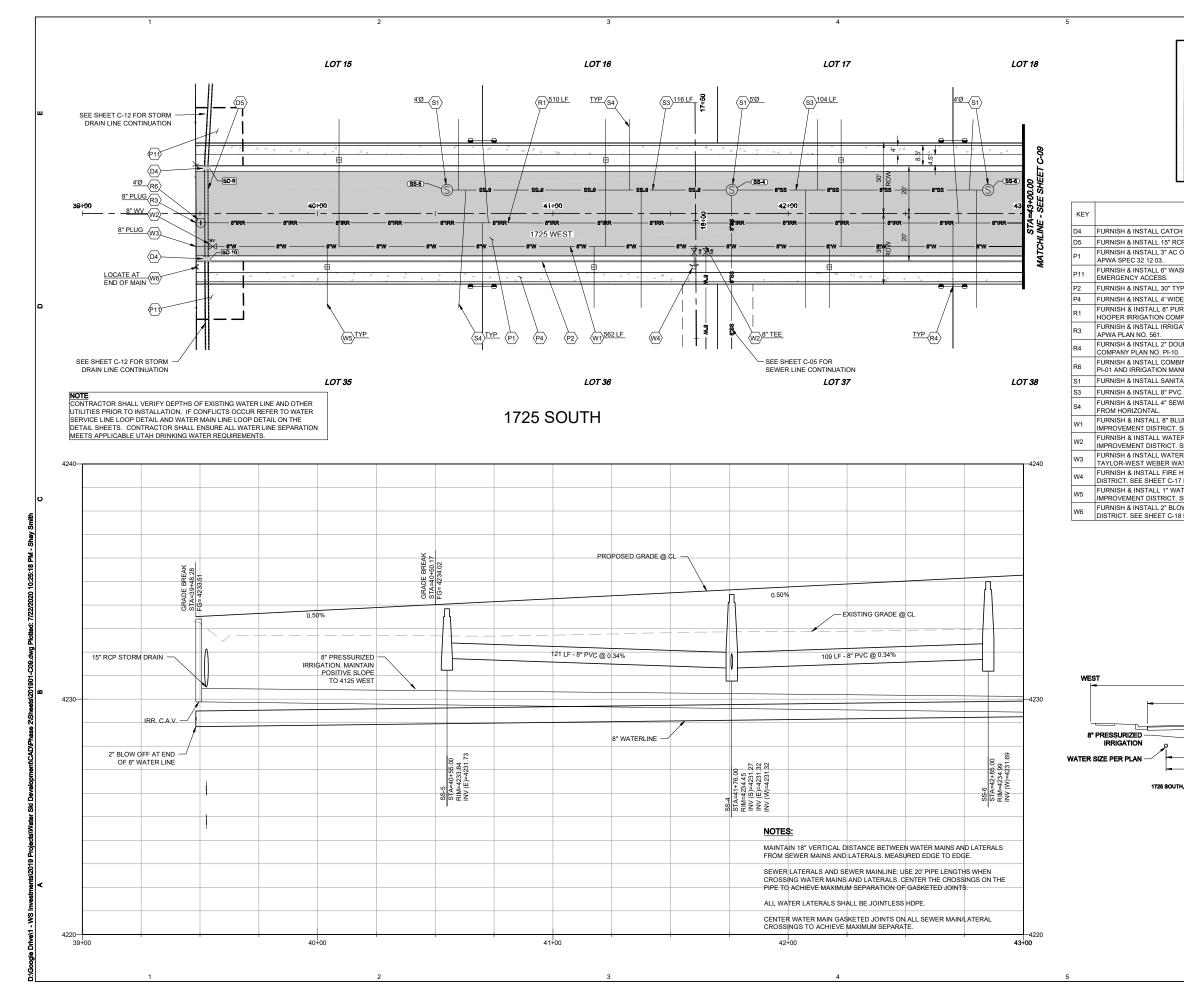
WATER SIZE PER PLAN

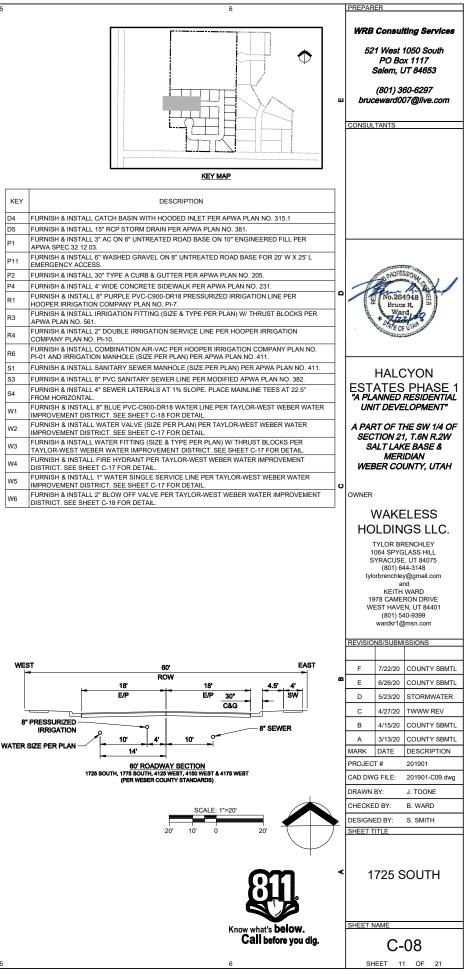
		CUR	VE TABLE
CURVE #	LENGTH	RADIUS	DELTA
C1	28.55'	39.50'	41°24'37"
C2	185.78'	40.50'	262°49'09"
C3	28.55'	39.50'	41°24'33"

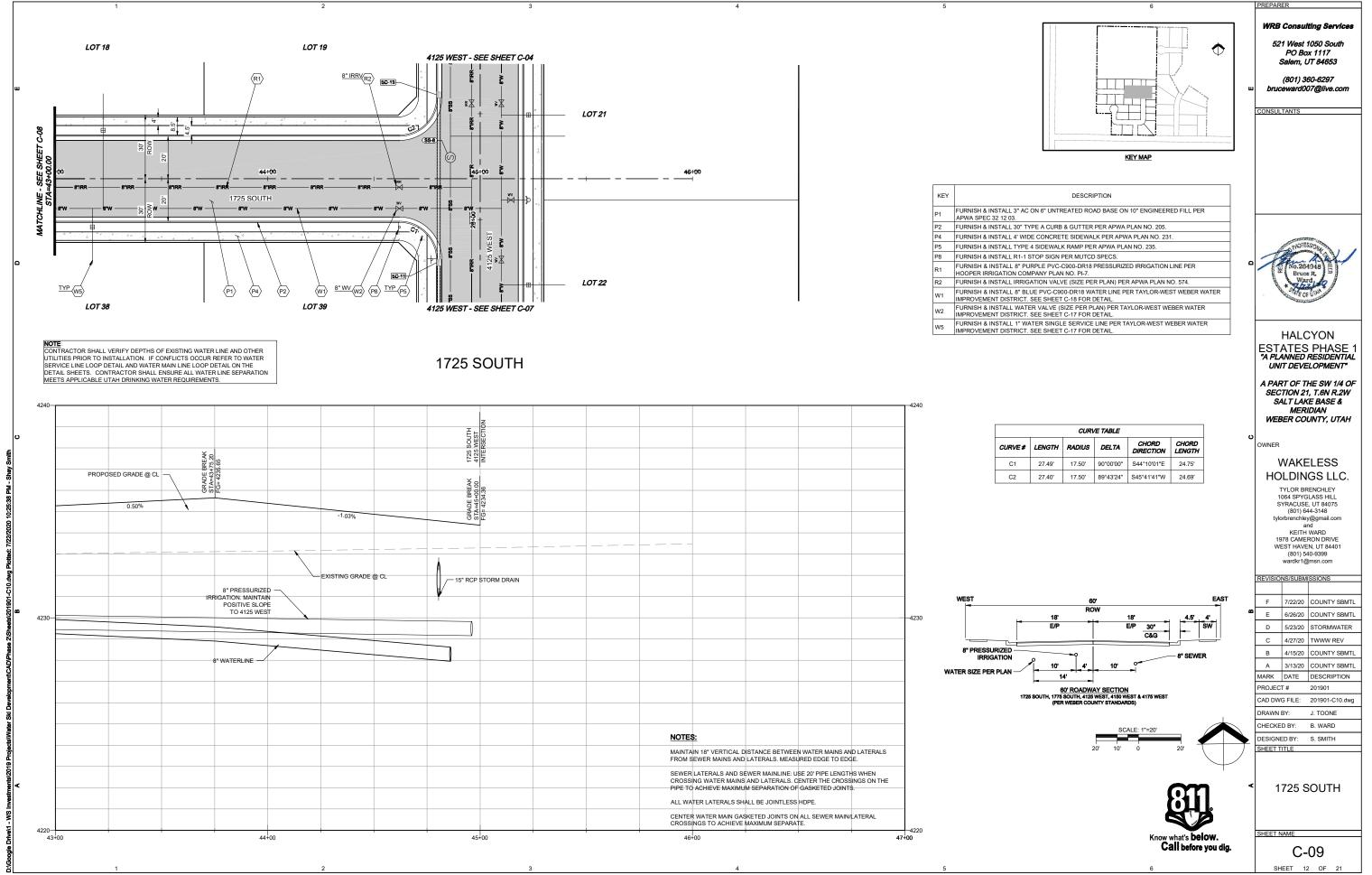


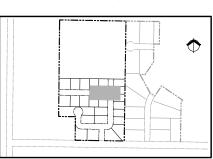


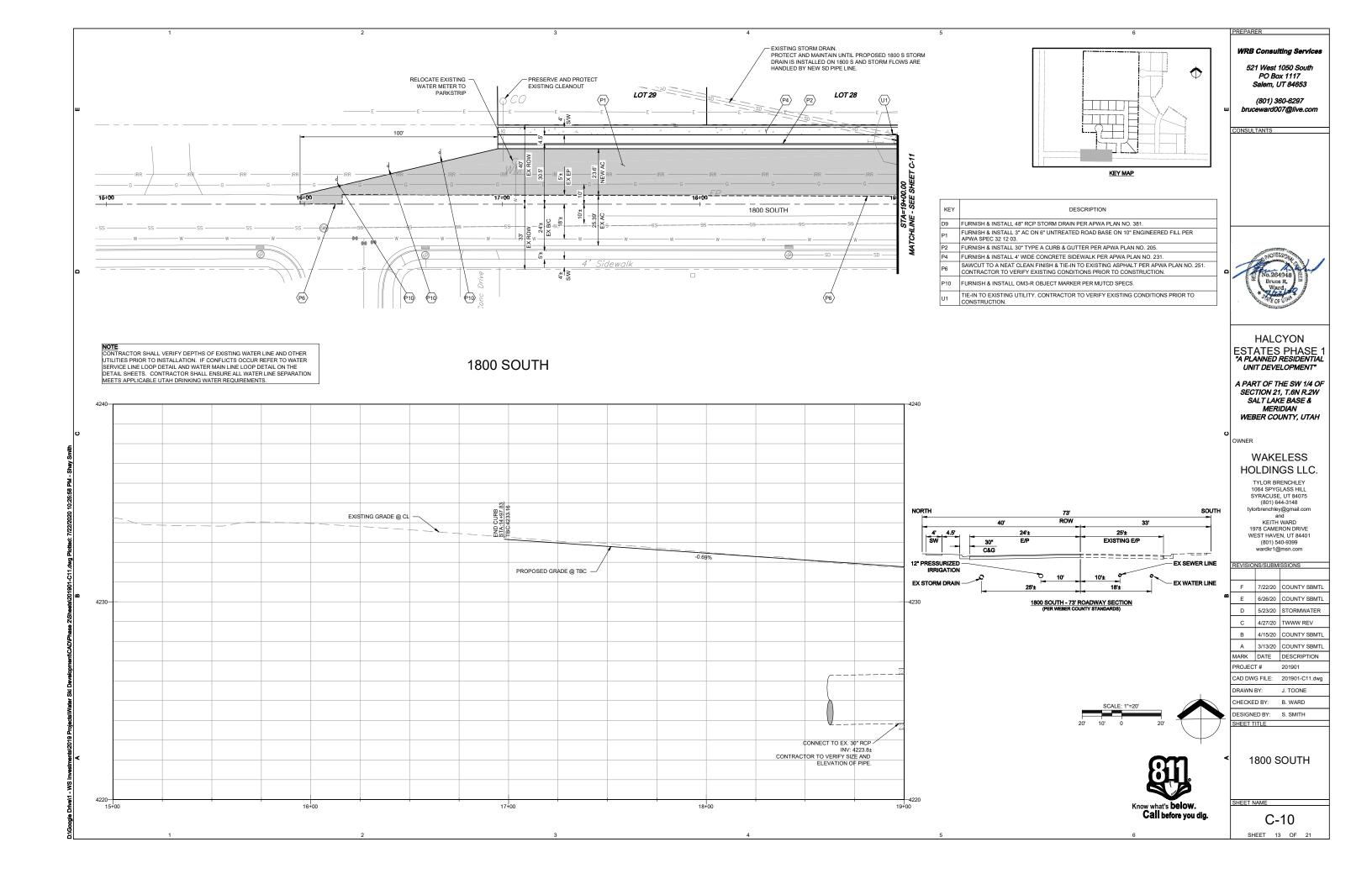


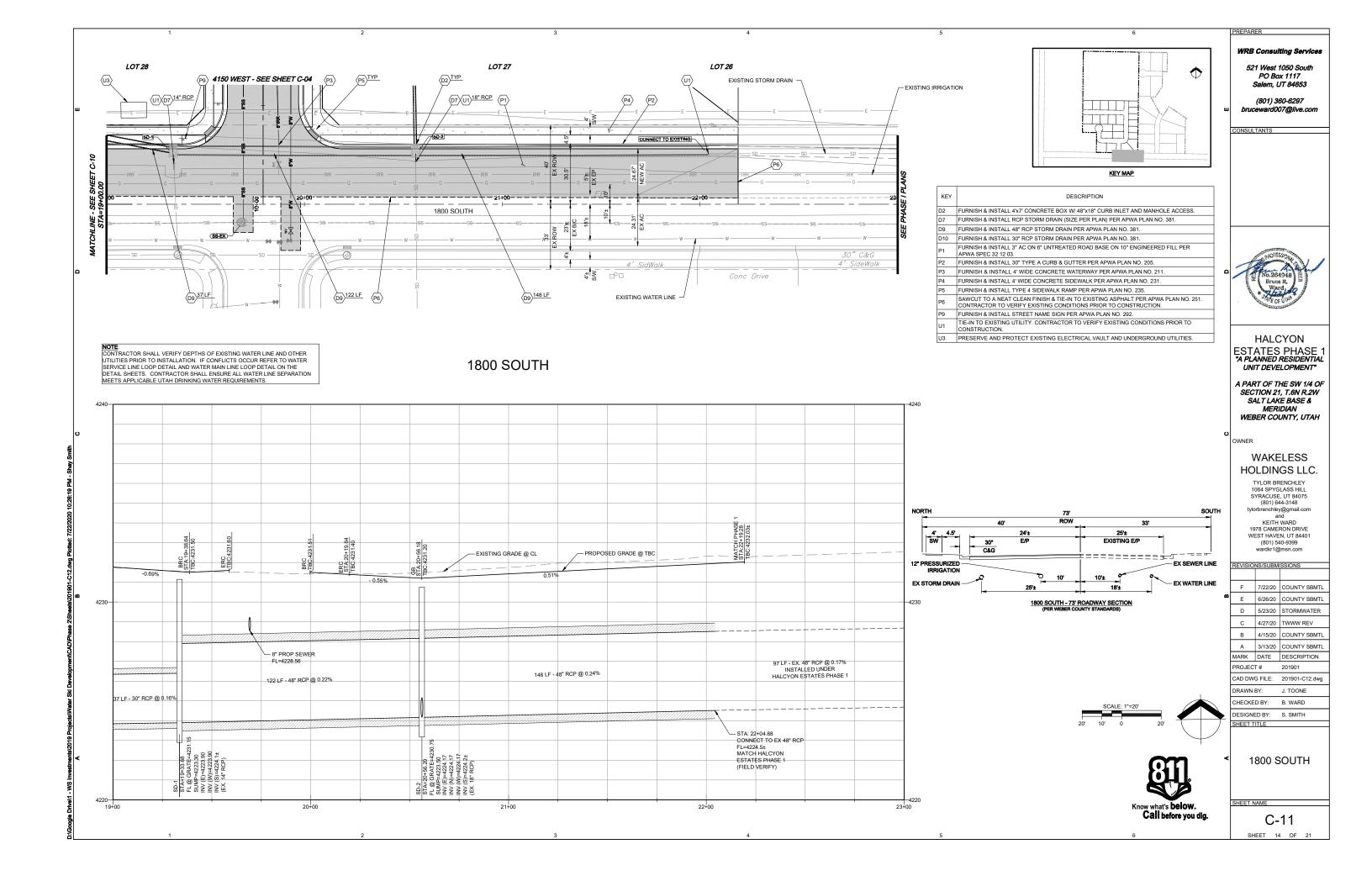


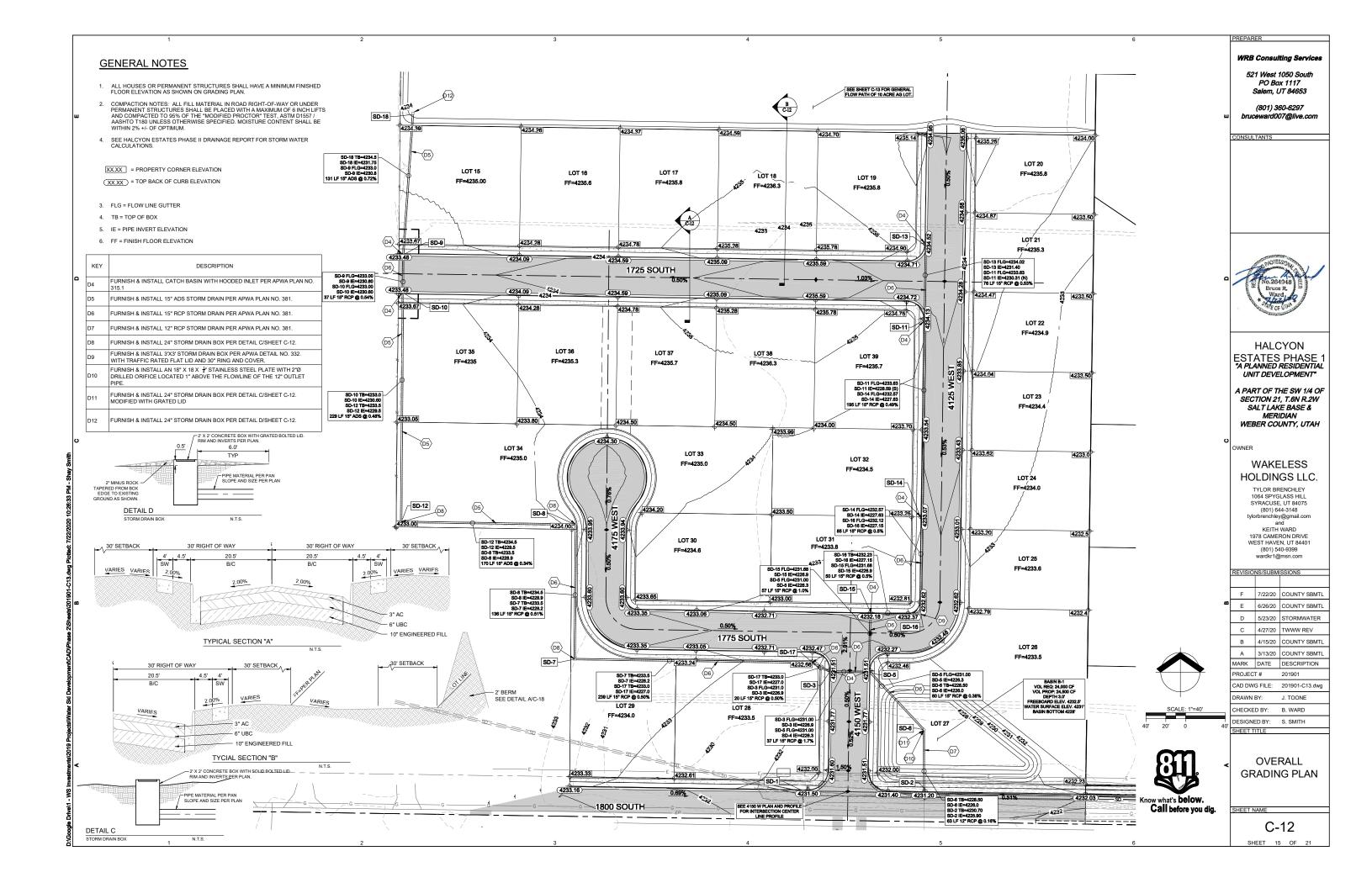


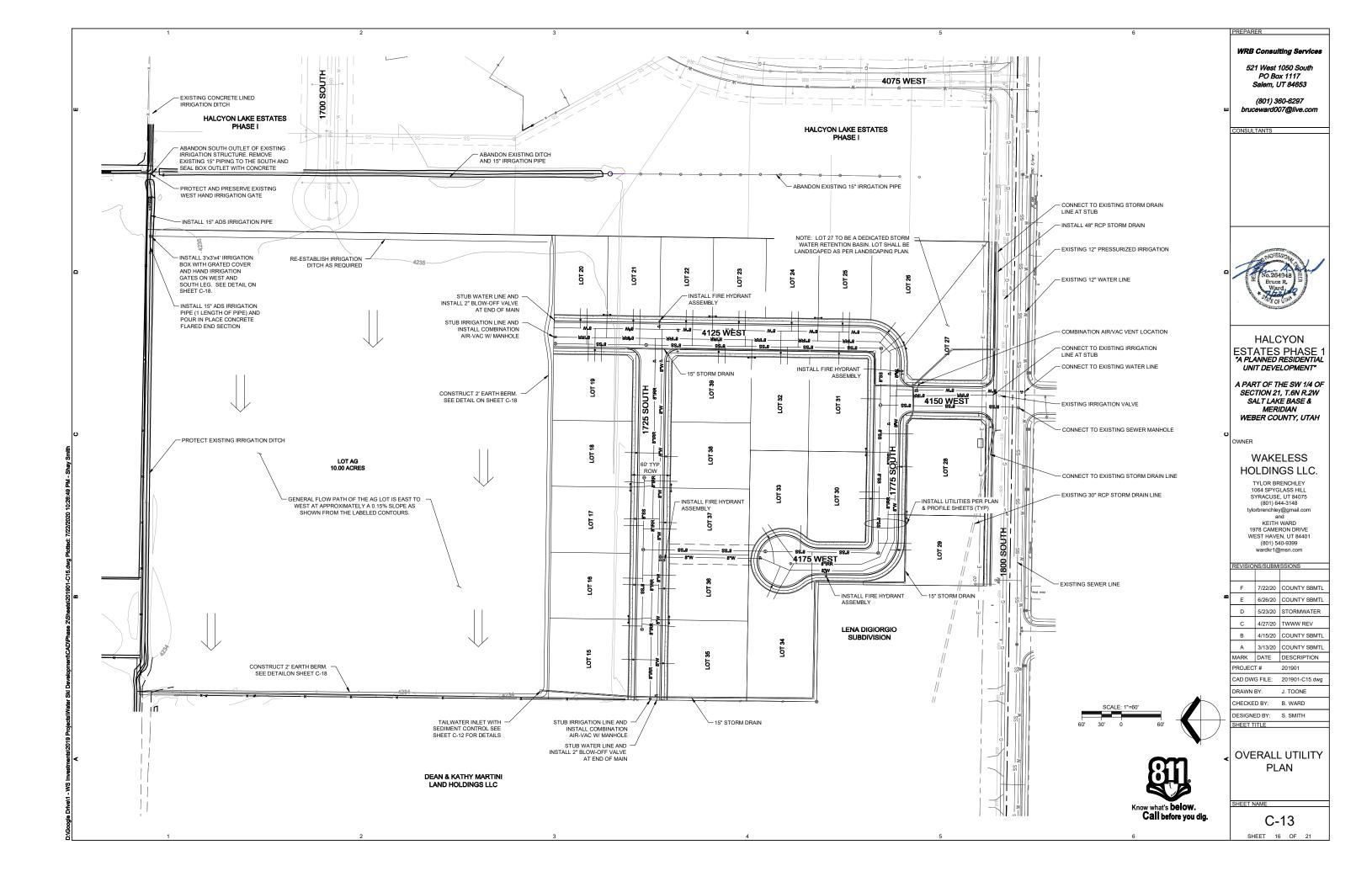


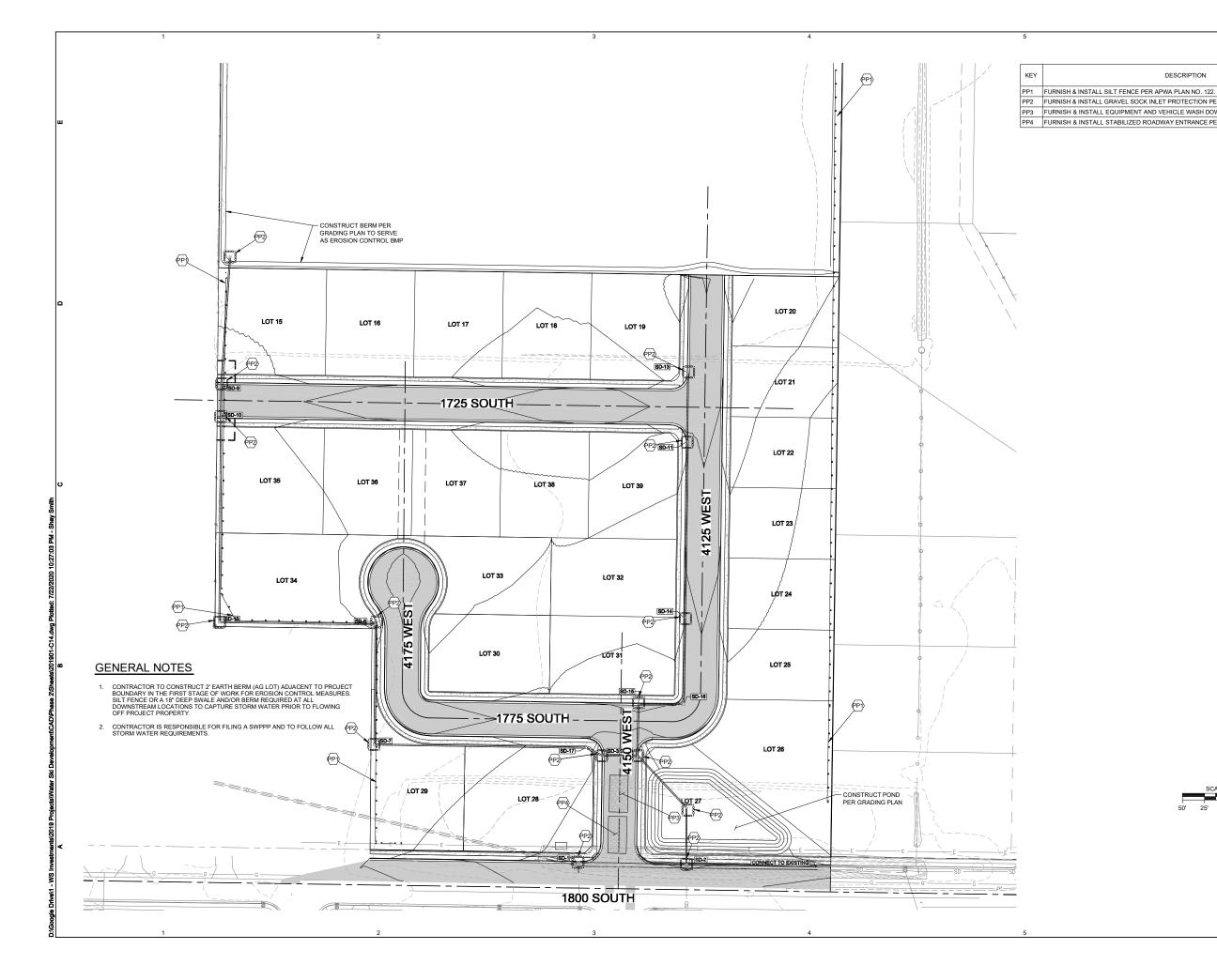






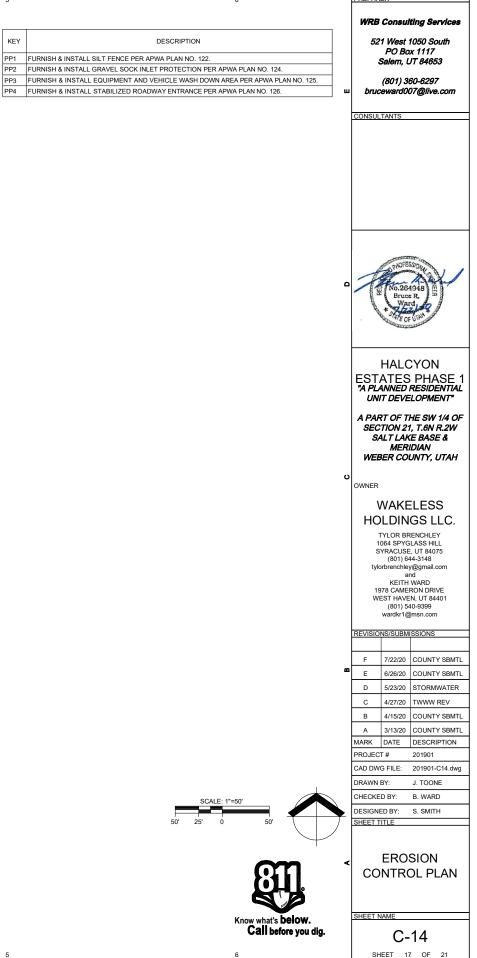









PREPARER





	PREPAR	ER	
	WDB	Coneul	ting Services
		PO Bo	1050 South x 1117
	8	Salem, L	IT 84653
ш	bruc		60-6297)7@live.com
-	Diac	onardot	// @///0.com
	CONSUL	TANTS	
		ALCONTRACTOR OF	an an
	-	PHOFE	SONIE /
		No.26	
	autor of	B 117-	
		* STATE OF	UTAN DATA
			YON
			PHASE 1
	"A PL/	ANNED	RESIDENTIAL
			HE SW 1/4 OF , T.6N R.2W
			E BASE &
	WEE		UNTY, UTAH
υ			
	OWNER		
	OWNER		
	V		LESS
	۱ HO	LDIN	GS LLC.
	\ HO	LDIN	GS LLC. ENCHLEY LASS HILL
	لا HO ۱۱ ۶	LDIN TYLOR BF 064 SPYG YRACUSE (801) 64	GS LLC. EENCHLEY LASS HILL 4, UT 84075 44-3148
	لا HO ۱۱ ۶	LDIN TYLOR BF 064 SPYG YRACUSE (801) 64	GS LLC. ENCHLEY LASS HILL 5, UT 84075 I4-3148 @ggmail.com
	HO 11 11 11 11 11 11 11 11 11	LDIN TYLOR BF 064 SPYG YRACUSE (801) 64 orbrenchley ar KEITH 178 CAME EST HAVE	GS LLC. HENCHLEY LASS HILL 4. UT 84075 44-3148 (@gmail.com dd WARD RON DRIVE N, UT 84401
	HO 11 11 11 11 11 11 11 11 11	LDIN TYLOR BF 064 SPYG YRACUSE (801) 64 orbrenchleg ai KEITH 178 CAME	GS LLC. ENCHLEY LASS HILL , UT 84075 44-3148 (@gmail.com vd WARD RON DRIVE N, UT 84401 10-9399
	HO 11 11 11 11 11 11 11 11 19 Wt	LDIN TYLOR BF 064 SPYG YRACUSE (801) 64 orbrenchley ar KEITH 178 CAME EST HAVE (801) 54	GS LLC. ENCHLEY LASS HILL , UT 84075 14-3148 (@gmail.com dd WARD RON DRIVE N, UT 84401 10-9399 jmsn.com
	HO 11 11 11 11 11 11 11 11 19 Wt	LDIN TYLOR BF 064 SPYG YRACUSE (801) 64 orbrenchley ai KEITH 78 CAME EST HAVE (801) 54 wardkr1@	GS LLC. ENCHLEY LASS HILL , UT 84075 14-3148 (@gmail.com dd WARD RON DRIVE N, UT 84401 10-9399 jmsn.com
8	HO 11 13 19 Wf REVISIO	LDIN TYLOR BF 064 SPYG YRACUSE (801) 64 rbrenchle at KEITH 178 CAME SST HAVE (801) 54 wardkr1@ NS/SUBM 7/22/20	GS LLC. ENCHLEY LASS HILL , UT 84075 14-3148 (@gmail.com d WARD RON DRIVE N, UT 84401 10-9399 jmsn.com SSIONS COUNTY SBMTL
в	L HO 11 11 19 WH REVISIO	LDIN TYLOR BF 064 SPYG YRACUSE (801) 6- (801) 5- (801) 5-	GS LLC. ENCHLEY LASS HILL , UT 84075 14-3148 (@gmail.com dd WARD RON DRIVE N, UT 84401 10-9399 msn.com SSIONS COUNTY SBMTL COUNTY SBMTL
в	HO 11 13 19 Wf REVISIO	LDIN TYLOR BF 064 SPYG YRACUSE (801) 64 rbrenchle at KEITH 178 CAME SST HAVE (801) 54 wardkr1@ NS/SUBM 7/22/20	GS LLC. ENCHLEY LASS HILL , UT 84075 14-3148 (@gmail.com d WARD RON DRIVE N, UT 84401 10-9399 jmsn.com SSIONS COUNTY SBMTL
В	L HO 11 11 15 S tyle 19 WR REVISIO	LDIN TYLOR BF 064 SPYG (801) 6- vrbrenchley KEITH 778 CAME- EST HAVE (801) 5- wardkr1@ 7/22/20 6/26/20 5/23/20	GS LLC. ENCHLEY LASS HILL , UT 84075 14-3148 (@gmail.com dd WARD RON DRIVE N, UT 84401 10-9399 msn.com SSIONS COUNTY SBMTL COUNTY SBMTL STORMWATER
В	REVISIO F C B A	LDIN YLOR BR 064 SPYG (801) 6- (801) 6- KEITH 78 CAME EST HAVE (801) 5- (801) 5- (802)	GS LLC. ENCHLEY LASS HILL , UT 84075 14-3148 (@gmail.com dd WARD RON DRIVE RON DRIVE N, UT 84401 10-9399 msn.com SSIONS COUNTY SBMTL COUNTY SBMTL STORMWATER TWWW REV COUNTY SBMTL COUNTY SBMTL
В	REVISIO F C B MARK	LDIN YLOR BR 064 SPYG (801) 6- (801) 6- (801) 6- KEITH 78 CAME SST HAVE (801) 5- (801) 6- (801) 5- (801) 6- (801) 5- (801) 5- (801) 6- (801) 5- (801) 6- (801) 6- (801) 6- (801) 6- (801) 6- (801) 6- (801) 6- (802)	GS LLC. ENCHLEY LASS HILL , UT 84075 14-3148 (@gmail.com dd WARD RON DRIVE RON DRIVE N, UT 84401 10-9399 msn.com SSIONS COUNTY SBMTL COUNTY SBMTL COUNTY SBMTL COUNTY SBMTL COUNTY SBMTL DESCRIPTION
Β	REVISIO F C B A	LDIN YLOR BR 064 SPYG (801) 6- (801) 6- KEITH 78 CAME: SST HAVE (801) 5- (801) 5- (802) 5- (802	GS LLC. ENCHLEY LASS HILL , UT 84075 14-3148 (@gmail.com dd WARD RON DRIVE RON DRIVE N, UT 84401 10-9399 msn.com SSIONS COUNTY SBMTL COUNTY SBMTL STORMWATER TWWW REV COUNTY SBMTL COUNTY SBMTL
Β	REVISIO F C B MARK PROJEC	LDIN YLOR BF 064 SPYG (801) 6- (801) 6- wardense EST HAVE (801) 5- wardkr1@ NS/SUBM 7/22/20 6/26/20 5/23/20 4/27/20 4/15/20 3/13/20 DATE T # G FILE:	GS LLC. ENCHLEY LASS HILL , UT 84075 14-3148 (@gmail.com d WARD RON DRIVE RON DRIVE N, UT 84401 10-9399 msn.com SSIONS COUNTY SBMTL COUNTY SBMTL COUNTY SBMTL COUNTY SBMTL COUNTY SBMTL COUNTY SBMTL DESCRIPTION 201901
Β	REVISIO F C B A MARK PROJEC CAD DW DRAWN CHECKE	LDIN YLOR BF 064 SPYG (801) 6- (801) 6- strate of the server (801) 6- strate of the server (801) 6- strate of the server (801) 5- wardkr1@ NS/SUBM 7/22/20 6/26/20 5/23/20 4/27/20 4/27/20 4/15/20 3/13/20 DATE T # G FILE: BY: D BY:	GS LLC. ENCHLEY LASS HILL , UT 84075 14-3148 (@gmail.com dd WARD RON DRIVE RON DRIVE N, UT 84401 10-9399 msn.com SSIONS COUNTY SBMTL COUNTY SBMTL COUNTY SBMTL COUNTY SBMTL COUNTY SBMTL DESCRIPTION 201901 201901-C16.dwg
B	REVISIO F C B A MARK PROJEC CAD DWI DRAWN	LDIN TYLOR BF 064 SPYG YRACUSE (801) 64 (801) 64 (801) 54 (801) 55 Wardkr1@ 7/22/20 6/26/20 5/23/20 4/27/20 4/15/20 3/13/20 DATE T # G FILE: BY: D BY: ED BY:	GS LLC. ENCHLEY LASS HILL , UT 84075 44-3148 (@gmail.com dd WARD RON DRIVE N, UT 84401 10-9399 msn.com SSIONS COUNTY SBMTL COUNTY SBMTL COUNTY SBMTL COUNTY SBMTL COUNTY SBMTL COUNTY SBMTL COUNTY SBMTL DESCRIPTION 201901 201901-C16.dwg J. TOONE
B	REVISIO F C B A MARK PROJEC CAD DW CHECKE DESIGNE	LDIN TYLOR BF 064 SPYG YRACUSE (801) 64 (801) 64 (801) 54 (801) 55 Wardkr1@ 7/22/20 6/26/20 5/23/20 4/27/20 4/15/20 3/13/20 DATE T # G FILE: BY: D BY: ED BY:	GS LLC. ENCHLEY LASS HILL , UT 84075 44-3148 (@gmail.com dd WARD RON DRIVE N, UT 84401 10-9399 msn.com SSIONS COUNTY SBMTL COUNTY SBMTL COUNTY SBMTL COUNTY SBMTL COUNTY SBMTL COUNTY SBMTL DESCRIPTION 201901 201901-C16.dwg J. TOONE B. WARD
B	REVISIO F C B A MARK PROJEC CAD DW CHECKE DESIGNE	LDIN TYLOR BF 064 SPYG YRACUSE (801) 64 (801) 64 (801) 54 (801) 55 Wardkr1@ 7/22/20 6/26/20 5/23/20 4/27/20 4/15/20 3/13/20 DATE T # G FILE: BY: D BY: ED BY:	GS LLC. ENCHLEY LASS HILL , UT 84075 44-3148 (@gmail.com dd WARD RON DRIVE N, UT 84401 10-9399 msn.com SSIONS COUNTY SBMTL COUNTY SBMTL COUNTY SBMTL COUNTY SBMTL COUNTY SBMTL COUNTY SBMTL DESCRIPTION 201901 201901-C16.dwg J. TOONE B. WARD
В	REVISIO F C B A MARK PROJEC CAD DW DRAWN CHECKE DESIGNE	LDIN TYLOR BF 064 SPYG YRACUSE (801) 64 KEITH 778 CAME SST HAVE (801) 5- Wardkr1@ 7/22/20 6/26/20 5/23/20 4/27/20 6/26/20 5/23/20 4/27/20 0/26/20 3/13/20 DATE T # G FILE: BY: D BY: ED BY: TLE	GS LLC. ENCHLEY LASS HILL , UT 84075 44-3148 (@gmail.com dd WARD RON DRIVE N, UT 84401 10-9399 msn.com SSIONS COUNTY SBMTL COUNTY SBMTL COUNTY SBMTL COUNTY SBMTL COUNTY SBMTL COUNTY SBMTL DESCRIPTION 201901 201901-C16.dwg J. TOONE B. WARD
	REVISIO F C B A MARK PROJEC CAD DW DRAWN CHECKE DESIGNE	LDIN TYLOR BF 064 SPYG YRACUSE (801) 64 KEITH 778 CAME SST HAVE (801) 5- Wardkr1@ 7/22/20 6/26/20 5/23/20 4/27/20 6/26/20 5/23/20 4/27/20 0/26/20 3/13/20 DATE T # G FILE: BY: D BY: ED BY: TLE	GS LLC. ENCHLEY LASS HILL JUT 84075 14-3148 (@gmail.com dd WARD RON DRIVE N, UT 84401 0-9399 msn.com SSIONS COUNTY SBMTL COUNTY SBMTL COUNTY SBMTL COUNTY SBMTL COUNTY SBMTL DESCRIPTION 201901 201901-C16.dwg J. TOONE B. WARD S. SMITH
	REVISIO F C B A MARK PROJEC CAD DW DRAWN CHECKE DESIGNE	LDIN TYLOR BF 064 SPYG YRACUSE (801) 64 KEITH 778 CAME SST HAVE (801) 5- Wardkr1@ 7/22/20 6/26/20 5/23/20 4/27/20 6/26/20 5/23/20 4/27/20 0/26/20 3/13/20 DATE T # G FILE: BY: D BY: ED BY: TLE	GS LLC. ENCHLEY LASS HILL JUT 84075 14-3148 (@gmail.com dd WARD RON DRIVE N, UT 84401 0-9399 msn.com SSIONS COUNTY SBMTL COUNTY SBMTL COUNTY SBMTL COUNTY SBMTL COUNTY SBMTL DESCRIPTION 201901 201901-C16.dwg J. TOONE B. WARD S. SMITH
	REVISIO F C B A MARK PROJEC CAD DW DRAWN CHECKE DESIGNE	LDIN YLOR BF 064 SPYG YRACUSE (801) 64 (801) 64 (801) 54	GS LLC. ENCHLEY LASS HILL JUT 84075 14-3148 (@gmail.com dd WARD RON DRIVE N, UT 84401 0-9399 msn.com SSIONS COUNTY SBMTL COUNTY SBMTL COUNTY SBMTL COUNTY SBMTL COUNTY SBMTL DESCRIPTION 201901 201901-C16.dwg J. TOONE B. WARD S. SMITH
	REVISIO F E D C B A MARK PROJEC CAD DWN CHECKE DESIGNE SHEET T	LDIN YLOR BF 064 SPYG YRACUSE (801) 64 (801) 64 (801) 64 (801) 55 (801) 64 (801) 54	GS LLC. ENCHLEY LASS HILL JUT 84075 14-3148 (@gmail.com dd WARD RON DRIVE N, UT 84401 0-9399 msn.com SSIONS COUNTY SBMTL COUNTY SBMTL COUNTY SBMTL COUNTY SBMTL COUNTY SBMTL DESCRIPTION 201901 201901-C16.dwg J. TOONE B. WARD S. SMITH

