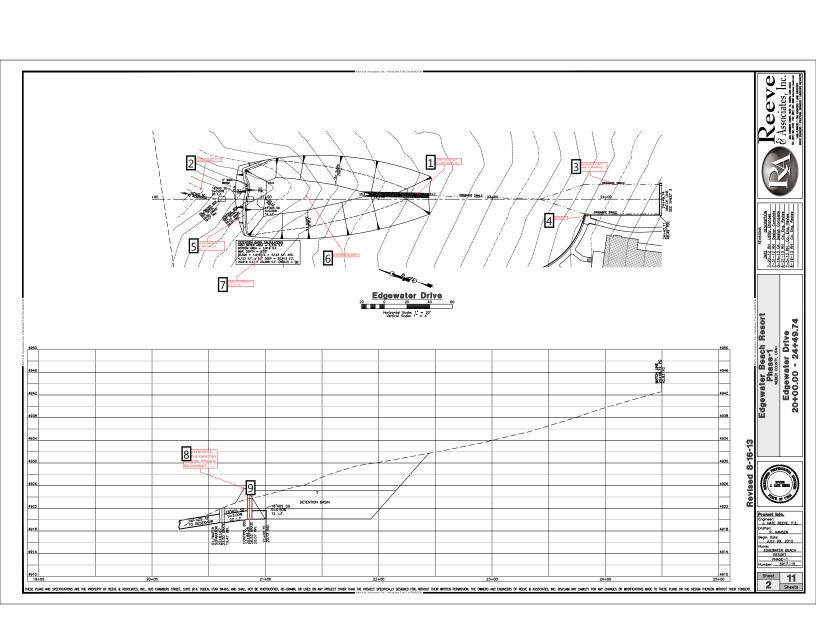
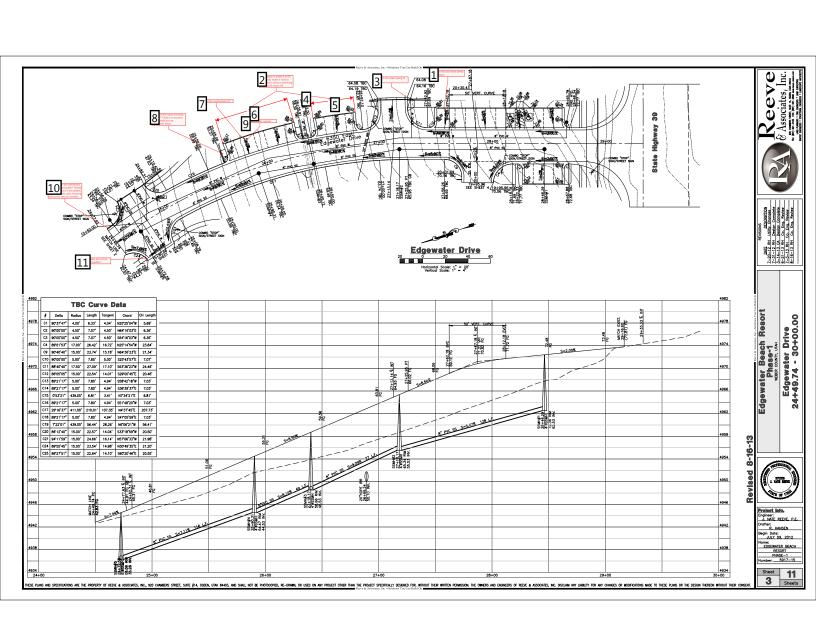


Summary of Comments on Sheet1

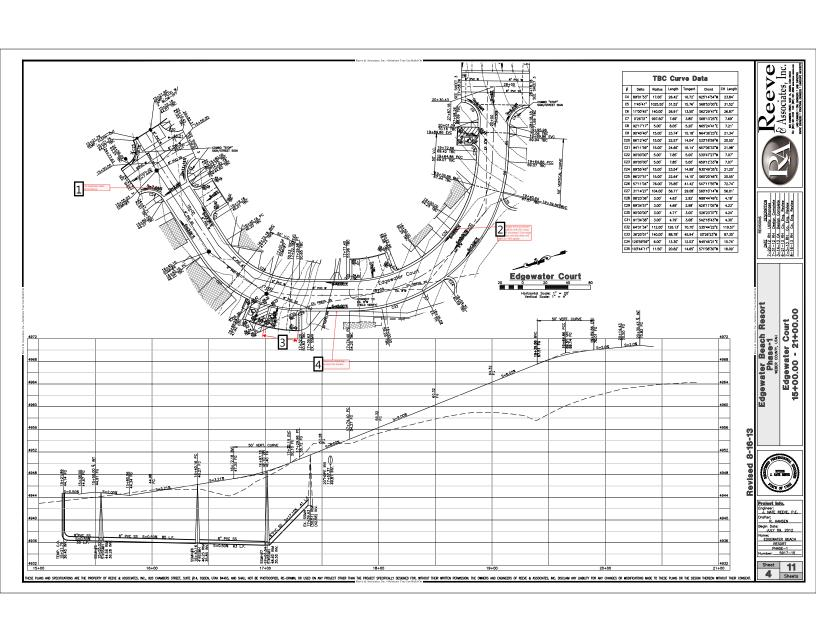
Page: 1			
Number: 1	Author: mtuttle	Subject: Callout	Date: 8/20/2013 10:22:48 AM
Sign and dat	te final drawings		
Number: 2	Author: mtuttle	Subject: Text Box	Date: 9/4/2013 4:12:41 PM
Demolition in	nformation needs to	be shown in the	plans accounted for in the cost estimate.
Number: 3	Author: mtuttle	Subject: Not Appro	oved Date: 9/4/2013 4:12:59 PM
Number: 4	Author: mtuttle	Subject: Reviewed	Date: 9/4/2013 4:12:50 PM
Number: 5	Author: mtuttle	Subject: Received	Date: 8/19/2013 2:49:41 PM



Number: 1	Author: mtuttle	Subject: Callout	Date: 9/4/2013 8:32:41 AM		
Specifications for rip-ra	ap? Diameter, width, dep	th, etc.			
Number: 2	Author: mtuttle	Subject: Callout	Date: 9/4/2013 9:04:12 AM		
How long is the pipe?					
Number: 3	Author: mtuttle	Subject: Callout	Date: 9/4/2013 8:24:34 AM		
Is this the typical 8' wid	e 1' deep swale, or some	ething else?			
Number: 4	Author: mtuttle	Subject: Callout	Date: 9/4/2013 8:23:57 AM		
Handicap ramp?					
Number: 5	Author: mtuttle	Subject: Callout	Date: 9/4/2013 9:07:38 AM		
Where is the emergency overflow, and how is it armored?					
Number: 6	Author: mtuttle	Subject: Callout	Date: 9/4/2013 9:08:49 AM		
No slope in bottom of p	ond?				
Number: 7	Author: mtuttle	Subject: Callout	Date: 9/4/2013 9:08:18 AM		
This provides no freeboard. 25.53-20.5 = 5.03.					
Number: 8	Author: mtuttle	Subject: Callout	Date: 8/19/2013 4:04:21 PM		
Berm is at 25.5	3, which is lower	than the grate. \	Where is the overflow?		
Number: 9	Author: mtuttle	Subject: Rectangle	e Date: 9/4/2013 8:31:11 AM		
I TOTAL S	, across medic	Jabject. Rectarigie	2 Butc. 5/ 1/2015 6.51.117111		

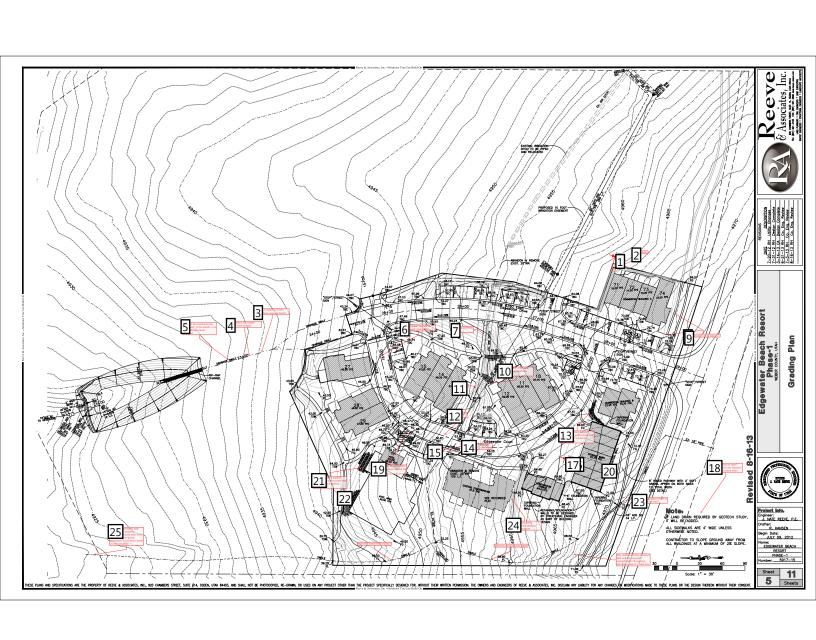


Number: 1	Author: mtuttle	Subject: Callout	Date: 9/4/2013 8	8:11:11 AM
Stalls on this end have	pretty steep slope.			
Number: 2	Author: mtuttle	Subject: Callout	Date: 9/4/2013 8	
Cross slope in stalls is	8.5% which may make it	hard to open doors with	out slamming into the o	one down hill.
Number: 3	Author: mtuttle	Subject: Callout	Date: 9/4/2013 9	9:59:02 AM
Where is the water goi	ng to go?			
✓ Number: 4	Author: mtuttle	Subject: Line	Date: 9/4/2013 8	8:18:01 AM
/ Number: 5	Author: mtuttle	Subject: Distance	Measurement	Date: 9/4/2013 8:09:54 AM
1.88				
/ Number: 6	Author: mtuttle	Subject: Distance	Measurement	Date: 9/4/2013 8:07:43 AM
3.28				
Number: 7	Author: mtuttle	Subject: Callout	Date: 9/4/2013 1	10:01:11 AM
What is this constructe	ed of?			
Number: 8	Author: mtuttle	Subject: Callout	Date: 9/4/2013 8	8:22:02 AM
Where is this ramp dire	ecting people? There's no	access, no sidewalk ac	ross Edgewater Drive.	
Number: 9	Author: mtuttle	Subject: Callout	Date: 9/4/2013 8	8:06:39 AM
Fix duplicate text, typic	cal.			
Number: 10	Author: mtuttle	Subject: Callout	Date: 9/4/2013 8	
Will the water be maint	tained in the curb and gu	tter? Rolled Gutter is sho	own in the details. Pleas	se provide calcs showing inlet boxes are not needed.
Number: 11	Author: mtuttle	Subject: Callout	Date: 9/4/2013 8	8:29:06 AM
Will water make this co	orner with the rolled gutte	r?		



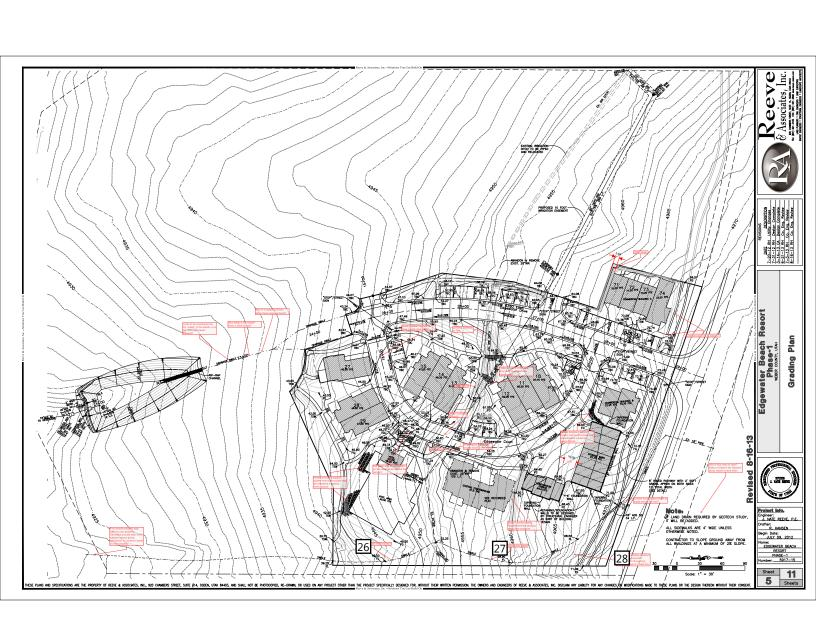
Number: 1	Author: mtuttle	Subject: Callout	Date: 8/29/2013 9:48:56 AM
Please fix duplicate	e label, typical all locations.		
Status mtuttle Reje Number: 2	Author: mtuttle	Subject: Callout	Date: 9/4/2013 8:46:41 AM
How is these drive	accesses going to work with	h 9% cross slope on drive	eway? One edge will be flat, and the other will have an 18% grade.
/ Number: 3	Author: mtuttle	Subject: Distance	Measurement Date: 8/29/2013 10:03:35 AM
1.52			
Number: 4	Author: mtuttle	Subject: Callout	Date: 9/4/2013 8:45:24 AM

Should there be matching ramps across the streets, typical?

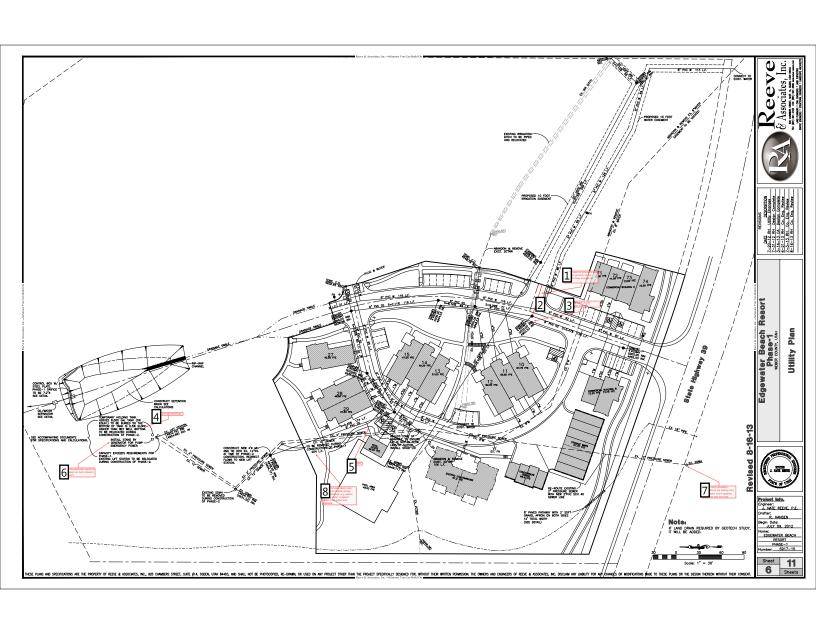


Number: 1	Author: mtuttle	Subject: Distance	Measurement [Pate: 9/4/2013 9:17:25 AM	
5.63 Number: 2 106% slope	Author: mtuttle	Subject: Callout	Date: 9/4/2013 9:21:	1 AM	
Number: 3	Author: mtuttle	Subject: Callout	Date: 9/4/2013 8:33:	15 AM	
Number: 4 How steep is the swa	Author: mtuttle rale? Does it need rip-rap?	Subject: Callout	Date: 9/4/2013 8:34:	.6 AM	
Number: 5 Is this to be construct	Author: mtuttle	Subject: Callout etails, or is the "drainage	Date: 9/4/2013 10:07 swale" different?	:15 AM	
Number: 6 grading doesn't appe	Author: mtuttle ear to have typical road se	Subject: Callout ction.	Date: 9/4/2013 9:11:	5 AM	
Number: 7 Grading, sidewalk at	Author: mtuttle	Subject: Callout	Date: 9/4/2013 9:13:	3 AM	
✓ Number: 8	Author: mtuttle	Subject: Line	Date: 9/4/2013 9:16:	55 AM	
Number: 9 Contours don't tie in	Author: mtuttle	Subject: Callout	Date: 9/4/2013 9:17:	02 AM	
Number: 10	Author: mtuttle	Subject: Callout	Date: 9/4/2013 9:24:	23 AM	
Number: 11 Cross Slope	Author: mtuttle	Subject: Callout	Date: 8/29/2013 9:27	:02 AM	
Number: 12 Valley in middle of ro	Author: mtuttle	Subject: Callout	Date: 8/29/2013 9:31	:30 AM	
Number: 13 Please provide a sup	Author: mtuttle	Subject: Callout ures that will withstand a	Date: 8/29/2013 9:38 seismic event, typical.	:15 AM	
Number: 14 Where is the handica	Author: mtuttle ap access back up this sid	Subject: Callout	Date: 8/29/2013 9:25	:54 AM	
Number: 15 Cross Slope	Author: mtuttle	Subject: Callout	Date: 8/29/2013 9:25	24 AM	
Number: 16 16.09	Author: mtuttle	Subject: Distance	Measurement [Pate: 8/29/2013 9:21:53 AM	
Number: 17	Author: mtuttle	Subject: Text Box	Date: 8/29/2013 9:20	:43 AM	
Number: 18	Author: mtuttle	Subject: Callout	Date: 8/28/2013 3:44	:43 PM	
Number: 19	Author: mtuttle	Subject: Callout	Date: 9/4/2013 9:45:	27 AM	
Number: 20	Author: mtuttle	Subject: Typewritt	en Text Date: 8/29	2013 8:56:27 AM	
Number: 21 Please provide a sup	Author: mtuttle	Subject: Callout	Date: 8/29/2013 9:36	:57 AM	
Number: 22	Author: mtuttle	Subject: Line	Date: 8/29/2013 9:37	:52 AM	
Number: 23	Author: mtuttle	Subject: Callout	Date: 8/29/2013 9:22	:10 AM	
Number: 24	Author: mtuttle	Subject: Callout	Date: 9/4/2013 9:43:	.4 AM	
Number: 25 This should probably	Author: mtuttle y stop back on your proper	Subject: Callout ty. Otherwise provide lette	Date: 9/4/2013 11:05	:54 AM g permission to construct swale on their prop	perty.

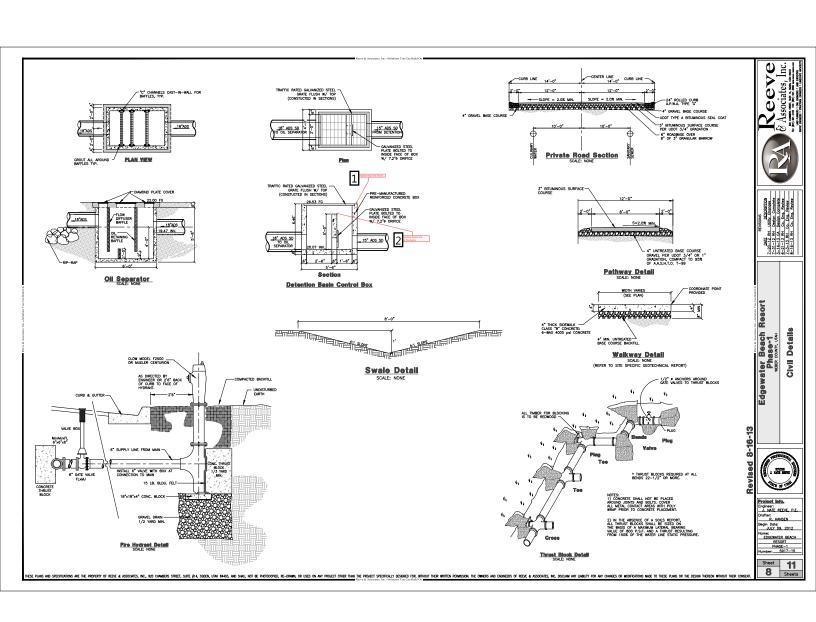
Comments from page 5 continued on next page



Number: 26	Author: mtuttle	Subject: Callout	Date: 9/4/2013 10:04:07 AM		
Does this swale need r	ip-rap?				
Number: 27	Author: mtuttle	Subject: Callout	Date: 9/4/2013 9:40:56 AM		
Contours don't indicate	swale.				
Number: 28	Author: mtuttle	Subject: Callout	Date: 8/29/2013 8:54:14 AM		
Why are the existing contours dark and the proposed contours light? Everything else that is new is a bark line.					

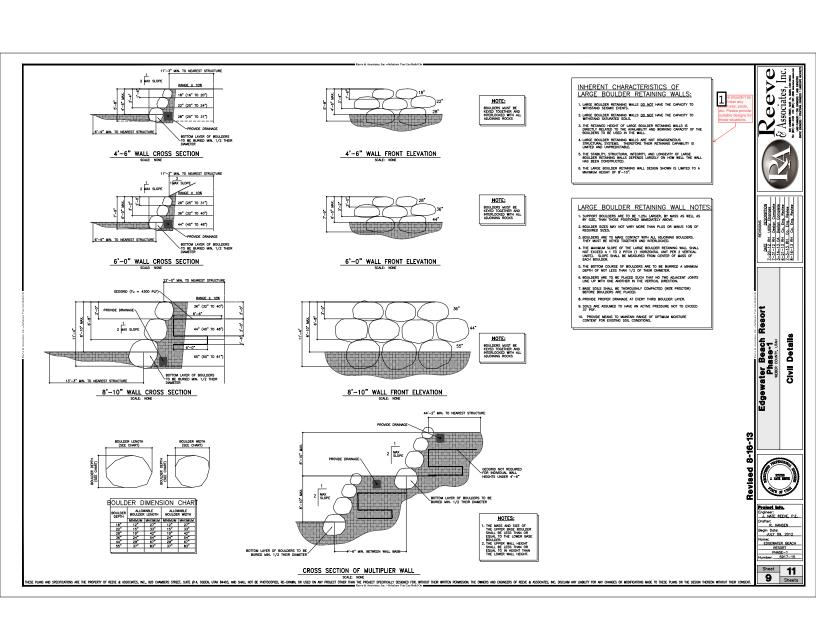


Number: 1	Author: mtuttle	Subject: Callout	Date: 9/4/2013 8:57:05 AM		
Do you want to prov	ride a stub for future service	e? Is the manhole deep e	enough for that?		
/Number: 2	Author: mtuttle	Subject: Line	Date: 9/4/2013 8:55:45 AM		
Number: 3	Author: mtuttle	Subject: Callout	Date: 9/4/2013 8:56:21 AM		
Why are there no rir	n elevations, typical?				
Number: 4	Author: mtuttle	Subject: Callout	Date: 9/4/2013 3:51:26 PM		
Please provide drav	vings.				
Number: 5	Author: mtuttle	Subject: Callout	Date: 9/4/2013 9:00:12 AM		
SS lateral?					
Number: 6	Author: mtuttle	Subject: Callout	Date: 9/4/2013 10:12:03 AM		
How is the generator going to be secured, so that it doesn't get stolen?					
Number: 7	Author: mtuttle	Subject: Callout	Date: 9/4/2013 10:17:05 AM		
Please verify elevation	ion. Calculations are stating	g only 40' of head, and it	appears that there may be more.		
Number: 8	Author: mtuttle	Subject: Callout	Date: 9/4/2013 9:00:02 AM		
Please provide dem	o plan. There are multiple	things being removed, e.	g. sewer, culinary water, irrigation water, curb gutter and sidewalk.		



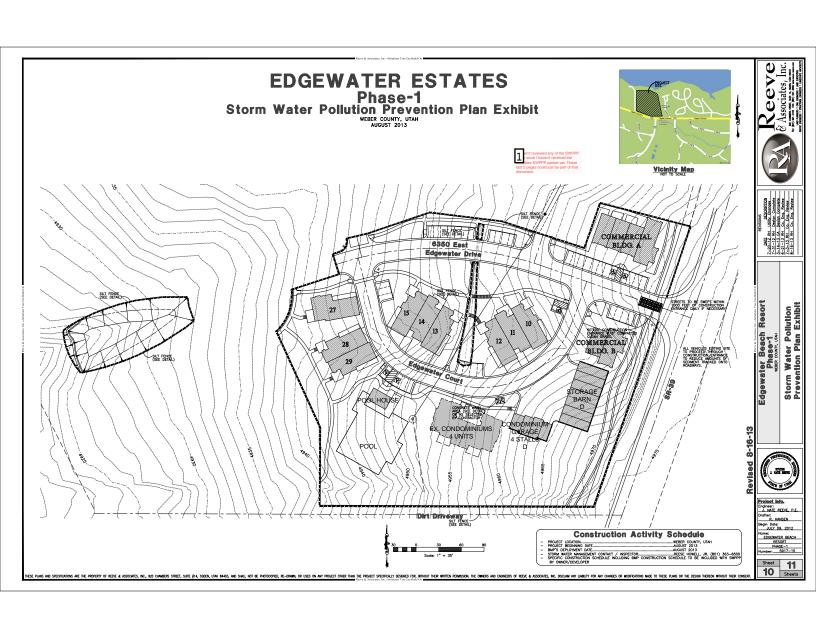
Number: 1	Author: mtuttle	Subject: Callout	Date: 9/4/2013 11:25:41 AM
This is higher than t	ne berm.		
Number: 2	Author: mtuttle	Subject: Callout	Date: 9/4/2013 11:25:59 AM

This would be about the height of the berm.



Number: 1 Author: mtuttle Subject: Callout Date: 8/29/2013 8:22:38 AM

These shouldn't be used near any structures, pools, etc. Please provide suitable designs for those situations.



Number: 1 Author: mtuttle Subject: Text Box Date: 9/4/2013 11:11:11 AM

I haven't reviewed any of the SWPPP items since I haven't received the complete SWPPP packet yet. These last 2 pages could just be part of that document.