

Staff Report to the Ogden Valley Planning Commission

Weber County Planning Division

Synopsis

Application Information

Application Request: Consideration and action on a conditional use permit to construct a well house and water

line to connect an existing water line to supply the Town of Huntsville's public water

system.

Type of Decision: Administrative

Agenda Date: TBA

Applicant: Huntsville Rangeland Company LLC

Authorized Agent: Brandon Nielsen File Number: CUP# 2019-06

Property Information

Approximate Address: 9800 East 2300 South, Huntsville

Project Area:0.89 acresZoning:Forest (F-5) ZoneExisting Land Use:Public Utility Substation

Proposed Land Use: Well House
Parcel ID: 21-036-0008

Township, Range, Section: T6N, R2E, Section 27

Adjacent Land Use

North:Agricultural/Open SpaceSouth:Open SpaceEast:Open SpaceWest:Residential

Staff Information

Report Presenter: Tammy Aydelotte

taydelotte@webercountyutah.gov

801-399-8794

Report Reviewer: SB

Applicable Ordinances

- Title 101, Chapter 1, General Provisions, Section 7, Definitions
- Title 104, Chapter 9 Forest Zone (F-5)
- Title 108, Chapter 1 Design Review
- Title 108, Chapter 4 Conditional Uses
- Title 108, Chapter 10 Public Buildings and Public Utility Substations and Structures

Summary and Background

Huntsville Town is requesting approval of a conditional use permit to construct an 18' X 22' or 396 sq. ft. well house that will house a flowing, artesian well. The proposed structure will contain piping, and valves. The site-plan also indicates 6" PVC waterline from the existing stub within the gravel road. A public utility substation is listed as a conditional use within the F-5 Zone. A well house is considered an accessory to the public utility substation.

Conditional use permits should be approved as long as any harmful impact is mitigated. The Uniform Land Use Code of Weber County, Utah (LUC) already specifies certain standards necessary for mitigation of harmful impact to which the proposal must adhere. The proposed application meets these standards. The following is the staff's evaluation of the request.

Analysis

<u>General Plan</u>: The Ogden Valley General Plan identifies the need for additional culinary water and new water infrastructure based on projected growth. (see the 2016 Ogden Valley General Plan Chapter 7: Utilities and Public Services). The proposed use conforms to the Ogden Valley General Plan by providing additional water sources to meet the demands of the Valley's existing water systems throughout developing areas.

Zoning: The intent of the F-5 zone can be further described per LUC §104-9-1 as follows:

The intent of the forest zones is to protect and preserve the natural environment of those areas of the county that are characterized by mountainous, forest or naturalistic land, and to permit development compatible to the preservation of these areas.

Site development standards for the proposed public utility substation are outlined in the LUC §108-10-2 that shall be met as part of the development process. The applicable standards are as follows:

- Minimum yard setbacks:
 - o Front: "Front yard setback requirement may be reduced to no less than 10' if the lot does not directly front on a public or private street right-of-way." This lot does not front on a public or private street right of way.
 - Side: "The side yard setback requirement shall comply with the typical setback specified in the applicable zone regulating the property." The minimum side-yard setback for the AV-3 Zone is 10'.
 - Rear: "The rear yard setback may be reduced to 10' in the agricultural zone."
 - Minimum lot area and width: "No minimum lot area or width, provided that the lot or parcel shall contain an area and width of sufficient size and dimension to safely accommodate the utility facility or use, any necessary accessory use, any landscaping required by this Land Use Code, the required setbacks, and space to park two maintenance vehicles."

The well house will be located well within the setbacks of a 600+ acre parcel. The project site is approximately 4000+ feet from the nearest public road.

- Main Building height:
 - Height: The maximum height in for a main building in the F-5 Zone is 35 feet. The proposed well house will be 10'.

<u>Conditional Use Review:</u> A review process has been outlined in LUC §108-4-3 to ensure compliance with the applicable ordinances and to mitigate anticipated detrimental effects. The following is an analysis of the application reviewed against the applicable conditional use standards:

- Standards relating to safety for persons and property: The site plan indicates that the proposed structure complies
 with yard setbacks and does not encroach upon property lines or public/private streets. The geologic map indicates
 that this property is not within a geologic study area. The site is enclosed by an existing six-foot chain link fence to
 prohibit trespassers.
- Standards relating to infrastructure, amenities, and services: The well house will be used to house piping, and valves Huntsville Water.
- Standards relating to the environment: Environmental hazards are not anticipated with this proposal. The chlorination area within the well house will meet the Utah State Division of Water Rights requirements for safety.
- Standards relating to the current qualities and characteristics of the surrounding area and compliance with the intent of the general plan: The proposed well house will be built to resemble an existing well house made of split-face cmu's, with a vertical siding and seam system, and a 4' x 4' skylight (see page 27).

<u>Design Review</u>: The proposed conditional use mandates a design review as outlined in LUC §108-1 to ensure that the general design, layout, and appearance of the building remains orderly and harmonious with the surrounding neighborhood. Certain areas of the design review are only applicable due to the nature of the request. As part of this review, the Planning Commission shall consider the applicable matters based on the proposed conditional use and impose conditions to mitigate deficiencies where the plan is found deficient. The matters for consideration are as follows:

- Consideration related to Screening. The site is screened by natural vegetation and topography, as the proposed site is not located near any public or private roads.
- Considerations relating to traffic safety and traffic congestion. Traffic safety hazards and congestion are not
 anticipated with this project. The Wishing Well House site is approximately 4000 feet from 1904 South Street and
 the site will be visited infrequently for maintenance.
- Considerations relating to landscaping. Ogden Valley Landscape Standard requires that a minimum of 20% of the project area be landscaped. Most of the site will be reclaimed to its natural state of perennial pasture grass. The landscape plan is compatible with the mountainous landscape of the Ogden Valley.

- Considerations relating to buildings and site layout. The proposed 396 square foot well house will be identical to the structure shown on page 13. The roof will be a non-reflective brown colored metal material, vertical siding material will match the roof in color, and the cmu will be a java-colored (see page 24). The door, frame, and vents will match the roof color, as well. Per LUC 108-2-4 (2), cmu's shall not be considered acceptable materials unless it is specifically colored and textured to give an appearance of natural rough stone. The exterior design shall conform to the Ogden Valley Architectural Design Standards (see the building image on page 27).
- Considerations relating to utility easements, drainage, and other engineering questions. The applicant will need to
 adhere to all conditions of the planning report. Weber County Engineering has stated their approval and have no
 concerns with the proposal. Weber Fire District has yet to review this project.

Review Agencies: Prior to the commencement of work, all requirements from applicable review agencies must be met.

Summary of Planning Commission Considerations

Conditional use approval is pursuant to LUC §108-4-4, under "Decision Requirements", which states:

a) A conditional use shall be approved if reasonable conditions are proposed, or can be imposed, to substantially mitigate the reasonably anticipated detrimental effects of the proposed use in accordance with the standards of this chapter, or relevant standards or requirements of any other chapter of this Land Use Code. When considering any of the standards, the land use authority shall consider the reasonably anticipated detrimental effects of the proposed use in the context of current conditions and, to the extent supported by law, the policy recommendations of the applicable general plan.

b) If the reasonably anticipated detrimental effects of a proposed conditional use cannot be substantially mitigated by the proposal or the imposition of reasonable conditions to achieve compliance with applicable standards, the conditional use may be denied.

The Planning Commission may impose additional conditions in order to ensure full compliance with the required standards. The Planning Commission should consider the following questions:

- Does the submittal meet the Uniform Land Use Code of Weber County? If no, then what conditions could be added in order to comply?
- Have the "Decision Requirements" and other applicable ordinances been met?

Staff Recommendation

The Planning Division recommends approval of file# CUP 2019-06, a conditional use permit for a public utility substation well house, located at approximately 9800 East 2300 South, Huntsville. This recommendation for approval is subject to all review agency requirements and with the following conditions:

- 1. The well house will be kept in good repair.
- 2. A minimum of 20 percent of the project area will be restored to its natural pasture grass state and reestablished by hand watering for the first year.
- 3. Any further additions will undergo the Conditional Use Permit Amendment Process.
- 4. All exterior material will comply with the Ogden Valley standards including siding, roofing, and windows.
- 5. All exterior cmu's will be textured and colored to give an appearance of natural rough stone (LUC 108-2-4).
- 6. All exterior lighting must comply with LUC 108-16 (Ogden Valley Outdoor Lighting Ordinance).

This recommendation is based on the following findings:

- 1. The proposed use conforms to the Ogden Valley General Plan (see the 2016 Ogden Valley General Plan Chapter 7: Utilities and Public Services).
- 2. The proposed use will provide the needed water sources to meet the demands of the Ogden Valley.
- 3. The proposed use, if conditions are imposed, will not be detrimental to public health, safety, or welfare.
- 4. The proposed use, if conditions are imposed, will comply with applicable County ordinances.
- 5. The proposed use will not deteriorate the environment of the general area so as to negatively impact surrounding properties and uses.

Exhibits

- A. Site plan
- B. Construction Drawings
- C. Application

Map 1



Exhibit A - Site Plan



The plans and/or specifications (Documents) are the property of J-U-8 fingineers, Inc. ("J-U-8") and by poing the Documents you are agreeing to be board by the terms and canditions in this Notice and Stockhame.

NOTICE AND DISCLAIMER

the use of the Boouwests crosses no date in constant, tent, essably or otherwise from Julia and its agests on the cost. The user shall not fill describation the Boouwests, or any part intered, is positive, shallow the Boouwests, or any part intered, but on the return as insignated heaving for other return as resignated heaving for the intereded project. The Boouwests are not intereded for use in creating DTM or produce or continuous, justicely strated, layered (interes apecifically identified as such in the teccurrents), or property boundary layered.

WISHING WELL CONNECTION TO SYSTEM **HUNTSVILLE TOWN CORPORATION**

HUNTSVILLE, WEBER COUNTY, UTAH

CONTRACTOR	
Shudturdi	
STACING	M-501
WOLL HOUSE PHONG SECTIONS	H-301
MANA SMARA 3SROH TIZM	H-101
Mechanical	
DETAILS	C-502
STACING	0-901
GRADING PLAN	C-102
SITE PLAN	0-101
CMI	
THE WO SANDOT TEGENDS AND DELME KEN	G-004
SNOTHY SHOW STON THERED	G-003
VICENTY MAP AND PROJECT LOCATION MAP	G-002
COMER SHEET	0-001
General	
Sheet Title	Shoet Number
OLIGIST FISH LISTING	

A-201	A-101	A-002	A-001 But		8-702	5-701	5-502	S-501	8-301	5-102	5-101	5-002	Sheet Humber	
BUILDING ELEWTIONS	FLOOR AND ROOF FLAN	DOOR SCHEDULE AND DETAILS	BUILDING CODE AND ARCHITECTURAL SCHEDULES	Antivitestured	ROOF FRAMING DETAILS	ROOF FRAMING DETAILS	FOOTING AND FOUNDATION DETAILS	FOOTING AND FOUNDATION DETAILS	SCHEDULES	ROOF FRANKIS FLAN	FDOTING AND FOUNDATION PLAN	GENERAL STRUCTURAL MOTES	Sheet Title	Sheet List Table

PROJECT NO. 55-18-114 **JUNE 2019**

A-301 A-501 A-502

AGENCY REVIEW SET



Engineers • Surveyors • Planners LANGDON S MAPPING

Jul-Jul- and its agents shall not be hold liable for any damages or any dama unlang out of the unsubstituted save or the nature of the Bouncewis, or any part thoses, whether such damage or date is based in centrust, negligence or otherwise. The user hereby releases and shall defect, inclamely inclamed to the substitute of the superits harmers have any damages or daints at league, of or estuding from the user's unastabilistic date or misuse of the Documents, or any part theresis.

IF THE DOCUMENTS ARE PROVIDED IN ELECTRONIC FORMAT, THE ELECTRONIC DATA SOURCES OF THE DOCUMENTS ARE PROVIDED WITH NO WARRANTY OF MAY WIND, EXPRESS OR MAPLED, INCLUDING WITHOUT MUTATION WARRANTIES OF ACCURACY, OULLIFY OR COMMERTENESS, COMMANDIALITY WITH THE USER'S COMPUTING AND PRINTING SYSTEMS, DRAWNINGS NOT PRINTING TO SCALL, EYE.



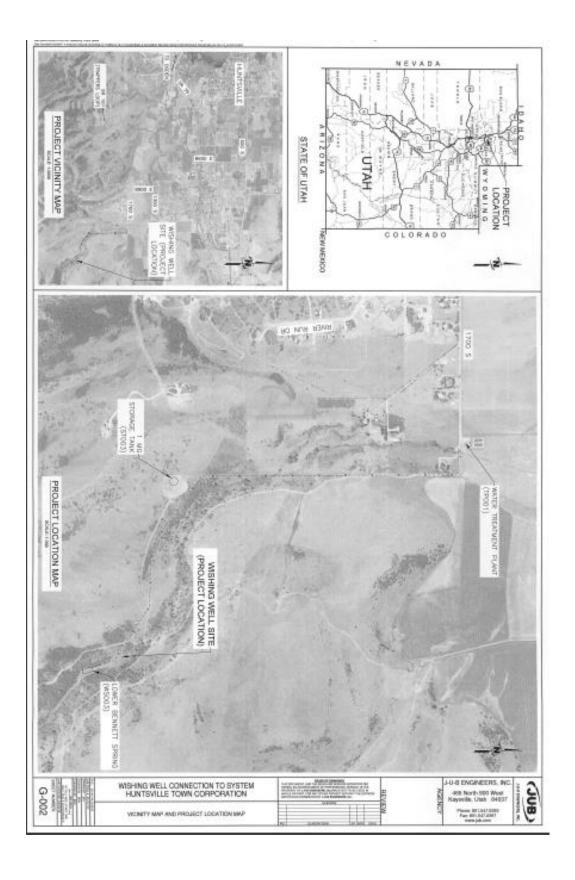
OTHER JUIS COMPANIES

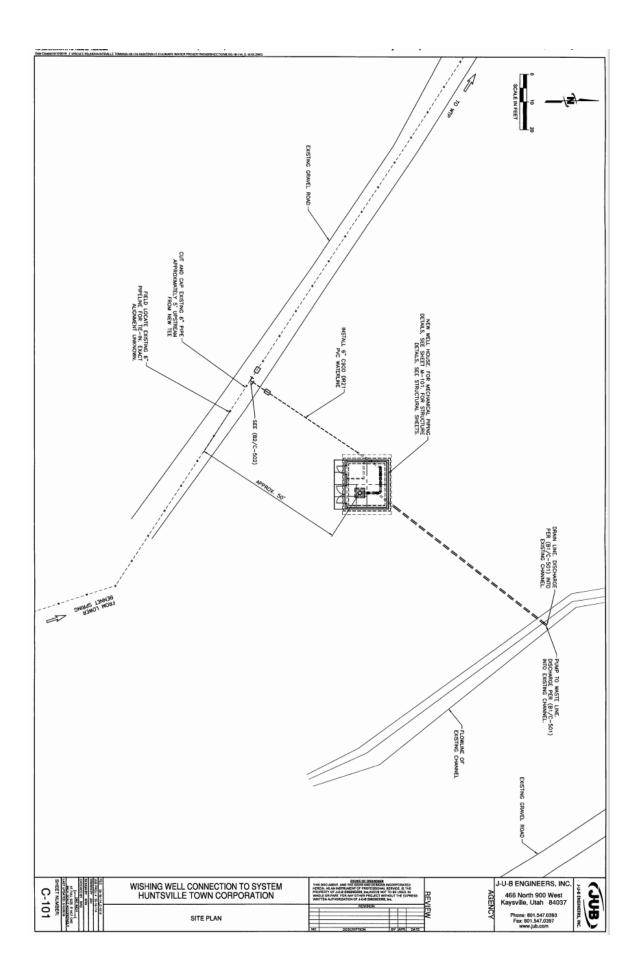
466 North 900 West, Kaysville, Utah 84037 Phase: 801.547.0383 Fac: 811.547.0387 www.jab.com

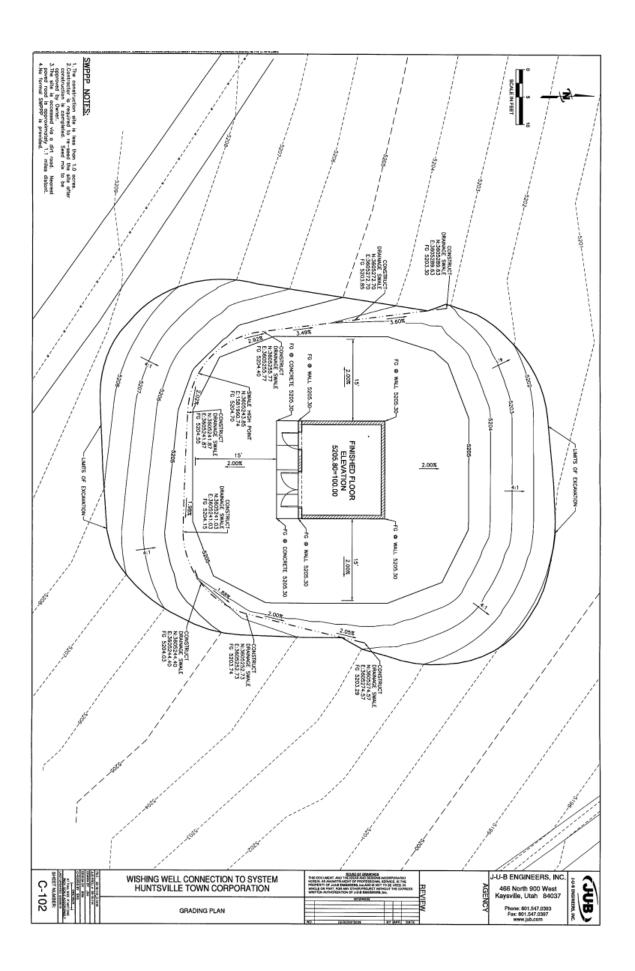


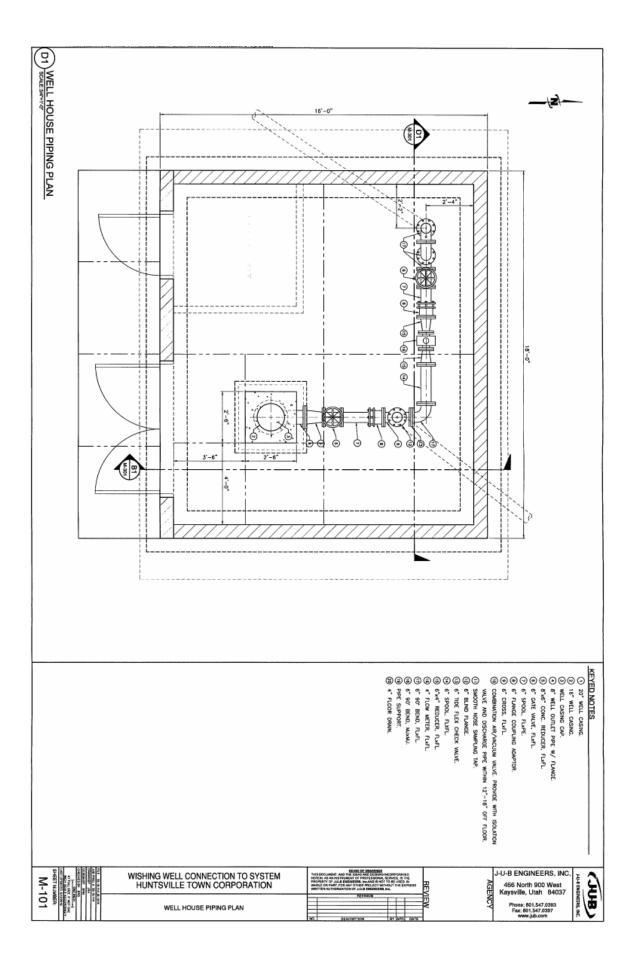


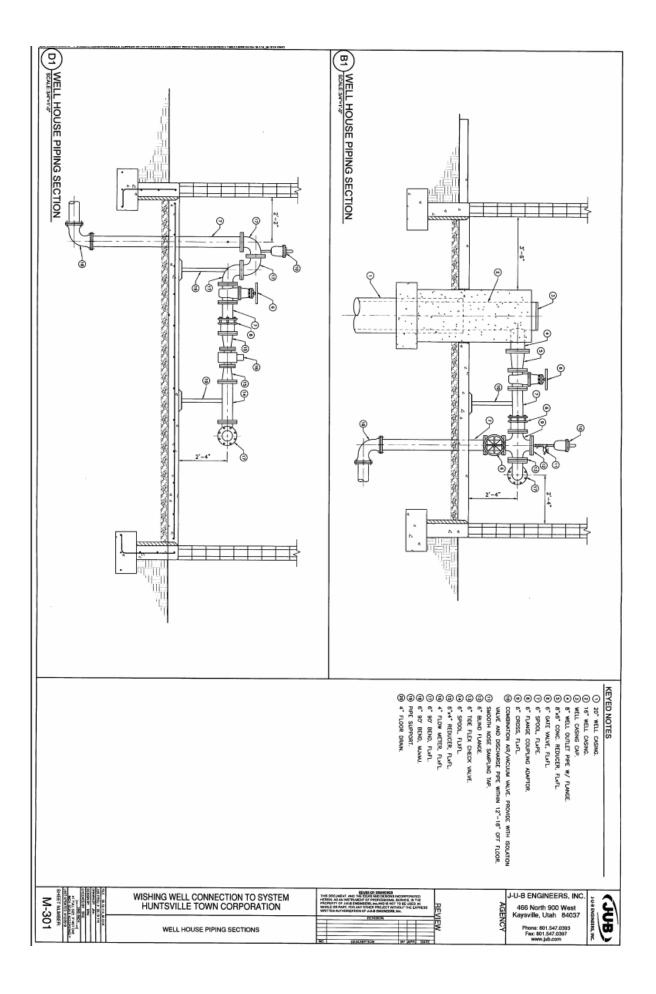
G-001

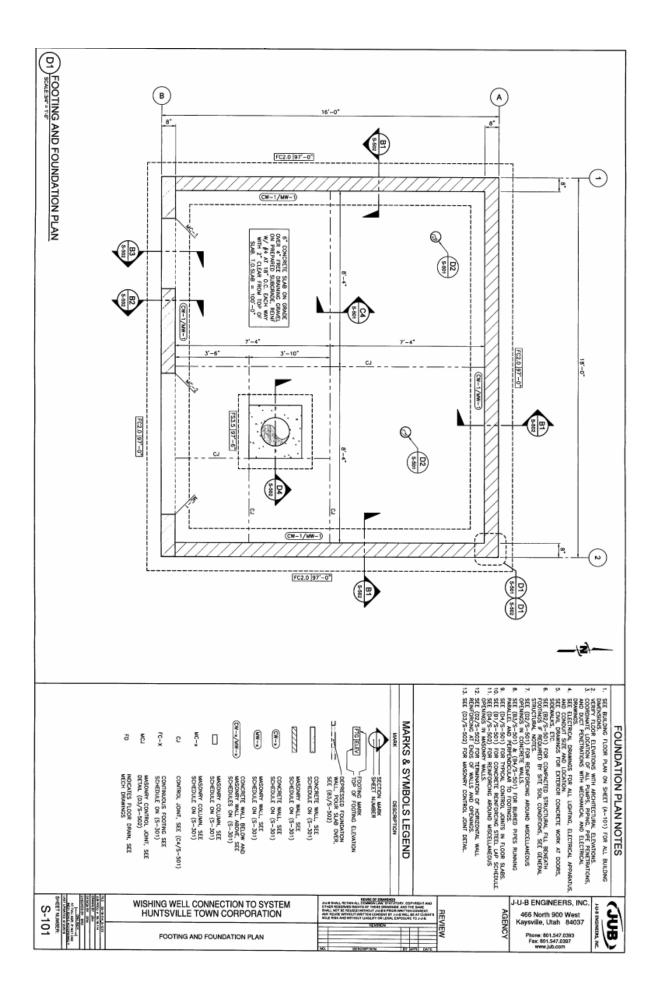


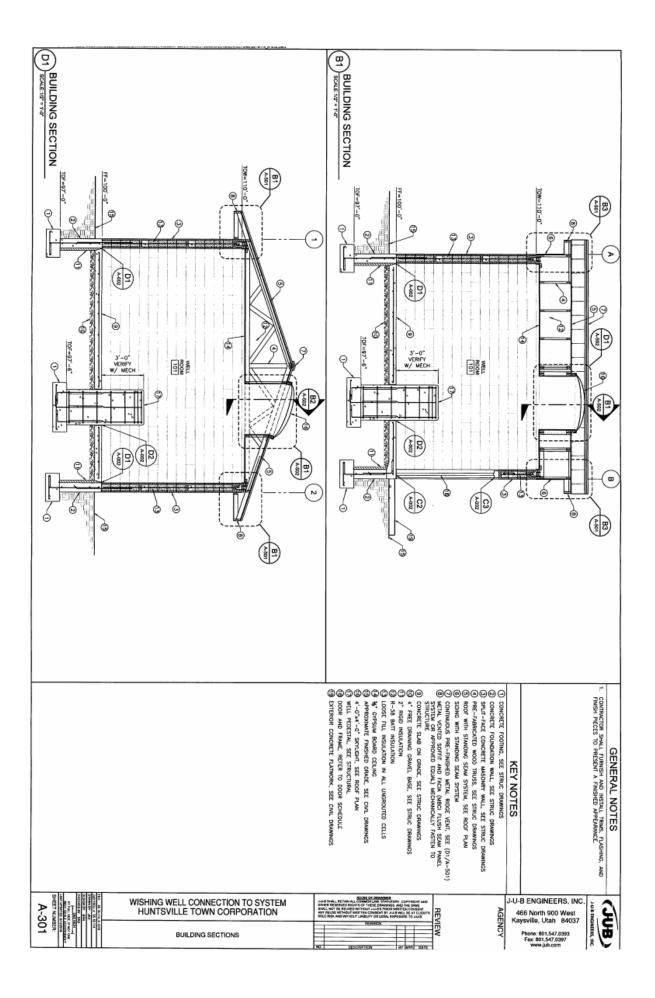


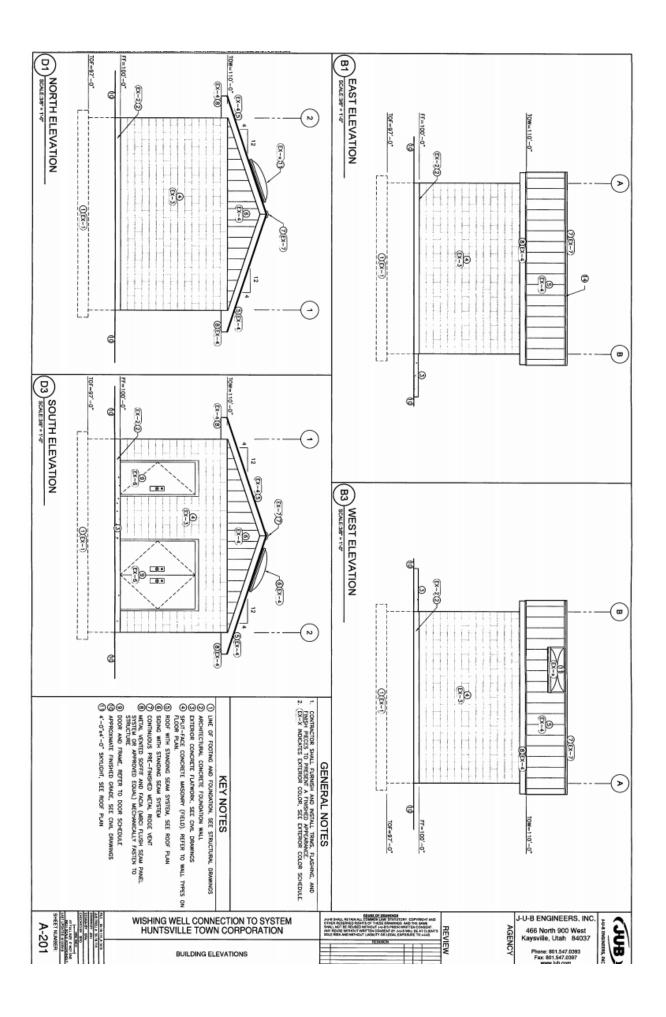












EXTERIOR COLOR SCHEDULE						
TAG	MATERIAL	MANUFACTURER	FINISH	COLOR	REMARKS	
EX-1	CONCRETE		SMOOTH FORM FINISH	NATURAL WITH DAMP PROOF COATING	CONCRETE STEM WALLS BELOW GRADE	
EX-2	CONCRETE		SACK RUBBED FINISH	NATURAL	CONCRETE STEM WALLS ABOVE GRADE	
EX-3	CMU 8" HIGH	AMCOR	SPLIT FACE	JAVA	FIELD COLOR, CMU MORTAR TO MATCH CMU	
EX-4	STANDING SEAM	MBCI	PRE-FINISHED	KOKO BROWN	METAL ROOF, FASCIA, SOFFIT	
EX-5	VENTS		PRE-FINISHED	MATCH ROOF COLOR	RIDGE VENTS	
EX-6	DOOR & FRAME		PRE-FINISHED	MATCH ROOF COLOR	DOOR & FRAME	
EX-7	LOUVER		PRE-FINISHED	ALUMINUM	LOUVERS	

Exhibit C - Application

We	ber County Conditi	onal Use Permit Ap	plication		
Application submittal	s will be accepted by appointment on	ily. (801) 399-8791. 2380 Washington I	Blvd. Suite 240, Ogden, UT 84401		
Date Submitted / Completed 07/08/2019	Fees (Office Use)	Receipt Number (Office Use)	File Number (Office Use)		
Property Owner Contact I	nformation				
Name of Property Owner(s) Huntsville Rangeland Company LL	c.	Mailing Address of Property Own 6995 E. 200 S. Huntsville, UT 8431			
Phone 801-518-7422	Fax				
Email Address (required) bwhite@utahwater.com		Preferred Method of Written Corr	espondence ail		
Authorized Representativ	ve Contact Information				
Name of Person Authorized to Rep Bill White, Brandon Nie		Mailing Address of Authorized Pe 6995 E. 200 S. Huntsville, UT 8431			
Phone Rex Gol-70 801-518-7422) Brandon	91 - Fax 3926				
Email Address	ielsen 2 JuB. com, Rexharris 2 Utah.go	Preferred Method of Written Correspondence Email Fax Mail			
Property Information	Rexharris autah.go	v .			
Project Name Huntsville Wishing Well Equipping		Total Acreage 0.1	Current Zoning F5 and FV3		
Approximate Address 9800 E. 2300 S. Huntsville		Land Serial Number(s) 21-036-008			
Proposed Use Public Water System Facility Buildin	ng				
Project Narrative					
Huntsville's public water system. T	s well house and water line to connect a he well is a flowing artesian well. No ele s.f. with a total site disturbance anticipat	ectrical service will be installed in the buil	or to allow the well to supply the Town of ding. The proposed building will be a CMU		

Basis for Issuance of Conditional Use Permit
Reasonably anticipated detrimental effects of a proposed conditional use can be substantially mitigated by the proposal or by the imposition of reasonable conditions to achieve compliance with applicable standards. Examples of potential negative impacts are odor, vibration, light, dust, smoke, or noise.
Construction has the potential to create dust and noise. The construction site is less than 1.0 acres. The plans require the contractor to re-seed the site with a seed mix approved by the Owner. See the Wishing Well House Design Review for plans.
That the proposed use will comply with the regulations and conditions specified in the Zoning Ordinance and other applicable agency standards for such use.
The proposed well house is a permitted use w/in the current zoning.
December Ourse Affidouit
Property Owner Affidavit
I (We), William White depose and say that I (we) am (are) the owner(s) of the property identified in this application and that the statements herein contained, the information provided in the attached plans and other exhibits are in all respects true and correct to the best of my (our) knowledge.
1/- who
(Property Owner) (Property Owner)
EMILY KRISTINE CALL NOTARY PUBLIC • STATE OF UTAH COMMISSION NO. 701090
Subscribed and sworn to me thisday of
State of Utah Country of Weber
(Notary)