

- STANDARDS AND SPECIFICATIONS SET FORTH BY WEBER COUNTY ENGINEERING, PLANNING, CODES AND SPECIFICATIONS AND APPLICABLE STATE AND FEDERAL REGULATIONS. WHERE THERE IS CONFLICT BETWEEN THESE PLANS AND SPECIFICATIONS, OR ANY APPLICABLE STANDARDS, THE HIGHER QUALITY STANDARD SHALL APPLY. 2. THE CONTRACTOR IS SPECIFICALLY CAUTIONED THAT THE LOCATION AND OR ELEVATION OF EXISTING UTILITIES, AS SHOWN ON THESE PLANS IS BASED ON RECORDS OF THE VARIOUS UTILITY COMPANIES AND WHERE POSSIBLE, MEASUREMENTS TAKEN IN THE FIELD. THE INFORMATION IS NOT TO BE RELIED UPON AS BEING EXACT OR COMPLETE. THE CONTRACTOR MUST CALL THE LOCAL UTILITY LOCATION CENTER AT LEAST 48 HOURS BEFORE ANY EXCAVATION TO REQUEST EXACT FIELD LOCATIONS OF THE UTILITIES. PRIOR TO CONSTRUCTION, THE CONTRACTOR SHALL VERIFY PERTINENT LOCATIONS AND ELEVATIONS, ESPECIALLY AT THE CONNECTION POINTS AND AT POTENTIAL UTILITY CONFLICTS. IT SHALL BE THE RESPONSIBILITY OF THE CONTRACTOR TO RELOCATE ALL EXISTING UTILITIES THAT CONFLICT WITH THE PROPOSED IMPROVEMENTS SHOWN ON THESE PLANS.
- 3. THE CONTRACTOR SHALL COORDINATE AND COOPERATE WITH WEBER COUNTY AND ALL UTILITY COMPANIES INVOLVED WITH REGARD TO RELOCATIONS OR ADJUSTMENTS OF EXISTING UTILITIES DURING CONSTRUCTION AND TO ASSURE THAT THE WORK IS ACCOMPLISHED IN A TIMELY FASHION AND WITH A MINIMUM DISRUPTION OF SERVICE.

- RELOCATED UNLESS SPECIFICALLY NOTED OTHERWISE.

# SITE PLAN EDEN CENTER PART OF THE NORTHWEST QUARTER OF

THE APPROPRIATE STANDARDS AND SPECIFICATIONS AND A COPY OF ANY PERMITS AND EXTENSION AGREEMENTS NEEDED FOR THE JOB, ON SITE AT ALL TIMES.

5. THE CONTRACTOR SHALL BE RESPONSIBLE FOR ALL ASPECTS OF SAFETY INCLUDING BUT NOT LIMITED TO, EXCAVATION, TRENCHING, SHORING, TRAFFIC CONTROL, AND SECURITY. 6. IF DURING THE CONSTRUCTION PROCESS CONDITIONS ARE ENCOUNTERED BY THE CONTRACTOR, HIS SUBCONTRACTORS, OR OTHER AFFECTED PARTIES, WHICH COULD INDICATE A SITUATION THAT IS NOT IDENTIFIED IN THE PLANS OR SPECIFICATIONS, THE CONTRACTOR SHALL CONTACT THE ENGINEER IMMEDIATELY.

7. THE CONTRACTOR IS RESPONSIBLE FOR PROVIDING ALL LABOR AND MATERIALS NECESSARY FOR THE COMPLETION OF THE INTENDED IMPROVEMENTS SHOWN ON THESE DRAWINGS OR DESIGNATED TO BE PROVIDED, INSTALLED, CONSTRUCTED, REMOVED AND

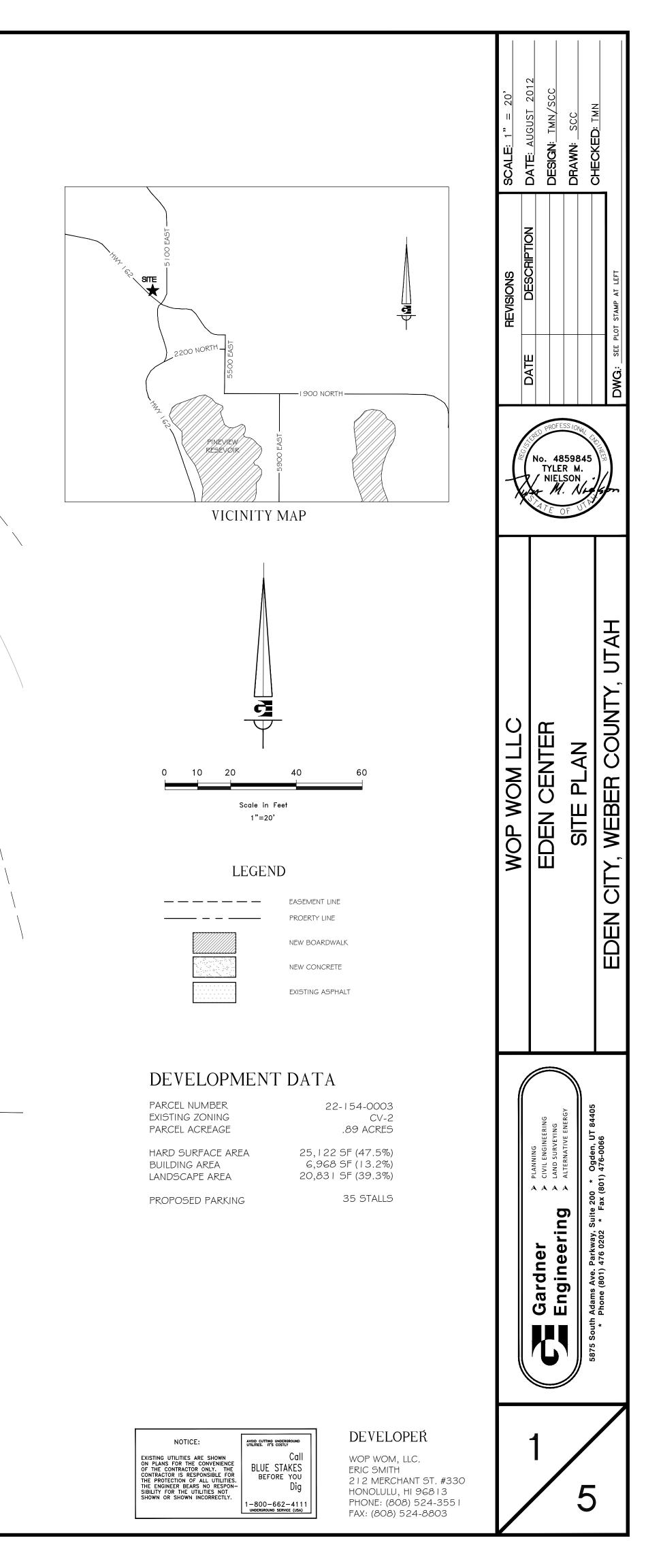
8. THE CONTRACTOR SHALL BE RESPONSIBLE FOR KEEPING ROADWAYS FREE AND CLEAR OF ALL CONSTRUCTION DEBRIS AND DIRT TRACKED FROM THE SITE.

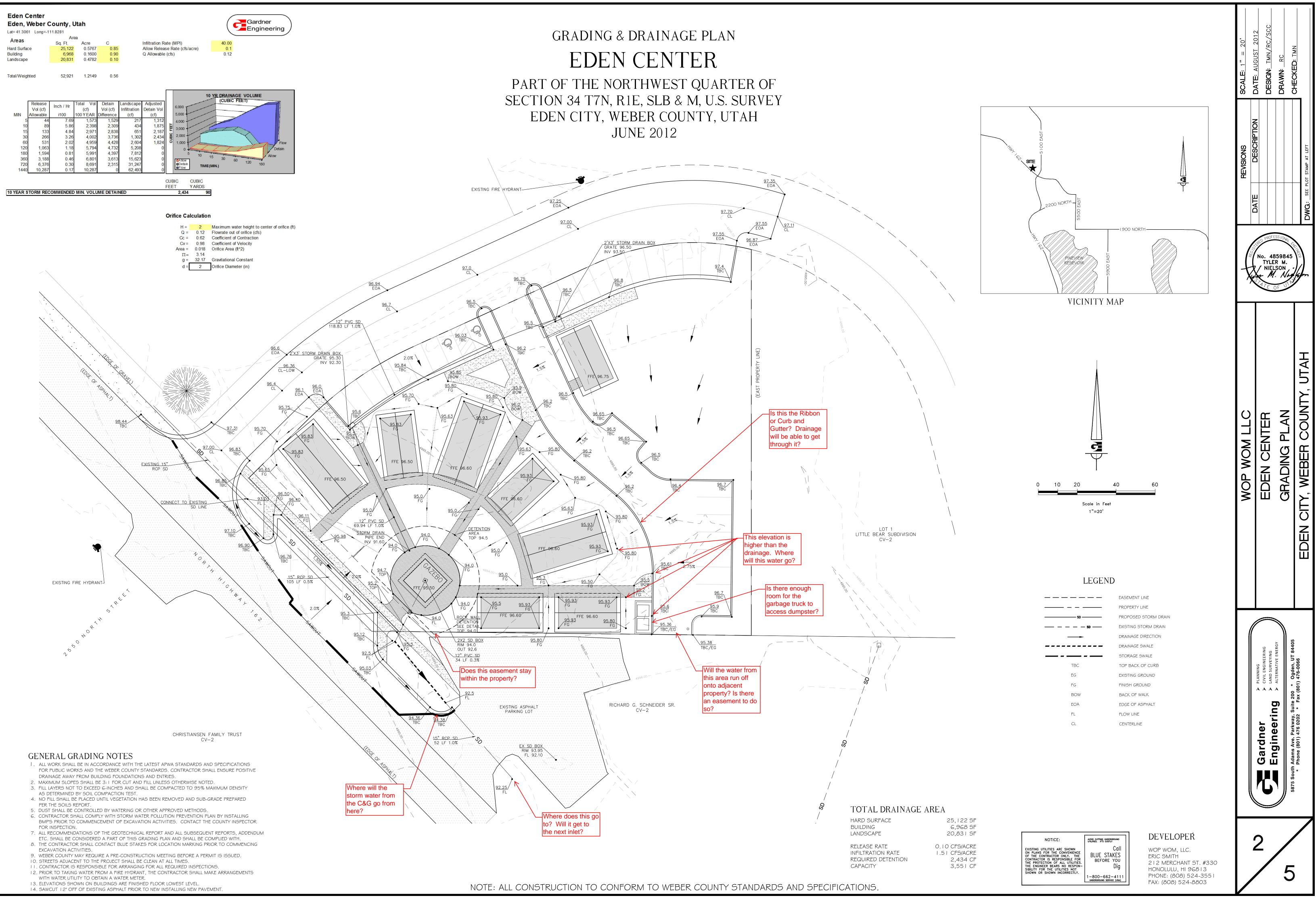
RECORD DRAWINGS KEPT AT THE CONSTRUCTION SITE, AND AVAILABLE TO THE WEBER COUNTY INSPECTOR AT ALL TIMES.

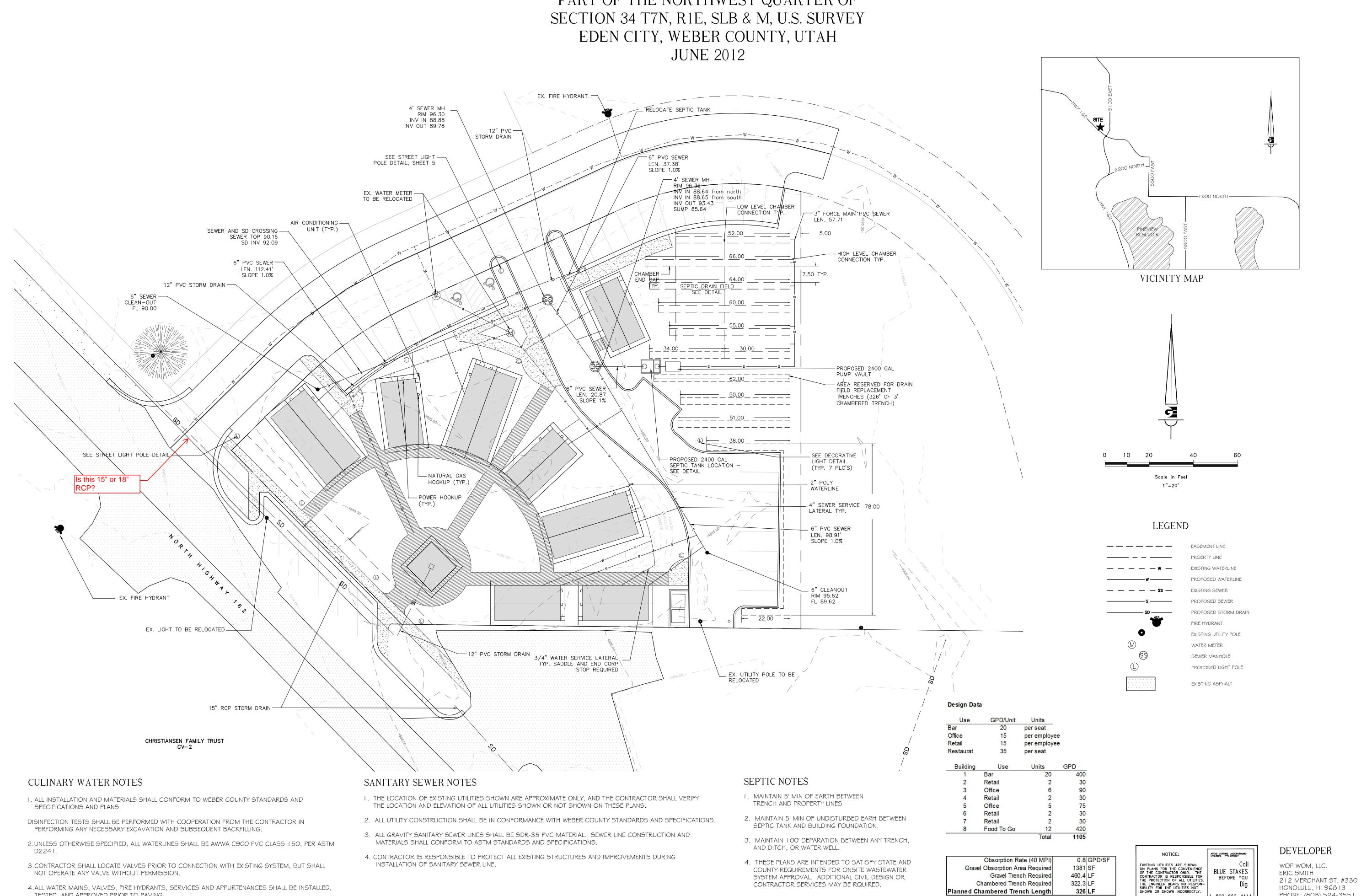
IO. THE CONTRACTOR SHALL SEQUENCE INSTALLATION OF UTILITIES IN SUCH A MANNER AS TO MINIMIZE POTENTIAL UTILITY CONFLICTS. IN GENERAL, STORM SEWER AND SANITARY SEWER SHOULD BE CONSTRUCTED PRIOR TO INSTALLATION OF WATER LINES AND DRY UTILITIES.

I I. IT SHALL BE THE RESPONSIBILITY OF THE CONTRACTOR TO COORDINATE ALL UTILITY RELOCATIONS CONSISTENT WITH THE CONTRACTORS SCHEDULE FOR THIS PROJECT, WHETHER SHOWN OR NOT SHOWN AS IT RELATES TO THE CONSTRUCTION ACTIVITIES CONTEMPLATED IN THESE PLANS.

NOTE: ALL CONSTRUCTION TO CONFORM TO WEBER COUNTY STANDARDS AND SPECIFICATIONS.





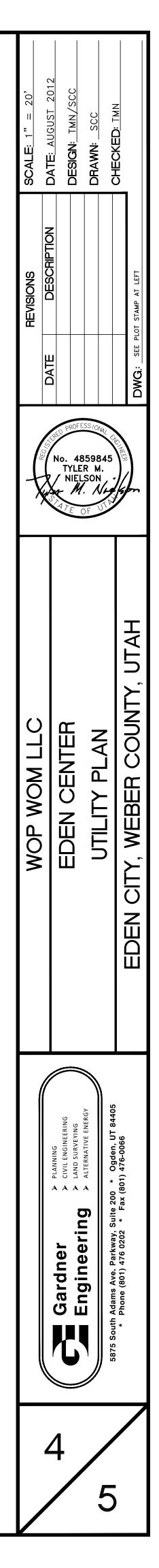


- 4.ALL WATER MAINS, VALVES, FIRE HYDRANTS, SERVICES AND APPURTENANCES SHALL BE INSTALLED, TESTED, AND APPROVED PRIOR TO PAVING.

# UTILITY PLAN EDEN CENTER PART OF THE NORTHWEST QUARTER OF

Planned Chambered Trench Length

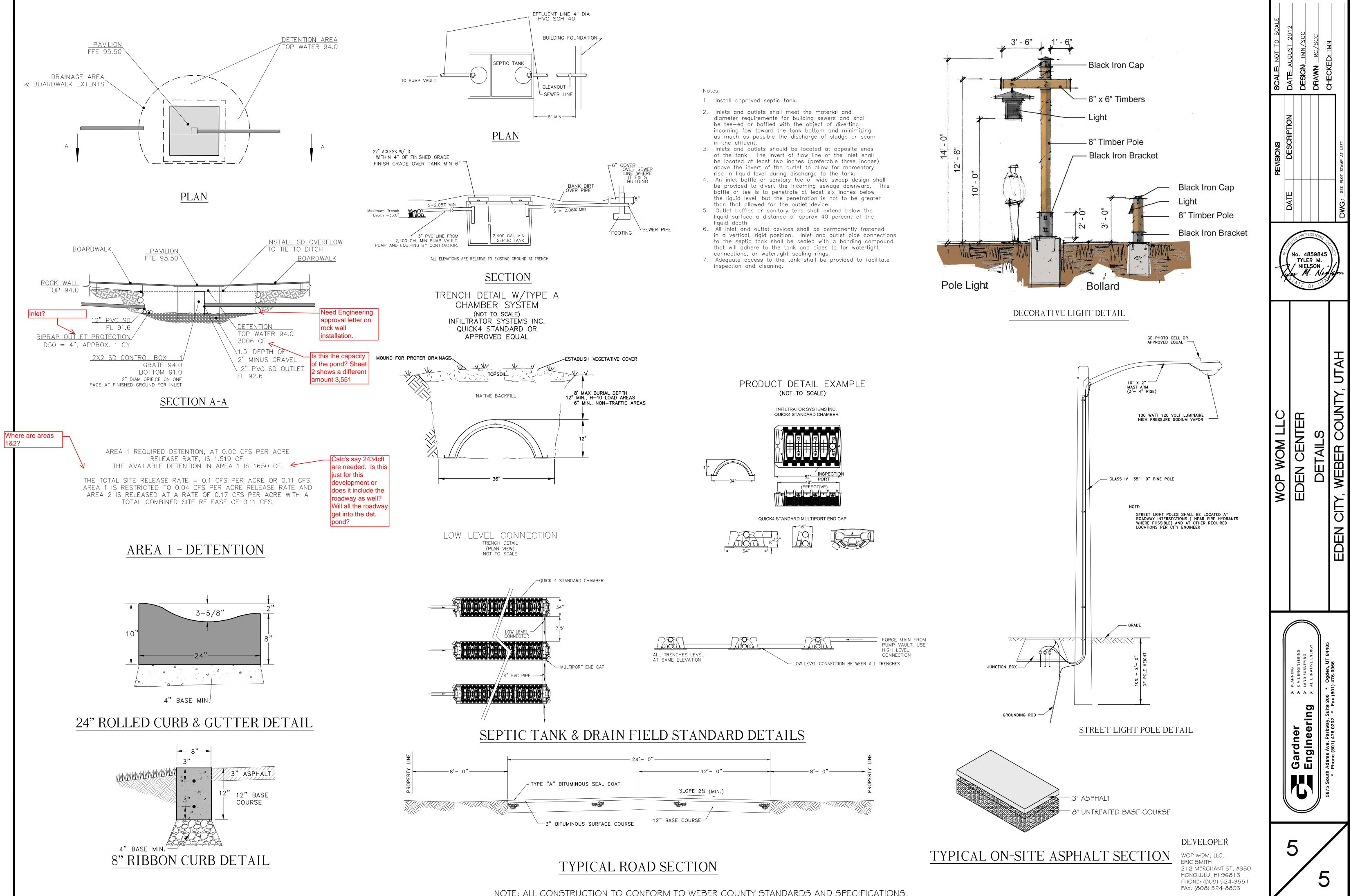
326 LF



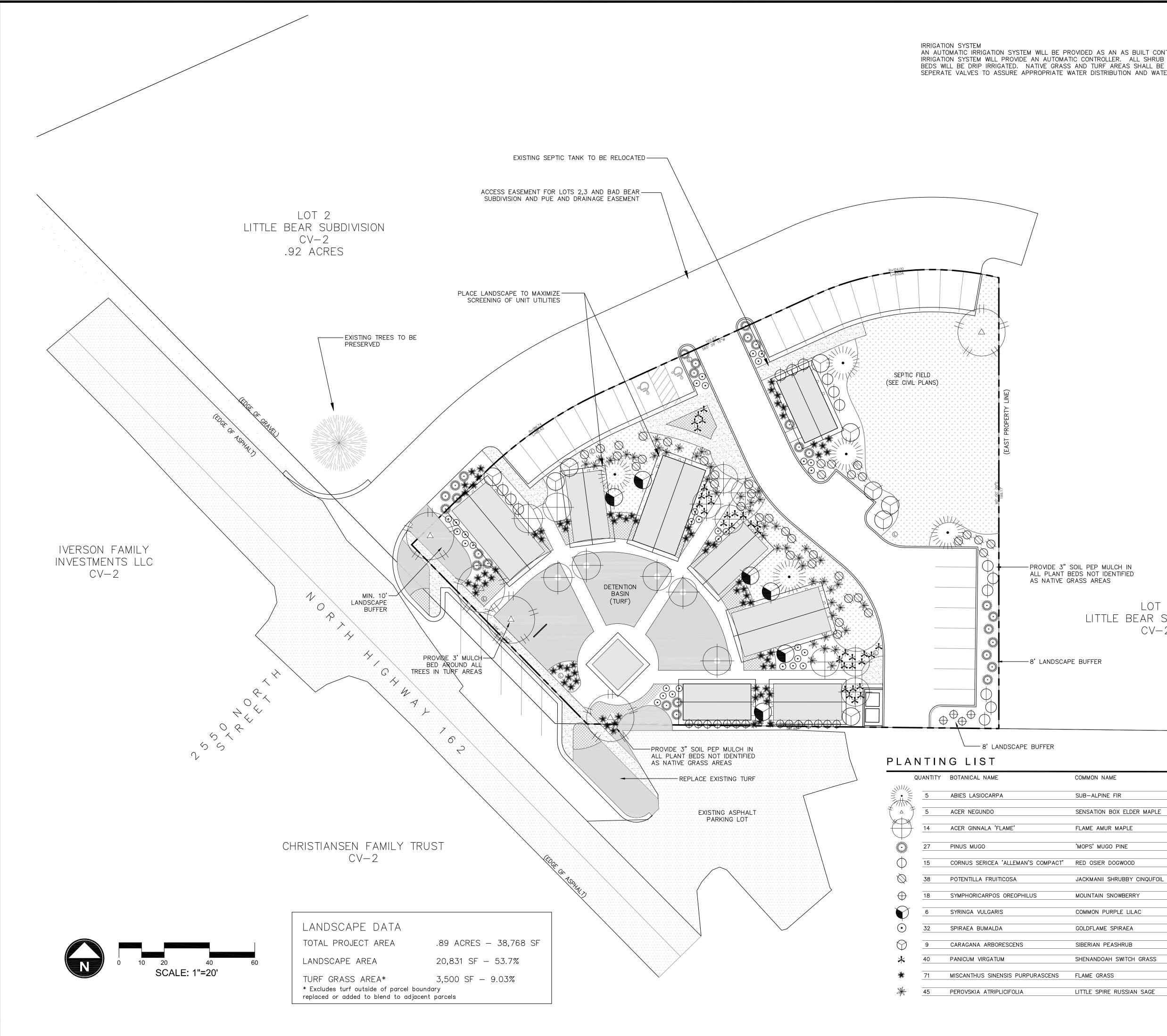
PHONE: (808) 524-3551

FAX: (808) 524-8803

-800-662-411 UNDERGROUND SERVICE (USA)



NOTE: ALL CONSTRUCTION TO CONFORM TO WEBER COUNTY STANDARDS AND SPECIFICATIONS.

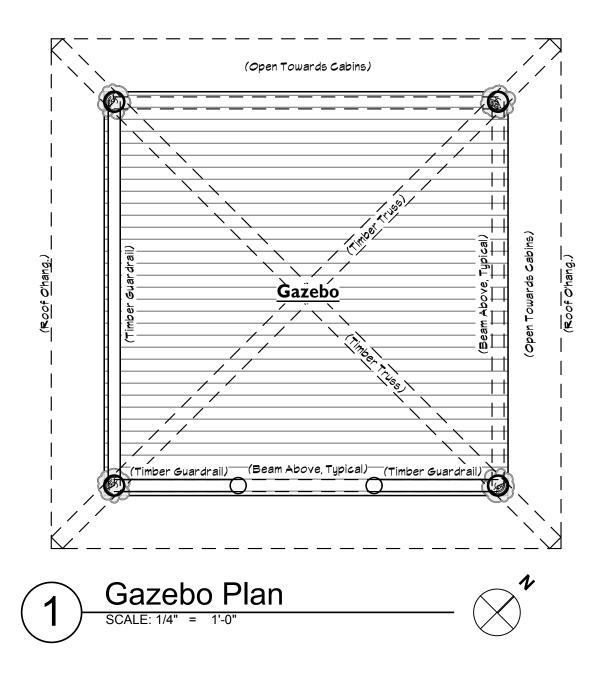


ONTRACT. THE JB AND PERENNIAL 3E WATERED ON ATER CONSERVATION		<b>SCALE</b> : $1^* = 20^{\circ}$	DATE: AUGUST 2012 DESIGN: EL	DRAWN: EL	CHECKED
LITTLE	LOT 1 BEAR SUBDIVISION CV-2 4.07 ACRES	REVISIONS	DESCRIPTION		
			DATE		DWG:
				Z	BER COUNTY, UTAH
		NOM LLC	I CENTER	ANDSCAPE PLAN	BER COUN
- 1		MOP	EDEN	LANDS	EDEN CITY, WEI
SUBDIVISION -2					EDEN
SIZE 6'-8' E 2.0" CAL.	PERENNIAL MIXTURE         100 – BLACK EYED SUSAN         100 – MOONSHINE YARROW         100 – BLANKETFLOWER		<ul> <li>PLANNING</li> <li>CIVIL ENGINEERING</li> <li>LAND SURVEYING</li> </ul>	ALTERNATIVE ENERGY	38/3 Sourn Adams Ave. Farkway, Suite zuu ° Одаеп, UI 84403 * Phone (801) 476 0202 * Fax (801) 476-0066
2.0" CAL. 5 GAL. 5 GAL.	Image: state of the state of		•	Engineering	ams Ave. Farkway, Sund one (801) 476 0202 * 1
5 GAL. 5 GAL. 5 GAL.	WESTERN WHEATGRASS (15%) SHEEP FESCUE (10%) BLUE FLAX (8%) WILD GERANIUM (7%) APPLY @ 35 LBS/AC				app muce c/sc ond *
5 GAL. 1 GAL. 1 GAL. 1 GAL.	BIOMEADOW SOD 4,470 SF BIOGRASS SOD FARMS 801.562.9090	F	3		7
				5	- )

- PROVIDE 3" SOIL PEP MULCH IN ALL PLANT BEDS NOT IDENTIFIED AS NATIVE GRASS AREAS

LOT LITTLE BEAR CV-2

COMMON NAME	SIZE
SUB-ALPINE FIR	6'-8'
SENSATION BOX ELDER MAPLE	2.0" CAL.
FLAME AMUR MAPLE	2.0" CAL.
'MOPS' MUGO PINE	5 GAL.
RED OSIER DOGWOOD	5 GAL.
JACKMANII SHRUBBY CINQUFOIL	5 GAL.
MOUNTAIN SNOWBERRY	5 GAL.
COMMON PURPLE LILAC	5 GAL.
GOLDFLAME SPIRAEA	5 GAL.
SIBERIAN PEASHRUB	5 GAL.
SHENANDOAH SWITCH GRASS	1 GAL.
FLAME GRASS	1 GAL.
LITTLE SPIRE RUSSIAN SAGE	1 GAL.







Trash Enclosure

