

Staff Report to the Ogden Valley Planning Commission

Weber County Planning Division

Synopsis

Application Information

Application Request: Consideration and action for the final plat approval of Summit Eden Phase 1C Amendment 4

Type of Decision: Administrative

Agenda Date: Tuesday, January 24, 2017
Applicant: SMHG Phase 1, LLC

File Number: UVS120816

Property Information

Approximate Address: 8553 East Copper Crest, Eden, Ut

Project Area: 1.357 acres

Zoning: Ogden Valley Destination and Recreation Resort Zone (DRR-1)

Existing Land Use: Ski Resort

Proposed Land Use: Resort Development

Parcel ID: 23-130-0015, 23-130-0016, 23-130-0017, 23-130-0018, 23-130-0019, 23-130-0020, 23-136-

0002, 23-136-0001, 23-130-0022, 23-130-0023, 23-130-0024, 23-130-0072, 23-130-0025,

23-130-0026, 23-130-0027, 23-130-0028, 23-130-0029

Township, Range, Section: T7N, R2E, Section 8

Adjacent Land Use

North: Ski Resort South: Ski Resort East: Ski Resort West: Ski Resort

Staff Information

Report Presenter: Ronda Kippen

rkippen@co.weber.ut.us

801-399-8768

Report Reviewer: RG

Applicable Ordinances

- Title 101, Chapter 1, General Provisions, Section 7, Definitions
- Title 104, Chapter 29 Ogden Valley Destination and Recreation Resort Zone (DRR-1)
- Title 104, Zones, Chapter 28, Ogden Valley Sensitive Lands Overlay Districts
- Title 106, Subdivisions, Chapter 1-8 as applicable
- Title 108, Natural Hazards Areas

Development History

- Summit Eden Phase 1C received preliminary subdivision approval in conjunction with the County Commission's approval of the Summit at Powder Mountain PRUD on April 9, 2013 with subsequent amendments on July 9, 2013
- Summit Eden Phase 1C final subdivision was heard and received a positive recommendation by the Ogden Valley Planning Commission on October 22, 2013 and received final approval by the Weber County Commission on January 21, 2014
- Summit Eden Phase 1C Amendment 1, amending lot lines between Lot 57A & Open Space Parcel G Administratively Approved on June 24, 2015
- Summit Eden Phase 1C Amendment 2, combining Lots 87-95 and Open Space Parcel M into Develop Parcel D2 Administratively Approved on July 10, 2015
- Summit Eden Phase 1C Amendment 3, combining Parcel E with a remnant parcel that was not included in the original development to create Development Parcel D8 Administratively Approved on July 12, 2016

Background and Summary

The Planning Division recommends final approval of the Summit Eden Phase 1C Amendment 4, consisting of 19 lots and four open space parcels (see Exhibit A for the proposed amendment). The original Summit Eden Phase 1C consisted of 64 lots and 8 open space parcels (see Exhibit B for the recorded Summit Eden Phase 1C Subdivision plat). The applicant would like to amend 15 lots and two open space parcels (Lots 51R-56, 57B-62R, 116, Parcel OS2 and Parcel N) to create an additional four lots and two more open space parcels along a private road identified as Copper Crest and to vacate a drainage and sewer easement that are no longer necessary.

The Uniform Land Use Code of Weber County (LUC) §101-1-7 identifies a subdivision amendments as a "Small Subdivision" and can be administratively approved by the Planning Director as long as the amendment consists of five or fewer lots; however, based on the amount of lots and the need to vacate two easements the proposed amendment is being forwarded for consideration and approval by the County Commission after receiving a recommendation from the Planning Commission per the approval process outlined in LUC §106-1-8. The proposed subdivision amendment and lot configuration is in conformance with the current zoning and the Zoning Development Agreement Master Plan (shown below) as well as the applicable subdivision requirements as required in the LUC.



Analysis

<u>General Plan:</u> The proposal conforms to the Ogden Valley General Plan by encouraging development within the existing resort-related commercial areas.

<u>Zoning:</u> The subject property is located in the Ogden Valley Destination and Recreation Resort Zone more particularly described as the DRR-1 zone. The purpose and intent of the DRR-1 zone is identified in the LUC §104-29-1 as:

"The purpose of this chapter is to provide flexible development standards to resorts that are dedicated to preserving open space and creating extraordinary recreational resort experiences while promoting the goals and objectives of the Ogden Valley general plan. It is intended to benefit the residents of the county and the resorts through its ability to preserve the valley's rural character, by utilizing a mechanism that allows landowners to voluntarily transfer development rights to areas that are more suitable for growth when compared to sensitive land areas such as wildlife habitats, hazardous hillsides or prime agricultural parcels. Resorts that lie within an approved destination and recreation resort zone shall, by and large, enhance and diversify quality public recreational opportunities, contribute to the surrounding community's well-being and overall, instill a sense of stewardship for the land."

As part of the subdivision process, the proposal has been reviewed against the current subdivision ordinance in LUC §106, the approved PRUD and the standards in the DRR-1 zone in LUC §104-29. The proposal has been reviewed against the adopted zoning and subdivision ordinances to ensure that the regulations and standards have been adhered to. It appears that the proposed subdivision is in conformance with county code. The following is a brief synopsis of the review criteria and conformance with the LUC.

Lot area, frontage/width and yard regulations:

The DRR-1 Zone does not have a minimum lot area or a minimum lot width requirement per LUC §104-29-2(h) for a single family residential, two, three four and multi-family, commercial and mixed use structures. The proposed amendment will create four additional lots with frontage along a private road identified as Copper Crest. The proposed 19 lots range in size from 1,490 square feet to 2,652 square feet. These lots will then be further developed as townhomes. The following development standards will be reviewed upon submittal for design review and land use approval for a two, three, or four family dwelling units:

Front yard setback: 0 feet

Side yard setback: 8 feet with a total of two required side yards of not less than 18 feet

Rear yard setback: 10 feetAverage building height: 35 feet

The following development standards will be reviewed upon submittal for design review and land use approval for a multifamily unit:

Front yard setback: 0 feetSide yard setback: 0 feet

Rear yard setback: 0 feet

 Average building height: 55 feet at elevations lower than 6,200 feet above sea level. 75 feet at elevations of at least 6,200 feet above sea level

Based on the proposed lot configuration, the proposed lots meet the minimum lot area and minimum lot width requirement per LUC §104-29-2(h).

<u>Natural Hazards Areas:</u> The proposed subdivision is located in a Zone "D" as determined by FEMA to be an area of undetermined flood hazards. Areas designated as Zone "D" are typically areas in which no analysis of flood hazards has been conducted.

Geotechnical and geologic hazard investigations have taken place by IGES for the proposed subdivision in accordance with the Natural Hazard Areas as outlined in LUC§108-22. The site specific investigation for the proposed Lots 134-142 are in the IGES report Project # 01628-010 dated July 15, 2016. This report states that "No geologic hazards were observed on or adjacent to the property during the recent field mapping exercise." Specific recommendations have been made for the development of the Copper Crest East site and it is recommended that IGES staff is onsite to verify compliance with the recommendations.

The site specific investigation for the proposed Lots 124-133 are in the IGES report Project # 06128-022 dated January 16, 2017. This report states "The Copper Crest West project area does not appear to heave major geological hazards that would adversely affect the development as currently proposed." Shallow groundwater conditions were observed on the property in both test pits, despite the excavations occurring in November; therefore, shallow groundwater hazards are considered to be high for the property. All other geologic hazards are considered to be low for the property. Specific recommendations have been made for the development of the Copper Crest West site and it is recommended that IGES staff is onsite to verify compliance with the recommendations.

A condition of approval that a "Natural Hazards Disclosure" document will be required to be recorded to provide adequate notice of any geotechnical and geological recommendations for future property owners.

<u>Culinary water and sanitary sewage disposal:</u> Culinary water and sewer service are provided by Powder Mountain Water and Sewer Improvement District.

<u>Review Agencies:</u> The Weber County Engineering Division and the Weber County Surveyor's Office have reviewed the proposal and the applicant has addressed the areas of concern. Final approval from these review agencies is forthcoming. The Weber Fire District has reviewed and approved the proposal.

<u>Additional design standards and requirements:</u> There may be additional site preparation in conjunction with an approved building permit. The proposed subdivision does not require the realignment of or the creation of a new street system. With the exception of the recommended conditions identified in this staff report, additional standards and requirements are unnecessary at this time.

<u>Tax clearance</u>: The 2016 property taxes have been paid in full. The 2017 property taxes will be due in full on November 1, 2017.

<u>Public Notice</u>: The required noticing for the final subdivision plat approval has been mailed to all property owners of record within 500 feet of the subject property regarding the proposed subdivision per noticing requirements outlined in LUC §106-1-6(b).

Staff Recommendation

Staff recommends final approval of the Summit Eden Phase 1C Amendment 4, consisting of 19 lots and four open space parcels. This recommendation for approval is subject to all applicable review agency requirements and is based on the following conditions:

- 1. Prior to recording the subdivision amendment, an ordinance must be approved and recorded to vacate the applicable easements.
- 2. A geologist and geotechnical engineer are onsite during development to ensure that their recommendations are adhered to.
- 3. A "Natural Hazards Disclosure" document will be required to be recorded to provide adequate notice of any geotechnical and geological recommendations for future property owners.

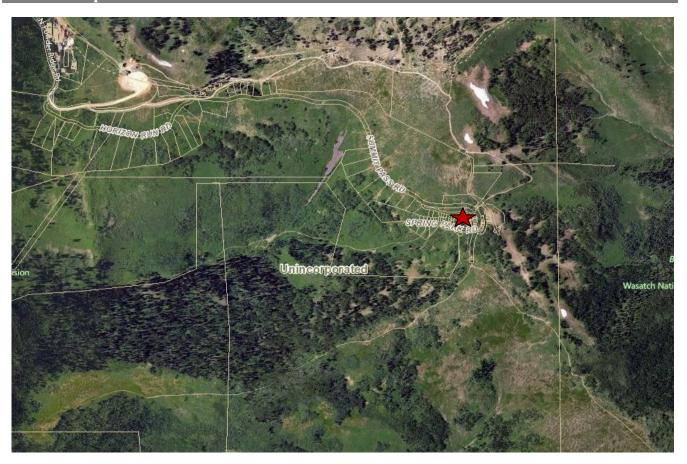
This recommendation is based on the following findings:

- 1. The proposed subdivision amendment conforms to the Ogden Valley General Plan.
- 2. With the recommended conditions, the proposed subdivision amendment complies with all previous approvals and the applicable County ordinances.
- 3. The proposed subdivision amendment will not be detrimental to the public health, safety, or welfare.
- 4. The proposed subdivision amendment will not deteriorate the environment of the general area so as to negatively impact surrounding properties and uses.

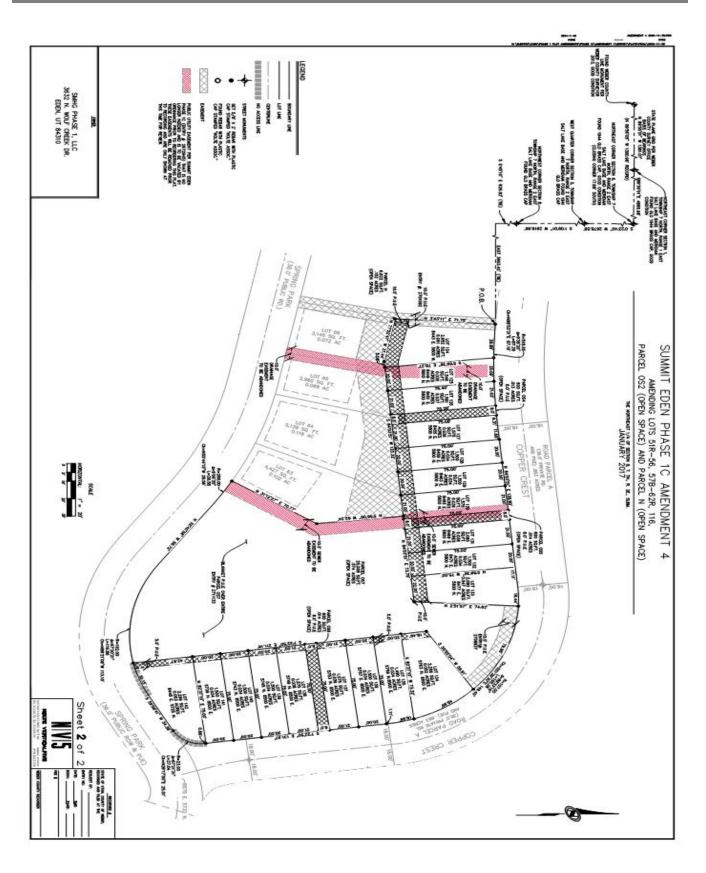
Exhibits

- A. Proposed Summit Eden Phase 1C Amendment 4
- B. Recorded Summit Eden Phase 1C Subdivision Plat

Location Map 1



CENTRE - MANY CORE - PARTIES COMMONDS	are the same of th	2001 00000			_
PLANESS COMMODOS		COUNTY SUPERIOR	Jennes		
MERCONNET PLANTA COMMENTAL APPEARS. MERCONNET COMMENTAL APPEARS AND APPEARS A	BEY CERTY SALE SECURITY (SALES) BEY CHARGE APP & EXCHARGE SALES APPROVED THE APPRO	SER CERT NO IN SERIES COMPLISATION OUT ON REVENT NO IN A REVENT NO	1 DATE CHARGE DE STATE CHARGE DE SER MONADEN I L'AUGUSTI DE SER MONADEN I L'AUGUSTI DE SER MONADE RETT DE SE MONADE RET	SMHO PHASE 1, LLC 3832 N. WOLF CREEK OR. EDEN, UT 84310	
				A TRANSPORT MARKEN MET MET ALL THANK DESIGN MARKEN MET PROMISE MARKEN MET PROMISE MARKEN MET PROMISE MET PROMISE CONTRACT MET PROMISE MET PROMIS	
			W CORN, AND CHOPY TO LOT 116 (HOW AMERICANIST AMERICAN	28), 2 ME MARTO, ALES MALTIES DE L'AMBRACHE TO LOS TRA LOW MIS, ME DON 28), 20 DONE 107, PARTOLL IN DONE MARTO DEL ANA DEVEN MARTOL. BENEMBRE L'ENCAME DE L'ANTINE DE L'ANTINE DE L'ANTINE DE L'ANTINE DE L'ANTINE DE PERCONNEC (1770 AND DEUT PERSONA), OF SEMAIT BERN MARTE, L'AMBRACHE I DE BECOMMEN D'A/DANS, DERIV (1770 BASS).	
NY COMMODING EPIPERS			CO. AND SO. OF POST COST. AND SO. OF POST. COST. AND	COCHONE: MARRATINE: SURVEY NAPRATINE: NAT SERVY MA PRIMED TO RECOMMENT LITE OR DR. 23. 44. 56. AM 57. NAT SERVY MA PRIMED TO RECOMMENT LITE OR 258. 25. 44. 56. AM 58. NAT SERVY MARRATINE DESIGNED OFFICE OFFI REPRESENTATION OF RECOMMENTATION OF THE SERVE OFFI DESIGNED	
CHRISTICS DELICIONATION IN COMPANY OF A SHOPE EXCERNISH TRACE OF LOSI. Main Prince Christian Chri	The fault is seaded to dut update designations, points, and particles aff rolls in the fault is caused to plant	1. THE MAN IS SHARE! TO MAL LIGHALY DEPOSITIONAL AND PROPERTY OF SHARE! TOOK IN HAS READ TO MALE OF SHARE READ TO MALE OF SHARE READ TO MALE OF SHARE READ TO MAKE THE MALE OF SHARE READ THE MALE OF SHARE SHARE MALE OF THE MALE OF SHARE READ THE MALE OF TH	THE COUNTRY HOST-OF-NAV LIKE OF THE COUNTRY HOST-OF-NAV LIKE OF THE HAD STORMED AND THE OF-NAV LIKE OF THE HAD STORMED AND THE OFFNAME AND THE HAD STORMED AND THE OFFNAME THE HAD STORMED AND	WART AND AREA TO A SEC. AND A SEC	
OBBRIDGE OFFICE ATION.		DI AT MATEC		ECHT DECORDANT TO THE SERVICE STATE OF SERVICES & WITTER SERVICES	
WONETY MAP N. 1.5. ROBERTO PROMISE AND PR	SUMMIT EDEN PHASE 1C AMENDMENT 4 AMENDING LOTS 51R-56, 57B-62R, 116, RCEL OS2 (OPEN SPACE) AND PARCEL N (OPEN SPACE) HE ROPHEST WAY SEEDING 1, 37, 57, 52, 534, 534, 534, 534, 534, 534, 534, 534	SUMMIT EDEN PHASE 1C AMENDMENT AMENDING LOTS 51R-56, 57B-62R, 116, PARCEL OS2 (OPEN SPACE) AND PARCEL N (OPEN SPACE) HE HATHGUT LOT SECTION A. T. No. No.	THE THE PARTY CARLES OF THE CHILD SHARE OF THE CHIL	SURVEYOR'S CERTIFICATE (Provide a many to seep or seep or the construction of the con	E/AMERICAN AMERICAN WHITE EXPRESSION CONTROL OF THE PROPERTY CONTROL OF THE PR
					•




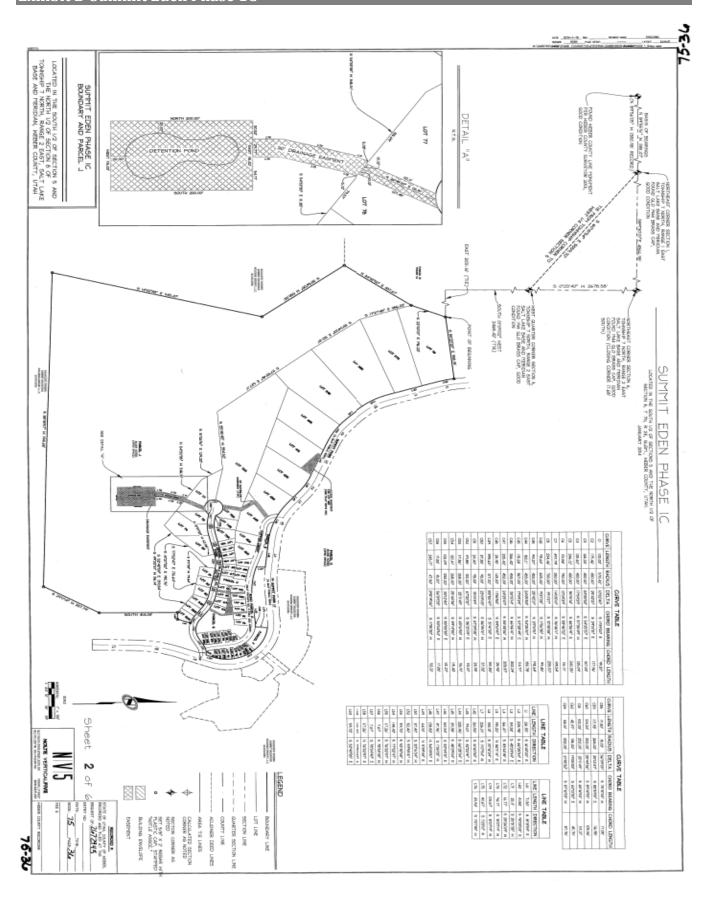
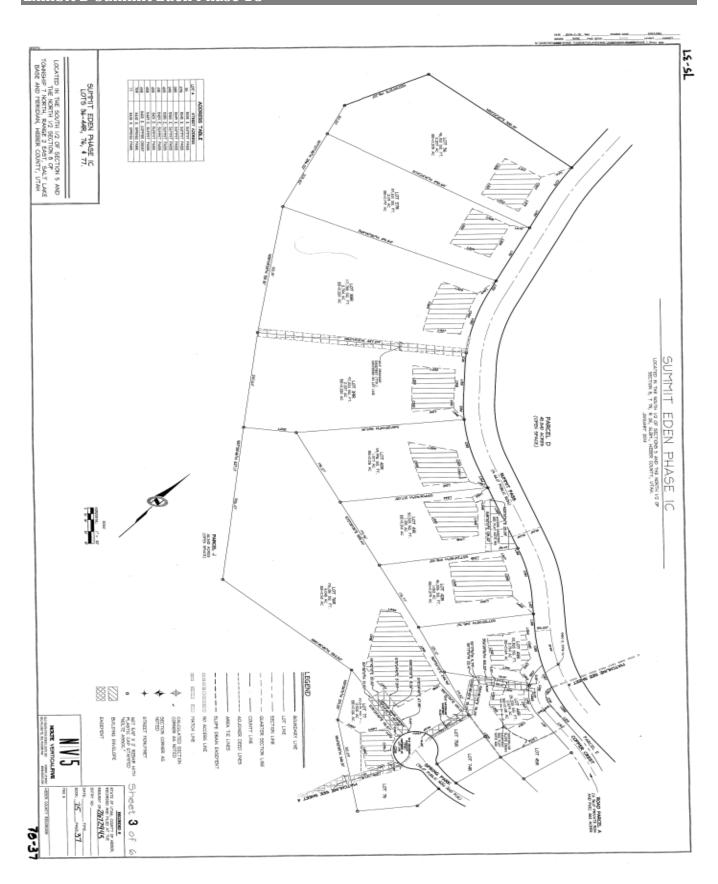


Exhibit B-Summit Eden Phase 1C





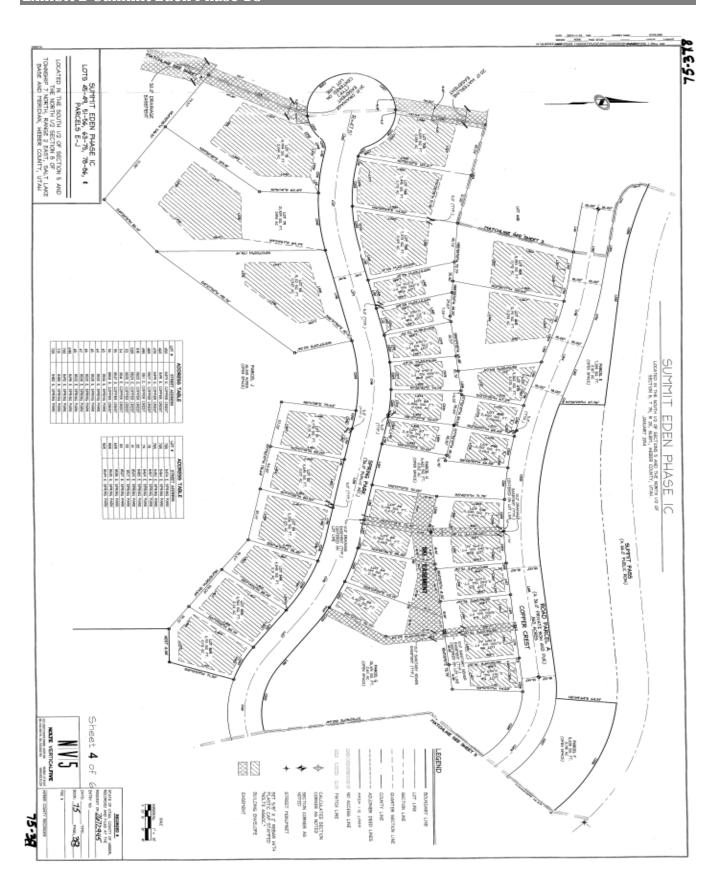
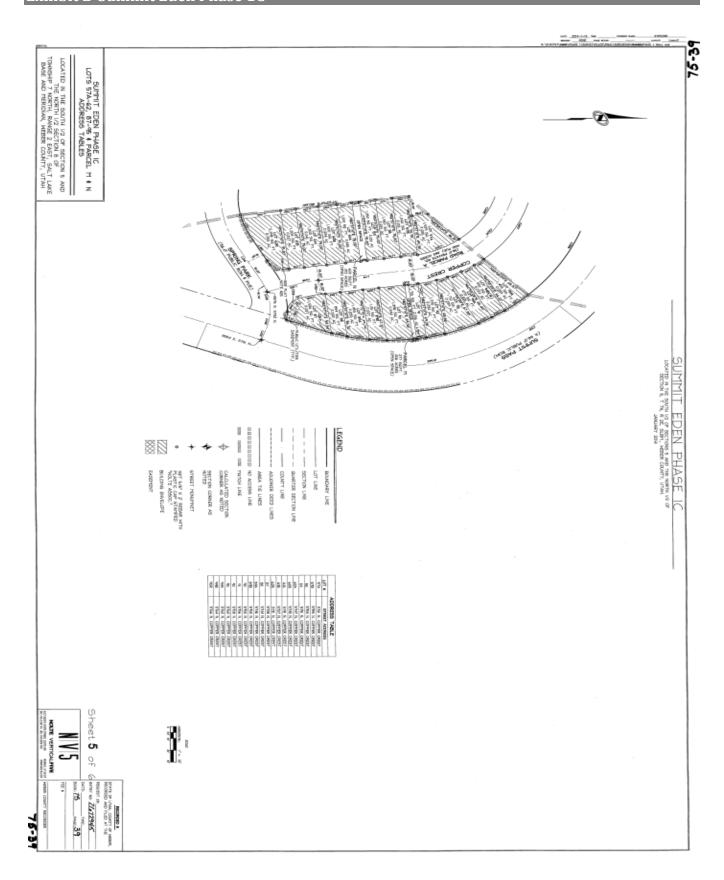


Exhibit B-Summit Eden Phase 1C



SUPPLIT ED LINE + CUP LOCATED IN THE SOUT LOCATED IN THE SOUT AND	5		THE CHIEF AND ADDRESS OF THE PROPERTY OF THE P	CHOICE SERVICES
SUMMIT EDEN PHASE IC LINE + CURVE TABLES LOCATED IN THE BOUTH 1/2 OF SECTION 5 AND THE FASTI I/2 SECTION 5 TO THE FASTI LAKE	2,000.0 200 600 1,000	1	1	
	OURY DESTINATION NATIONAL COMMENT OF THE PROPERTY OF THE PROPE	N. M. 1.00	LNE TABLE	
	CARY CARY TABLE CARY TABLE CARY	LNET TABLE LANGE TABLE L	NE AMONG & NATURE	ē
	Color Colo	CARP	LNE DAVIN PRESCRIPT UNIT	LOCATION IN THE BOUTH UP OF RECTIONS 6 AND THE NORTH UP LOCATION 6, T 74, R 2E, SLEY, MERIE COUNTY, UTAH. AND LOCATION 6, T 74, R 2E, SLEY, 2014
	1000 1000	1006 1006	LUNE TABLE LUN	I/O OF BESTIONS 6 AND THE NORTH I/O OF R 2E, SLEPY, MIRNE COUNTY, UTAH. LANUARY 2014
	1000000000000000000000000000000000000	MATH OURSE TABLE	The Charles of No. 1 The Charles of No. 2	
	100 100	CARD LINATI LINAT LINA	LNE FAGLE LNE FAGLE LNE	
£ \$		Currer Table Currer Currer Table Currer	LNE TABLE LNE	
Sheet 6 of 6 ments was the state of the stat			CTORN TOTAL TO	
ERROR COAPT MADERS				